'm	Table of Contents Page	ge	V. Ar	nalysis	
			A.	Area in Need of Rehabilitation	39
	amer Hill: Introduction to the Community		B.	Area in Need of Redevelopment	40
A. (Connecting Neighborhood Redevelopment to Community Development	ent 3	C.	Area- Wide Analysis	43
B. A	Community in Profile: Social and Economic Characteristics	4	D.	Block by Block Analysis	52
C. (Conclusions	7	Σ.	Dischary Discharyolo	0-
			VI. C	onclusion	78
II. Re	development Study: Introduction				
A.	Study Authorization	8	VII. N	leighborhood Disinvestment and Community Distress Indi	cators
B.	Boundary Description	8		Population, Age and Income	79
C.	Study Area Location/Local Setting	8		Property Vacancy and Occupancy	80
D.	Transportation Access	11		Substandard Housing, Crowding and Building Demolitions	81
E.	Tax Blocks and Lots	11	D.		81
			E.	Public Safety	82
III. St	udy Area Characteristics and Conditions			Correlations to redevelopment Criteria	83
A.	Zoning	19		·	
B.	Land Use and Vacancy	22		MAPS	
C.	Building Conditions	26		Study Area Location	9
D.	Occupancy	29		Study Area Blocks	18
E.	Environmental Conditions	31		Zoning	21
F.	Property Ownership	34		Land Use and Vacancy Building Conditions	23 28
				Occupancy	30
N/ O	uitavia fau Avaa in Naad of Dadavalammant asst Dababilitati	00		Brownfields	33
IV. C	riteria for Area in Need of Redevelopment and Rehabilitati	on 36		Ownership	35
				Areas in Need of Redevelopment and Rehabilitation	42
				Flood Plain	46

APPENDIX A: City Council Resolution	8
APPENDIX B: Property Profile	8
APPENDIX C: Study Team Resumes	22
APPENDIX D: Riverfront Recycling Environmental Violations	23

I. CRAMER HILL: INTRODUCTION TO THE COMMUNITY

A. Connecting Neighborhood Redevelopment to Community Development

Beginning with the *FutureCamden* master plan, transformation of the community, i.e. the people, is foremost in our efforts to transform the neighborhood, i.e. the place. We know, from the many studies of existing conditions, that the health and functioning of a localized community is intrinsically bound to the same for its neighborhood. It is our observation that strong and enriched societies rarely (if ever) flourish or sustain themselves amidst physical blight and disorder; nor do the mix of good land uses and attractive as well as well maintained properties survive, let alone thrive, where neglect, disorder, and abuse are the hallmarks of social and economic expression. Although it is neither the intent nor purpose of Camden's neighborhood and redevelopment plans to engage in social planning or engineering, it is nonetheless incumbent upon us as land use planners to better and fully understand the connections between neighborhood deterioration and community decline.

When they exist, neighborhood studies and plans, intimately developed with the affected communities, are invaluable to informing our examination of the neighborhood's and community's need for redevelopment and the production of any resulting redevelopment plan. Quite fortunately, the Cramer Hill community produced in 2003 the *Cramer Hill Tomorrow* neighborhood study and plan. In addition to articulating the community's needs and desires for neighborhood development, this report also provided a key "snapshot" of Cramer Hill's social and economic

conditions. We provide a similar picture of these conditions, to put a face on who are the victims of past decline and the beneficiaries of future improvements – the people of Cramer Hill



B. A Community in Profile: Social and Economic Characteristics

This section of the report provides the reader with a brief synopsis or snapshot of Cramer Hill's demographics. Source: 2000 U.S. Census.

WHO LIVES HERE?

2000 Population: 10,035

12.6% of all Camden residents live in Cramer Hill

Race: Hispanic 6,535 (65.1%)

Black 2,737 (27.3%)

White 2,180 (21.7%)

Asian 236 (2.3%)

Age: 18 < 3,803 (37.9%) 65+ 501 (5.0%)

Median Age: 25.2 years old

Interpretations: *Cramer Hill is a medium-low density neighborhood*. 13% of the city lives on 17% of its land. Although a largely Hispanic community, *Cramer Hill's* racial diversity is as balanced as Camden (Black – 53.3%; Hispanic – 38.8%; White – 16.8%; Asian – 3.1%). *Cramer Hill* has a <u>large young population</u>; there are proportionately more children (18 years and younger) in Cramer Hill (38%) than Camden as a whole (35%); there are proportionately less elderly (65 years and older) in Cramer Hill (5%) than Camden as a whole (8%)

FAMILY VALUES

Households: 2,913

Living alone: 15.7%

65+: 4.3%

Average Household size: 3.4 persons

Families: 2,305 (79.1%)

Married Couple: 35.9%

Female Householder: 34.4%

With children 18<: 51.2%

Average Family size: 3.8 persons

Interpretations: Cramer Hill is a strong family-oriented community. There are more families per households in Cramer Hill (79%) than for Camden as a whole (72%). There are proportionately more 2-parent family households in Cramer Hill (36%) than Camden (26%). (Single) Female Head of Households are proportionately less in Cramer Hill (34%) than in Camden (38%).

EDUCATION

School Enrollment: Elementary School: 54.6%

High School: 25.6%

College: 7.9%

Educational Attainment: Less than 9th Grade: 24%

9-12 (no diploma): 35.5%

HSD/GED: 21.7% A/B Degree: 4.4%

Graduate/Prof. Degree: 1.1%

Interpretations More Cramer Hill residents are being educated than Camden as a whole. Elementary and High School enrollment is slightly higher in Cramer Hill than for Camden (54.6% vs. 50.7%, and 25.6% vs. 23.2% respectively). College enrollment in Cramer Hill is less than that for Camden 7.9% vs. 11.5%. Cramer Hill has more residents who have received elementary and high school education than Camden (24% vs. 17.7%, 35.5% vs. 31.3% respectively). However, there are proportionately less Cramer Hill residents that have achieved high school and college diplomas, than Camden (21.7%, 4.4%, and 1.1% vs. 25.6%, 6.0%, and 1.9% respectively).

EARNING

Employment: 16+ Employed: 44%

16+ Unemployed: 8.8%

Private Sector: 82.7%

Government: 15.7%

Self-employed: 1.5%

Income: Mean-Median House Income: \$24,934

Mean-Median Family Income: \$25,858

Poverty Status: Families Below Poverty Level: 33.7%

Interpretations: Cramer Hill is a middle-income working-class community. Cramer Hill's employment and unemployment rates are both higher than those for Camden (41.6%, 7.8% respectively). Private, government and self-employed sector employment in Cramer Hill is comparable to that for Camden (81.0%, 16.0% and 2.8%). Cramer Hill's MHI is slightly higher than Camden's \$23,421. Cramer Hill's MFI is also higher than Camden's \$24,612. Nonetheless, there are proportionately slightly more Cramer Hill families in poverty than Camden (32.8%).

HOUSING

Housing Units: Total: 3,220

Vacant: 19.6%

Owner-Occupied: 46.8%

Substandard: 2.2%

Housing Values Median House Value: \$42,000

Median Contract Rent: \$414

Interpretations: Cramer Hill's has a healthy housing infrastructure. Cramer Hill's housing units represent 10.8% of Camden's total. CH vacancy rate is slightly higher than Camden's 18.8%. CH owner-occupancy rate is also slightly higher than Camden's 46.1%. The percentage of substandard housing (i.e. those lacking sufficient kitchen and bathroom plumbing facilities) found in Cramer Hill is almost half of Camden's 4.3%. CH's Median House Value is slightly more than Camden's \$40,700; but CH's Median Contract Rent is slightly less than Camden's \$440.

CRIME - 1/07-12/08

Source: Camden Police Department

CRIME TYPE	INCIDENCE	LOCATIONS: Concentration
Murder, Homicide	5	Pierce, River, Hayes
Assault with firearm, knife, other weapon, hands, fists, feet	103	State, River, Bergen, Wayne, 27th
Sexual Assault	2	27th, River
Robbery, street, business, residential	118	River, Wayne, 27th
Total	228	

Person-related crimes mostly occur on 4 east-west streets: Pierce, River, Hayes and Wayne. Violent crimes against people, as well as violent crimes against property mostly occur on (5) east-west streets: Harrison, River, Wayne, Pierce and Hayes.

CRIME TYPE	INCIDENCE	LOCATIONS: Concentration
Burglary, residential, non- residential, building, motor vehicle, misc.	454	River, Wayne, Hayes, Harrison, Cleveland, 19th, 27th, 32nd, Bergen, 33rd, 36th
Motor Vehicle Theft	239	River, Harrison, 20th, 27th, 30th, 32nd, 35th, Wayne,
Arson, residence (occupied, vacant), motor vehicle	48	Hayes, Cleveland, Harrison, Farragut, State, 22nd, 29th, 32nd, 34th Bergen
Vandalism, residence, business, public building land, motor vehicle	62	Harrison, River, Hayes, 19th, 25th, 27th, 29th, 33rd
Drug sale, manufacture possession: Cocaine, Heroin, Marijuana	106	River, Wayne, Hayes, 19th, 27th, 32nd, 34th, Ablett Village
Total	909	

Crimes against property are more than three times more frequent than those against people (228). Property crimes occur mostly on 12 north-south streets: 19th, 22nd, 27th, Bergen, etc.

C. Conclusions

Although nine years have elapsed since this snapshot of Cramer Hill's social and economic characteristics was produced, no dramatic change in these conditions have been manifested. By all appearances, Cramer Hill today is (still) a socially and economically stable medium-to-low density neighborhood with a large youth population. Cramer Hill is a strong family-oriented community with more families, particularly 2-parent families per households in Cramer Hill than for Camden as a whole. More Cramer Hill residents are being educated than Camden as a whole; however, there are proportionately less Cramer Hill residents that have achieved high school and college diplomas, than Camden. Cramer Hill is mostly a middleincome working-class community, with proportionately slightly more families in poverty than Camden. Cramer Hill's has a healthy housing infrastructure, with a vacancy rate slightly higher than Camden's and an owner-occupancy rate that also appears to be slightly higher than the city's. Although no community is crime-free, Cramer Hill is not a dangerous one, with a crime rate that is low (11% overall for all types of crime). With 228 person-related crimes, the crime rate in this community is 2.3% or about 2 crimes per 100 people living in this community; while crimes against property (909) are more than three times as frequent as those against people. Against this background of a young, educated, middle-income working class community, is the question "To what extent have the neighborhood's physical characteristics and conditions presented support or challenges to Cramer Hill's future as a thriving and successful community?" The balance of this report, which examines the need for the neighborhood's rehabilitation and redevelopment, addresses this vital question.





II. REDEVELOPMENT STUDY: INTRODUCTION

A. Study Authorization

On September 11, 2007, the Municipal Council of the City of Camden passed Resolution MC-07:389, re-authorizing the City of Camden Planning Board to conduct an investigation to determine whether the Cramer Hill Study Area meets the statutory criteria necessary to be declared an "Area in Need of Redevelopment" as outlined in NJSA 40A:12A-5 and NJSA 40A:12A-6. If the area is found to be in need of redevelopment, a redevelopment plan will be proposed.

Dresdner Robin, a Camden-based consulting firm, with assistance from The Camden Division of Planning, has prepared this Study to determine the need for redevelopment of the Cramer Hill neighborhood. Dresdner Robin prepared this study by conducting a field investigation of land uses and property conditions within the Cramer Hill Study Area, and preparing maps and property tables for this study. Property ownership information, tax maps and zoning information were obtained from the City of Camden.

B. Boundary Description

The Cramer Hill Study Area (herein referred to as the "Study Area") consists of 163 tax blocks and approximately 935 acres (1.46 square miles) in the northeastern section of the City of Camden in Camden County, New Jersey. The boundaries of the Study Area are the Delaware River (also known as the "Back Channel" in this

area) to the west, North 36th Street (County Route 611) to the northeast, the Conrail and New Jersey Transit rail right-of-ways to the southeast and Cooper River to the southwest. The boundaries of the Cramer Hill Study Area (and Cramer Hill neighborhood) contain two U.S. census tracts: 6009 and 6010.

C. Study Area Location/Local Setting

The Study Area is located in the northeastern section of the City of Camden. The Back Channel of the Delaware River bounds the study area to the west and the Cooper River to the southwest. The Study Area is located approximately one and a half miles northeast of Downtown Camden. Redevelopment plans have been completed and adopted for a number of additional Camden neighborhoods, including Lanning Square, Cooper Plaza, Gateway, Liberty Park, Downtown and Rosedale.

The City of Camden is a city of nine square miles with 79,904 residents, approximately a third of who live below the poverty line. According to the City of Camden website, the history of Camden began in colonial times, when Europeans settlers began to settle the land along the Delaware River. By the early 19th century, several villages and small towns developed within the modern city limits of Camden. Expansion of these small settlements continued through the early 19th century and in 1844, Camden County was established. In 1848 the City of Camden became the county seat. (City of Camden)



The Cramer Hill Community Development Corporation notes that Cramer Hill was named after Alfred Cramer, who purchased farmland in this area in the late 19th century and resold it as subdivided lots. Cramer Hill was home to one of Camden's first African American communities and also witnessed an influx of German immigrants. Settlers in this area traditionally worked in local factories or on the waterfront. (Cramer Hill Community Development Corporation [CHCDC])

Camden's population burgeoned in the late 19th and early 20th century, coinciding with the rise of industry in the area. Between the years 1870 and 1920 the population grew from 20,000 to 116,000, according to the City of Camden 2002 Master Plan. Neighborhoods began to grow and establish their own identities. Population growth continued at a slower level until 1950, when the City of Camden reached its peak population of 125,000 residents. (City of Camden Master Plan, 2002)

In the 1950s and 1960s, manufacturing and industry began to decline in Camden and throughout American industrial cities. Meanwhile, the nearby suburbs of Southern New Jersey and their highway infrastructure grew, attracting residents as well as commercial and industrial development. Ultimately, Camden began losing residents and jobs to these outer-ring suburbs.

From the 1970s to 2000, the City of Camden suffered ongoing population loss as well as physical decline. According to the City of Camden Master Plan, during this time, owner occupancy of homes decreased from 59% to only 46%, evidencing residents' decreasing ability to own property. While vacant lands represented only

6% of City parcels in 1970, by 2000, there was a 20% vacancy rate in the City. Service jobs began to replace those lost in manufacturing, but the replacement level was not adequate. As such, the City lost 17% of its prime wage-earning population (those between the ages of 45 and 64) between 1970 and 2000. (City of Camden Master Plan, 2002)

Unlike the City of Camden, which has experienced continual population loss in recent decades, Cramer Hill has enjoyed a particularly stable population. The Cramer Hill Community Development Corporation (CHCDC) notes that Cramer Hill contained 10,107 residents in the 1990 U.S. Census and 10,035 in 2000. Likewise, Cramer Hill did not suffer from much of the physical destruction and neighborhood disintegration associated with the race riots of the 1960s that primarily targeted Downtown Camden.

Today, Cramer Hill is home to a number of low-income and middle-income families, of which 65% are Latino, 24% are African American and 8% are White. While the neighborhood has not witnessed the same extremes of decline apparent in other parts of the City, Cramer Hill nonetheless exhibits relatively high vacancy rates and deteriorated housing stock and other signs of physical decay, as evidenced within this report. (Cramer Hill Community Development Corporation)

D. Transportation Access

The Study Area can easily be accessed by automobile. The main thoroughfare, River Road / River Avenue (County Route 543) runs northeast-southwest through the Study Area and provides access to Downtown Camden to the southwest as well as State Routes 73 and 90 to the northeast. From Downtown Camden, one can easily access Philadelphia via the Benjamin Franklin Bridge and the New Jersey Turnpike via State Route 38. North 27th Avenue (County Route 609) is a major corridor that runs northwest-southeast through the Study Area, also providing access to State Routes 38 and 70, and ultimately the New Jersey Turnpike.

Cramer Hill contains stops for local bus routes as well as a commuter rail line. The RiverLine, operated by NJ Transit, stops at the 36th Street Station, located at River Road and North 36th Street, at the eastern border of the Study Area. The RiverLine is a new commuter rail that provides access to Downtown Camden and Walter Rand Transportation Center to the south as well as Trenton and a number of additional towns along the Back Channel of the Delaware River.

The NJ Transit 460 bus route travels down River Road, providing access to Downtown Camden and the Walter Rand Transportation Center. Route 419 stops at the 36th Street RiverLine Station, providing access to the RiverLine and Downtown Camden as well as Pennsauken and other New Jersey towns to the northeast. Route 452 also stops at the 36th Street Station, providing access to the RiverLine as well as the Tweeter Center, Adventure Aquarium and other locations in Downtown Camden.

The Walter Rand Transportation Center in Downtown Camden hosts the RiverLine commuter rail, PATCO regional rail and a local bus hub. The RiverLine provides a northbound route to Trenton, and access to the Northeast Corridor. PATCO service provides eastbound access to Philadelphia and westbound to Lindenwold, with a connection to Atlantic City via NJ Transit in Lindenwold.

The condition of the road network is also a problem for the neighborhood. Potholes can be found on many streets in the area and several streets are in total disrepair.

E. Tax Blocks and Lots in the Study Area

There are 163 tax blocks and 3,770 lots in the Study Area. Block/Lot numbers have been provided by the Tax Assessor's Office and **Dresdner Robin** takes no responsibility for their inclusiveness or accuracy. A comprehensive listing of all tax lots organized by block can be found below.

BLOCK	Lot
807	1, 2.01, 2.02, 6, 6.01, 12, 12.01, 21, 63
808	1, 2, 7, 13
809	7, 8, 9, 10, 11, 12, 13, 14, 15, 16, 17
809.01	18
810	4, 5, 6, 18, 18.01
811	8
812	3
813	1

814	2	828	41, 42, 43, 44, 45, 46, 47, 48, 49, 50, 51, 52, 53, 54, 55, 56, 57, 58,
815	3, 7, 9, 14, 16		59, 60, 61, 62, 63, 64, 65, 67, 68, 69, 70, 71, 72, 73, 75, 82, 83, 84,
816	2		85, 86, 87, 88, 89, 91, 92, 93, 94, 95, 96
817	1, 1.01, 52, 60	829	1, 2, 3, 4, 5, 6, 7, 8, 9, 10, 11, 12, 13, 14, 15, 16, 19, 20, 21, 22, 23,
818	14, 16, 17, 30, 31, 48, 49, 51, 53, 57, 59		24, 25, 26, 27, 28, 29, 30, 31, 32, 33, 34, 35, 36, 37, 38, 39, 82
819	4, 5, 6, 7, 8, 9, 12, 18, 20, 21, 22, 23, 24, 25, 26, 27, 28, 29, 33, 35,	830	40, 41, 42, 43, 44, 45, 46, 47, 48, 49, 50, 51, 52, 53, 54, 55, 56, 57,
	36, 37, 38, 39, 40, 41, 42, 43, 44, 45, 46, 47		58, 59, 60, 61, 62, 63, 64, 65, 66, 67, 68, 69, 70, 71, 72, 73, 74, 75,
820	2, 3, 4, 5, 21		76, 77, 78, 79
821	1, 2, 3, 4, 5, 6, 7, 8, 9, 10, 11, 13, 14, 15, 16, 17, 18, 19, 21, 22, 23,	831	1, 2, 3, 4, 5, 7, 8, 9, 11, 12, 13, 16, 18, 19, 21, 22, 53, 54, 58
	24, 25, 26, 27, 29, 31, 33, 75, 76, 82, 97	832	36, 37, 38, 39, 40, 41, 42, 43, 44, 45, 46, 47, 48, 49, 50, 52, 53, 54,
822	35, 39, 40, 41, 42, 43, 44, 45, 46, 47, 48, 59, 60, 61, 62, 63, 64, 65,		55, 57, 58, 59, 60, 61, 65, 66, 67, 68, 69, 71, 72
	66, 67, 68, 79, 80, 85, 86, 87, 88, 89, 90, 91, 92, 98, 99	833	1, 2, 3, 4, 6, 10, 11, 12, 13, 14, 17, 18, 19, 20, 21, 22, 23, 24, 25, 26,
823	1, 2, 3, 4, 5, 6, 7, 8, 9, 10, 11, 12, 13, 14, 21, 22, 23, 24, 25, 26, 27,		27, 28, 29, 30, 31, 74, 89,
	28, 29, 30, 31, 32, 33, 34, 78, 79, 81, 82, 98, 99, 100, 101, 102, 103,	834	32, 35, 39, 41, 45, 46, 47, 48, 49, 50, 51, 60, 61, 62, 63, 64, 65, 66,
	104, 105		67, 68, 75, 76, 77, 78, 79, 80, 81, 82, 83
824	6, 12, 13, 14, 16, 17, 18, 19, 24, 25, 26, 27, 28, 29, 30, 31, 32	835	1, 4, 5, 6, 7, 8, 9, 10, 11, 12, 13, 14, 15, 17, 18, 19, 20, 21, 22, 23, 24,
825	1, 2, 3, 4, 5, 6, 7, 8, 9, 10, 11, 12, 13, 14, 15, 16, 17, 18, 19, 20, 21,		25, 26, 27, 59
	23, 26, 27, 29, 31, 32, 33, 34, 35, 36, 37, 38, 39, 40, 84, 85, 86, 87,	836	23, 24, 25, 26, 27, 28, 29, 30, 31, 32, 33, 34, 35, 36, 37, 38, 39, 40,
	88		41, 42, 43, 44, 45, 46, 47, 48, 49, 50, 51, 52, 57
826	41, 42, 43, 44, 45, 46, 48, 51, 53, 54, 55, 56, 57, 58, 59, 60, 66, 67,	837	1, 2, 3, 4, 5, 6, 7, 8, 10, 14, 16, 17, 19, 20, 21, 22, 23, 24, 25, 27, 55,
	68, 69, 70, 71, 72, 73, 75, 76, 78, 80, 81,82, 83		57, 58, 60
827	1, 3, 4, 5, 6, 7, 8, 9, 10, 11, 12, 13, 14, 15, 16, 17, 18, 19, 20, 21, 23,	838	29, 30, 31, 32, 33, 34, 35, 36, 37, 38, 39, 40, 41, 42, 43, 44, 45, 46,
	25, 27, 28, 29, 30, 31, 32, 33, 34, 35, 74, 75, 76, 77, 78, 79, 80, 81,		47, 48, 49, 50, 51, 52, 54
	82, 83		

839	1, 2, 3, 5, 6, 8, 9, 10, 11, 12, 13, 14, 18, 19, 20, 21, 22, 23, 25, 27, 28,	852	2, 3, 5, 7, 8, 9, 10, 11, 13, 14, 15, 16, 17, 19, 20, 21, 22, 23, 24, 25,
	29, 30		26, 27, 28, 29, 59.01, 60, 62, 63, 65, 66, 80
840	28, 29, 30, 31, 32, 34, 36, 37, 38, 39, 40, 41, 42, 43, 44, 45, 46, 47,	853	2, 7, 28, 29, 30, 31, 32, 33, 34, 35, 36, 37, 38, 39, 40, 41, 42, 43, 44,
	48, 49, 50, 51, 52, 53, 54, 55, 56, 57, 58		45, 46, 47, 48, 49, 50, 51, 52, 53, 54, 55, 56, 57, 58, 59, 60, 61, 62,
841	1, 3, 4, 5, 6, 7, 8, 9, 10, 11, 12, 13, 14, 15, 16, 17, 18, 19, 20, 21, 22,		63, 64, 65, 66
	46, 47, 48, 49, 50, 51, 52, 57, 58	854	2, 9, 10, 11, 12, 13, 14, 15, 16, 26, 39, 49, 51, 52, 74, 75, 77, 78, 79
842	23, 26, 27, 28, 29, 30, 32, 33, 34, 35, 36, 37, 38, 39, 40, 41, 42, 44,	855	1, 3, 4, 6, 7, 8, 17, 18, 20, 21, 22, 64, 65, 66, 67, 68, 69, 70, 71, 72,
	45, 53, 55, 56		73, 80, 81, 82, 83, 84, 85, 86, 87, 88, 89, 90, 91, 92, 93, 94, 95, 96,
843	15, 16, 17, 26		97, 98, 99, 100
844	13	856	5, 8, 9, 11, 12, 13, 20, 21, 22, 23, 24, 25, 26, 27, 28, 29, 30, 36, 38,
845	1, 2, 3, 4, 8, 9, 11, 12, 14, 15, 19, 20, 21, 23, 24, 25, 26, 27, 65		39, 40, 41, 42, 43, 44, 45, 46, 48, 51, 52, 53, 54, 60, 61, 62, 63, 75
846	1, 2, 3, 4, 5, 6, 7, 8, 9, 11, 12, 13, 14, 15, 16, 18, 19, 20, 21, 22, 23,	857	31, 32, 33, 34, 36, 41, 42, 43, 44, 45, 46, 47, 48, 49, 50, 51, 53, 54,
	25, 26, 27, 28, 72, 73, 74, 75, 77, 79		55, 56, 64, 69, 70, 71, 72, 73, 74, 75, 76, 77, 78, 79
847	2, 7, 8, 17	858	1, 2, 3, 4, 5, 7, 8, 9, 10, 17, 20, 21, 22, 23, 24, 25, 26, 27, 28, 30, 31,
848	1, 3, 4, 5, 6, 8, 9, 10, 11, 12, 13, 14, 15, 16, 17, 18, 19, 20, 21, 22, 23,		32, 62, 63, 64, 65, 72
	24, 25, 26, 27	859	33, 34, 35, 36, 37, 38, 39, 41, 43, 44, 45, 46, 47, 48, 49, 50, 52, 53,
849	30, 31, 32, 33, 34, 35, 36, 37, 38, 39, 40, 41, 42, 43, 44, 45, 46, 47,		54, 55, 56, 57, 58, 59, 60, 61, 70
	48, 49, 50, 51, 52, 53, 54, 56, 57, 59, 60, 61, 62, 64, 65, 66, 67, 68,	860	1, 2, 3, 4, 5, 6, 7, 9, 10, 11, 12, 13, 16, 17, 18, 20, 23, 24, 25, 31, 44
	69, 70, 71, 76	861	32, 33, 34, 35, 36, 37, 38, 39, 40, 41, 42, 43, 45
850	1, 3, 4, 5, 6, 8, 9, 10, 11, 12, 13, 14, 15, 16, 17, 18, 19, 20, 21, 22, 23,	862	1, 2, 2, 2, 2, 3, 4, 10, 15, 16, 17, 18, 19, 31, 32, 33, 34, 35, 37, 47,
	24, 25, 26, 49, 50, 51, 52, 53, 57, 60		49, 50, 64, 67, 68, 69, 70, 71, 72, 73, 74, 75
851	27, 28, 29, 31.01, 31.02, 31.03, 35, 36, 37, 38, 39, 40, 41, 42, 43, 44,	863	2, 5, 6, 7, 8, 11, 12, 13, 16, 17, 18, 19, 20, 21, 22, 24, 25, 26, 27, 29,
	45, 46, 47, 48, 54, 55, 56, 58, 59, 61, 62		30, 31, 63, 64, 66, 67, 68, 69, 70, 71

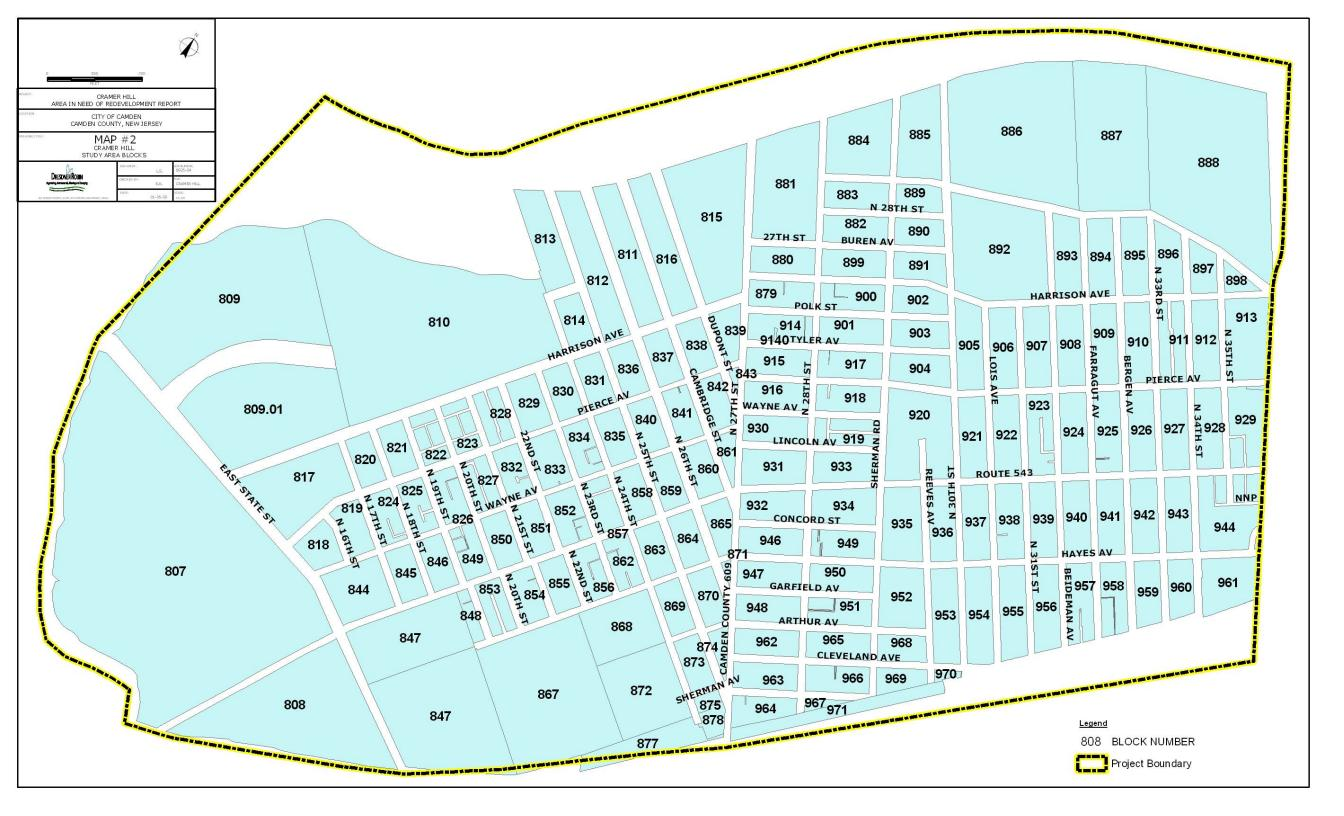
864	34, 37, 38, 39, 40, 41, 42, 43, 44, 45, 46, 48, 53, 54, 55, 56, 57, 58,	885	4, 5, 11, 21
	59, 60, 61, 72	886	6
865	1, 3, 4, 5, 6, 7, 8, 10, 11, 12, 13, 14, 17, 18, 19, 20, 21, 22, 23, 24, 26,	887	7, 14
	29, 30, 31, 32, 34, 35, 37, 40, 41, 42	888	10, 15
867	1, 1.01, 10, 15	889	1, 3, 4, 5, 27, 28, 29, 30, 31, 34, 47, 48, 78
868	12, 14	890	11, 24, 35, 36, 37, 38, 39, 40, 41, 42, 43, 44, 45
869	1	891	12, 13, 14, 15, 16, 17, 18, 21, 22, 23, 25
870	2	892	10, 11, 12, 15, 16, 30
871	15, 36, 39, 42	893	3, 5, 6, 7, 8, 9, 12, 13, 14, 17, 18, 19, 20, 21, 22, 23, 24, 25, 26, 27,
872	1		28, 29, 31, 32, 33, 34, 35
873	2, 4, 5, 6, 7, 8, 9, 10, 11, 12, 13, 14, 15, 16, 17, 18, 19, 20, 21, 22, 23,	894	1, 2, 3, 4, 6, 7, 8, 9, 10, 11, 12, 13, 14, 15, 16, 39, 40, 42, 43, 45, 51,
	24, 25, 26, 27, 28, 54, 55, 56		52, 53, 56, 61, 62, 64, 67, 70, 72, 73
874	29, 30, 31, 32, 33, 34, 35, 36, 38	895	17, 18, 20, 21, 22, 23, 24, 25, 26, 27, 28, 29, 30, 31, 32, 33, 35, 36, 37,
875	39, 40, 41, 42, 43, 47, 48, 49, 53		38, 41, 46, 47, 48, 50, 54, 55, 57, 58, 59, 65, 68, 71, 74, 77
878	44, 45, 46	896	1, 2, 3, 4, 5, 6, 8, 9, 11, 12, 13, 14, 25, 26, 27, 30, 32, 33, 36, 39, 40,
879	36, 37, 38, 40, 41, 42, 43, 44, 46, 47, 48, 49, 50, 54, 55, 56, 57, 58,		43, 44, 49, 50
	60, 61, 62, 63, 64, 65, 66, 67, 68, 69, 70, 71, 73, 79, 80, 81, 86, 90	897	15, 16, 17, 18, 19, 20, 21, 22, 24, 28, 31, 34, 35, 37, 42, 45, 46, 47, 48,
880	1, 2, 3, 4, 5, 7, 8, 9, 10, 11, 13, 14, 21, 22, 23, 24, 25, 26, 27, 28, 29,		51
	30, 31, 33, 76, 77, 78, 82, 83, 84, 85, 87, 88, 89	898	2, 3, 4, 5, 6, 7, 8, 9, 10, 11, 12,
881	1, 2	899	1, 6, 12, 14, 16, 17, 18, 19, 21, 22, 23, 24, 25, 26, 27, 28, 29, 30, 31,
882	18, 19, 20, 21, 23, 24, 25, 26, 27, 28, 29, 30, 32, 34, 35, 36, 37, 39,		32, 33, 34, 35, 36, 37, 38, 45, 46, 47, 73, 74, 75, 76, 77, 78, 79, 88,
	40, 44, 46, 49,		89, 90, 91
883	1, 2, 3, 4, 5, 11, 12, 13, 31		

1, 2, 3,

9	900	48, 50, 50, 51, 52, 53, 54, 55, 56, 57, 58, 59, 60, 61, 62, 63, 64, 65, 66,	912	1, 3, 5, 6, 7, 8, 9, 10, 12, 14, 15, 16, 18, 22, 23, 24, 25, 27, 29, 31, 33,
		67, 68, 69, 70, 71, 72, 73, 74, 75, 76, 77, 78, 80, 81, 82, 83, 84, 85, 86,		34, 35, 37, 41, 43, 44, 46, 47, 48, 49
		87, 92, 93, 94, 95	913	1, 2, 3, 4, 5, 6, 7, 8, 9, 10, 11, 12, 13, 14, 16, 17, 18, 22, 24, 26, 28,
9	901	1, 3, 5, 6, 7, 8, 9, 10, 11, 12, 13, 14, 16, 19, 21, 22, 23, 24, 25, 26, 27,		29, 30, 31, 34, 36, 37, 38, 39, 40, 41, 44, 50
		28, 29, 30, 33, 34, 36, 85, 86, 87, 88, 89, 90	914	1, 2, 3, 4, 5, 6, 7, 8, 9, 10, 11, 13, 14, 15, 16, 19, 23, 26, 28, 44, 46,
9	902	66, 67, 68, 69, 70, 72, 76, 85, 86, 94, 95, 96, 100		47, 48, 49, 50, 51, 52, 53, 54, 55, 56, 57, 58, 59, 60, 61, 63, 67, 68,
9	903	2, 82, 87, 89, 90, 91, 92, 99		70, 71, 72, 73,74
9	904	3, 73, 77, 93,	915	25, 26, 28, 29, 30, 31, 32, 34, 35, 39, 42, 43, 44, 45, 46, 47, 48, 49,
9	905	4, 25, 26, 27, 28, 29, 30, 31, 35, 36, 44, 45, 47, 49, 51, 53, 55, 57, 59,		50, 64, 65, 66, 69, 70,
		61, 62, 63, 64	916	2, 5, 6, 7, 8, 9, 10, 11, 12, 13, 14, 44, 45, 47, 48, 49, 50, 51, 52, 53,
9	906	1, 7, 9, 11, 13, 15, 17, 19, 22, 23, 24, 25, 26, 32, 38, 39, 40, 41, 42, 43,		54, 55, 56, 59, 60, 62, 64, 67
		44, 45, 47, 49, 50, 52, 53, 55, 56, 65, 117	917	42, 43, 44, 45, 46, 47, 48, 49, 50, 53, 56, 58, 59, 60, 61, 62, 63, 64,
9	907	61, 66, 67, 68, 69, 70, 71, 72, 73, 74, 75, 77, 80, 81, 82, 85, 87, 88,		65, 66, 67, 69, 70, 71, 72, 73, 75, 78, 83, 84, 91, 92
		90, 92, 94, 96, 101, 102, 104, 106, 108, 110, 112, 114, 115	918	1, 2, 3, 5, 6, 7, 8, 9, 10, 11, 12, 13, 14, 15, 16, 17, 18, 19, 20, 21, 22,
9	908	1, 2, 3, 4, 6, 8, 9, 11, 13, 15, 16, 20, 21, 22, 23, 24, 25, 26, 27, 28, 29,		23, 24, 26, 29, 30, 31, 32, 33, 34, 35, 36, 37, 38, 39, 40, 41, 42, 43,
		30, 31, 32, 33, 34, 35, 36, 37, 38, 40, 47, 49, 50, 101, 102, 103		95, 96, 97, 99, 100, 101, 102,103
9	909	51, 52, 53, 54, 55, 56, 57, 58, 59, 60, 62, 65, 66, 68, 71, 73, 74, 75, 76,	919	47, 48, 49, 50, 53, 54, 55, 56, 57, 58, 59, 60, 61, 62, 63, 64, 65, 66,
		80, 82, 83, 85, 87, 90, 92, 97, 99		67, 68, 71, 72, 73, 74, 77, 78, 79, 80, 81, 82, 83, 84, 85, 86, 87, 88,
9	910	1, 2, 3, 6, 7, 8, 9, 10, 11, 12, 13, 14, 15, 16, 18, 20, 21, 23, 26, 27, 29,		89, 90, 91, 92
		30, 31, 33, 36, 39, 42, 44, 46, 48, 50, 51, 52, 54	920	1, 17, 18, 19, 20, 21, 22, 24, 25, 26, 42, 43, 44, 45, 46, 47, 50, 51, 56,
9	911	55, 56, 57, 58, 59, 60, 61, 62, 63, 64, 65, 66, 67, 68, 69, 70, 71, 72, 73,		94, 95, 102
		74, 75, 76, 77, 78, 79, 80, 81, 82, 83, 84, 85, 88, 90, 91, 92, 93, 94,	921	57, 60, 62, 64, 66, 69, 70, 71, 72, 74, 75, 76, 78, 79, 81, 83, 84, 85,
		95, 96, 97, 98, 99, 100, 101, 102, 103, 104, 105, 106, 107, 108, 109,		87, 88, 89, 91, 93, 96, 97, 98, 100
		110, 111, 112, 113, 115		

000	0.5.7.0.0.40.44.45.40.40.00.00.00.04.00.07.00.00.04	000	04 00 00 04 05 00 07 00 00 40 40 44 45 40 47 40 40
922	2, 5, 7, 8, 9, 12, 14, 15, 16, 19, 20, 22, 23, 24, 26, 27, 29, 30, 32, 34,	932	31, 32, 33, 34, 35, 36, 37, 38, 39, 40, 42, 43, 44, 45, 46, 47, 48, 49,
	36, 37, 38, 40, 41, 42, 43, 44, 46, 50, 51, 52, 106, 107, 108, 109		51, 52, 53, 54, 55, 56, 57, 58, 59, 60, 61,75
923	53, 57, 60, 62, 63, 67, 70, 71, 72, 74, 76, 77, 81, 87, 88, 89, 90, 91, 92,	933	1, 3, 4, 5, 6, 7, 8, 9, 10, 11, 12, 13, 14, 15, 16, 17, 18, 19, 20, 23, 24,
	93, 94, 95, 96, 97, 98, 101, 102, 103, 104, 110, 111, 114, 116		25, 26, 27, 29, 33, 34, 35, 42, 58
924	3, 7, 8, 9, 10, 11, 12, 13, 14, 15, 20, 22, 24, 25, 26, 27, 28, 29, 30, 32,	934	43, 49, 50, 54, 55, 56, 57
	33, 35, 36, 37, 38, 39, 40, 41, 42, 43, 44, 45, 46, 47, 49, 50, 85, 86,	935	1
	100, 102, 103, 104	936	1, 2, 9, 10, 11, 14, 19, 20, 21, 22, 23, 24, 25, 26, 27, 28, 29, 38, 52,
925	51, 52, 53, 55, 59, 61, 62, 63, 64, 65, 66, 67, 69, 70, 71, 73, 74, 75, 76,		56, 60, 69,
	78, 79, 80, 81, 82, 83, 88, 89, 90, 91, 92, 93, 95, 97, 98, 99, 101, 102,	937	30, 31, 33, 34, 35, 36, 38, 39, 41, 42, 43, 44, 45, 46, 47, 48, 49, 51,
	106, 107, 108, 109, 110, 111, 112, 113, 115, 116, 117, 118, 119		53, 54, 55, 58, 59, 61, 62, 63, 64, 65, 67, 70
926	1, 2, 3, 4, 5, 6, 7, 8, 9, 10, 11, 13, 15, 17, 19, 21, 22, 24, 27, 28, 31, 32,	938	1, 2, 3, 4, 5, 6, 11, 12, 13, 14, 15, 16, 18, 21, 22, 23, 24, 25, 27, 28,
	67, 69, 70, 77, 78, 79, 81, 82, 83, 84, 85, 86, 87, 88, 89, 90, 91, 92,		30, 31, 32, 33, 34, 35, 36, 37, 38, 39, 82, 83, 84, 85, 86
	93, 94, 95, 96, 97, 98, 99, 100, 101	939	41, 42, 43, 44, 45, 46, 47, 48, 49, 50, 51, 52, 57, 59, 60, 61, 62, 64,
927	35, 37, 40, 43, 45, 46, 47, 48, 49, 50, 51, 52, 53, 54, 56, 60, 62, 63, 64,		65, 66, 67, 68, 70, 71, 72, 73, 74, 75, 76, 77, 78, 79, 80, 81, 86, 91,
	66, 68, 72, 73, 74, 75, 76		94, 95, 96, 99
928	1, 3, 4, 5, 6, 7, 8, 10, 12, 16, 20, 21, 22, 23, 24, 25, 26, 28, 29, 30, 31,	940	1, 3, 5, 6, 7, 8, 9, 13, 15, 17, 22, 23, 26, 27, 28, 29, 30, 31, 33, 35, 37,
	70, 71, 73, 74, 75, 76, 77, 81, 87, 88		81, 82, 83, 84, 85, 90, 91, 93, 97
929	37, 41, 42, 44, 46, 48, 50, 52, 53, 54, 55, 56, 57, 58, 60, 62, 67, 69, 72,	941	41, 42, 43, 44, 47, 48, 49, 50, 51, 52, 53, 64, 65, 66, 67, 68, 69, 70,
	79, 80, 82, 84, 85, 89, 90, 91, 92, 93, 94, 95, 96, 97		87, 88, 89, 96, 98
930	15, 16, 17, 18, 19, 20, 21, 22, 23, 24, 25, 26, 27, 28, 29, 30, 31, 32, 33,	942	1, 2, 3, 7, 8, 9, 10, 11, 12, 13, 14, 15, 16, 17, 18, 19, 20, 22, 24, 25,
	34, 35, 36, 37, 38, 39, 41, 42, 43, 46, 63, 66		26, 27, 28, 29, 32, 37, 39, 40, 41, 42, 100, 101, 102, 103
931	1, 2, 3, 4, 5, 6, 7, 8, 9, 10, 11, 12, 13, 14, 15, 16, 17, 18, 19, 20, 21, 22,	943	43, 45, 47, 48, 49, 51, 52, 53, 55, 57, 59, 61, 64, 66, 71, 72, 74, 75,
	23, 24, 25, 26, 27, 28, 29, 30, 62, 63, 64, 65, 66, 69, 70, 71, 72, 73,		76, 79, 81, 82, 84, 86, 88, 90, 94, 95, 96, 97, 98, 99
	74, 75		

944	3, 12, 13, 15, 16, 17, 20, 21, 22, 23, 28, 30, 31, 32, 33, 34, 35, 36, 37,	957	1, 3, 4, 6, 8, 9, 10, 11, 12, 13, 14, 15, 16, 17, 18, 19, 20, 21, 22, 23,
	38, 39, 40, 41, 42, 43, 44, 45, 46, 47, 48, 49, 50, 51, 52, 53, 54, 55,		24, 25, 26, 27, 28, 29, 30, 31, 32, 33, 34, 35, 36, 37, 38, 39, 40, 41,
	56, 57, 58, 59, 60, 61, 62, 63, 67, 218		42, 43, 44, 92, 93, 94, 95, 96, 97, 98, 99, 100, 101, 102, 103, 104
946	2, 3, 5, 6, 7, 8, 9, 10, 11, 12, 13, 14, 15, 16, 17, 18, 19, 20, 21, 53, 54,	958	45, 46, 47, 48, 49, 50, 51, 52, 53, 54, 55, 56, 57, 58, 59, 60, 63, 64,
	55, 58, 59, 60, 61, 62, 64		68, 70, 71, 72, 73, 75, 76, 77, 78, 79, 80, 81, 82, 83, 84, 85, 86, 87,
947	22, 23, 24, 25, 26, 27, 28, 29, 29, 30, 31, 32, 33, 34, 35, 36, 37, 38,		88, 89, 90
	40, 41, 42, 43, 45, 46, 47, 48, 49, 51, 52, 57, 63, 66	959	1, 2, 4, 5, 6, 7, 8, 9, 15, 18, 19, 20, 21, 22, 24, 27, 44,
948	1, 2, 3, 4, 5, 6, 7, 8, 10, 12, 13, 14, 15, 16, 18, 20, 21, 22, 23, 46, 48,	960	29, 30, 31, 32, 33, 34, 35, 36, 37, 38, 39, 40, 41, 42, 43, 49, 50
	49, 50, 54, 55, 56, 57, 66	961	4, 5, 6, 7, 8, 9, 10, 11, 14, 24, 25, 27, 29
949	2, 3, 4, 5, 6, 7, 10, 11, 14, 15, 16, 17, 18, 19, 54, 55, 56, 57, 58, 59,	962	25, 26, 27, 28, 29, 30, 31, 32, 34, 35, 36, 37, 38, 39, 40, 41, 42, 43,
	60, 61, 62, 63, 64, 65, 66, 67, 69, 71, 72, 73, 74, 76, 77, 78		45, 51, 52, 53, 58, 59, 60, 62, 63, 65
950	20, 21, 22, 23, 24, 25, 26, 27, 28, 29, 30, 31, 32, 33, 34, 35, 36, 37,	963	1, 2, 3, 4, 5, 6, 7, 8, 10, 11, 12, 14, 15, 16, 17, 18, 19, 20, 21, 22, 23,
	38, 39, 41, 42, 43, 44, 45, 46, 48, 49, 50, 51, 52, 53, 75		24, 25, 26, 27, 28, 29, 30, 31, 67, 68, 69, 71, 72, 73, 75
951	1, 3, 4, 5, 6, 7, 8, 9, 10, 11, 12, 13, 14, 15, 16, 17, 18, 19, 19, 19, 20,	964	32, 39, 40, 42, 44, 45, 46, 47, 48, 50, 60
	21, 23, 24, 25, 27, 27, 28, 28, 28, 58, 59, 62, 63, 64	965	30, 31, 32, 33, 34, 35, 36, 37, 38, 39, 40, 41, 42, 43, 43, 44, 45, 47,
952	12,		48, 49, 51, 52, 53, 54, 55, 56, 57, 60, 61
953	1, 2, 5, 6, 7, 8, 9, 10, 11, 12, 13, 14, 17, 18, 24, 25, 26, 31, 32, 33, 34,	966	1, 2, 3, 4, 5, 6, 7, 9, 10, 11,12, 13, 14, 15, 16, 17, 18, 19, 20, 21, 22,
	36, 39, 41, 43, 45, 47, 49, 51, 53, 55, 57, 59, 60		23, 29, 30, 31, 32, 35, 36
954	62, 63, 64, 66, 68, 70, 72, 74, 76, 78, 80, 82, 84, 86, 88, 90, 92, 93,	967	24, 25, 26, 27, 28
	95, 97, 99, 101, 103, 105, 106, 108, 110, 112, 114, 116, 117, 118,	968	2, 3, 4, 5, 6, 15, 16, 17, 18
	120, 123, 127, 128, 129,130, 131	969	7, 8, 9, 10, 11, 12, 13, 14
955	1, 3, 5, 6, 7, 9, 10, 11, 13, 15, 16, 17, 21, 31, 32, 33, 34, 35, 36, 37,	970	61
	38, 39, 40, 41, 42, 43, 44, 45, 46, 56, 57, 58, 59, 60, 63		



III. Study Area Characteristics and Conditions

A. Zoning

The current zoning standards governing development within the Study Area include R-1-A (Residential), R-2 (Residential), M-R (Manufacturing-Residential), C-R (Commercial-Residential), I-1 (Light Industrial), I-2 (Heavy Industrial) and CV-2 (Conservation Overlay Zone). The majority of the Study Area between North 37th Street and North 27th Street, as well as a smaller area to the southwest of North 27th Street fall in the R-1-A Residential District. A large block in the south of the neighborhood along Cooper River is zoned R-2 Residential. Portions of the River Road / River Avenue corridor are zoned C-R Mixed Use. The M-R Manufacturing-Residential District is located along the northern portion of the Back Channel of the Delaware River, from North 30th Street to North 37th Street. The I-1 Industrial District is also located along the Back Channel of the Delaware River from State Street to 30th Street. The I-2 Industrial District is located along the New Jersey Transit and Conrail lines on the eastern and southeastern border of the neighborhood. **Map 3 illustrates the current zoning districts for the Study Area.** Following is an overview of the zoning contained within the Study Area:

R-1-A Residential: provides for single-family detached dwelling units at a maximum density of approximately 14.5 dwelling units per acre. Uses permitted in the R-1-A District include single family dwellings of any type and customary accessory buildings, municipal buildings, noncommercial parks, playgrounds, churches, educational institutions, planned unit residential developments, home occupations,

parking structures and recreation areas. Specifically prohibited are billboards and lodging houses.

R-2 Residential: provides for single-family and multi-family dwellings at a maximum density of one hundred and nine (109) units per acre. Uses permitted in the R-2 District include single family dwellings of any type and customary accessory buildings, municipal buildings, noncommercial parks, playgrounds, churches, educational institutions, planned unit residential developments, home occupations, parking structures and recreation areas.

M-R Manufacturing-Residence Mixed Use District: provides manufacturing-residence mixed use areas. All uses permitted in the R-2 zone are allowed in the M-R zone. Additional permitted uses include telephone exchangers, non-commercial clubs, gas or electric substations, convenience retail, wholesale establishments and manufacturing establishments.

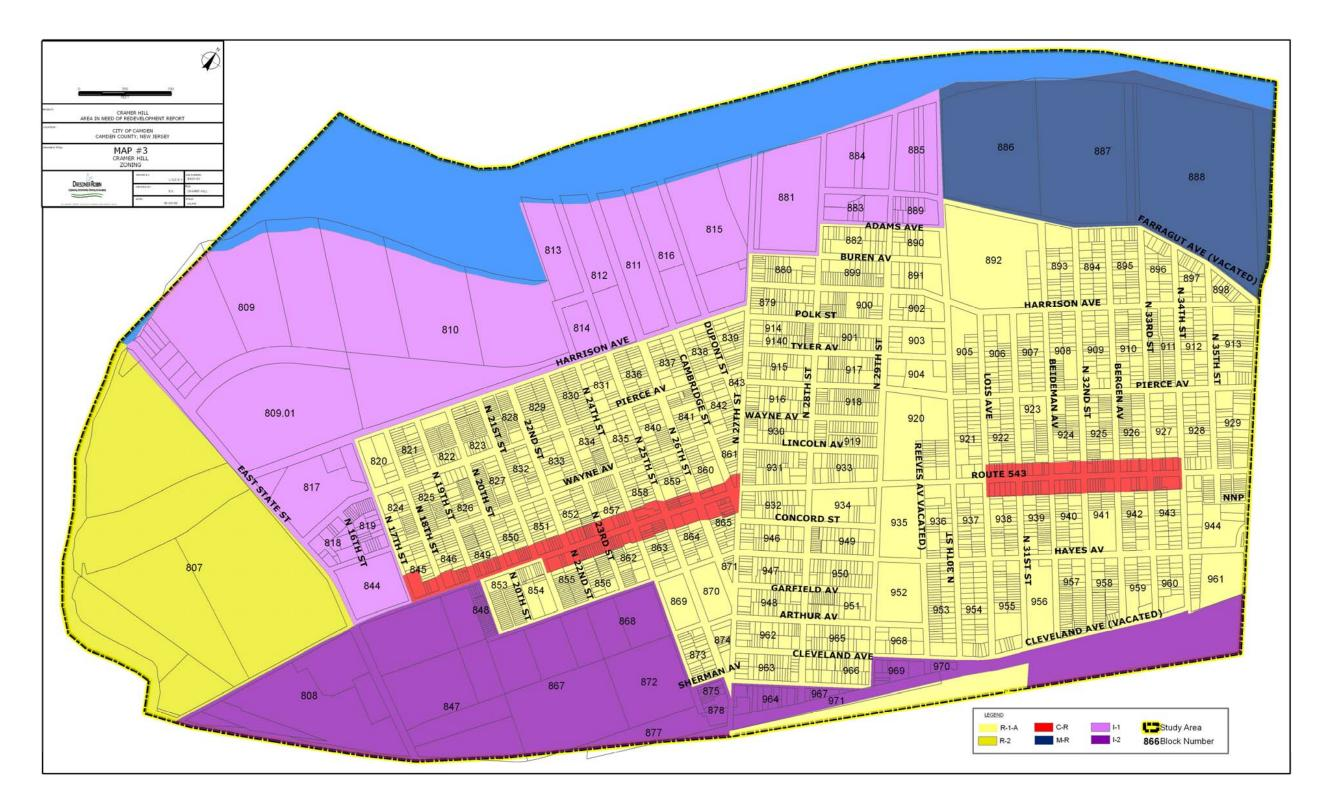
C-R Commercial-Residential Mixed Use District: provides a mix of single family and multi-family dwellings with general retail commerce and services on the first floor. Wholesale, storage and warehouse facilities, junkyards, hotels, adult entertainment uses and amusement centers are prohibited in the C-R District. Businesses found in the C-R District include grocery stores, bakeries, pharmacies, newspaper and magazine stores, funeral homes, restaurants, gas stations, auto service establishments, clothing stores, barber and beauty shops, dry cleaners and laundries, professional and governmental offices and parking lots.

I-1 Industrial District: provides for light manufacturing and heavy commercial use. Residential uses are prohibited in the I-1 zone, as are: the storage of hazardous gas, slaughterhouses other than poultry, foundries, forge shops, junkyards, automobile disassembly plants, the generation of power, adult entertainment uses or the storage of explosives or radioactive material.

I-2 Industrial District: provides for heavy industrial and manufacturing use. All uses are permitted that are allowed in the I-1 district. Specifically prohibited are: trailer camps; drive-in theaters; auction marts; disassembly plants; any use of materials with potential fire hazard or poisonous gases, chlorine or bleach manufacturing, arsenal manufacturing or storage of explosives or sulphuric hydrochloric acid manufacturing; place of public assembly; residential uses and adult entertainment uses.

CV-2: provides for various types of public and semi-public recreational development, conservation and other open space uses and activities that are consistent with the greenways component of the Future Camden Master Plan and the requirements of the New Jersey Freshwater Wetlands Act. All uses allowed in the CV-1 District are permitted, such as: biking, hiking and interpretive trails; fishing piers; small boat ramps; vista platforms; picnicking; beaches; gardens and other natural areas. Additional uses include: public parks and playgrounds; playfields; winter sports areas; swimming pools; commercial recreational facilities; cemeteries; amphitheaters, nature centers, community centers and environmental centers and marinas. Specifically prohibited are: motorized vehicle use (except on paved roads and boat launches) and the sale and consumption of alcohol.

The City of Camden zoning ordinance was last updated in 1978 and the current zoning is inappropriate for certain parts of the Study Area. Specifically, the land along the Back Channel of the Delaware River is zoned as Industrial and Manufacturing-Residence Mixed Use. While these industrial uses historically developed along the waterfronts throughout Camden and were integrated with residential neighborhoods, the mixing of residential and industrial uses is no longer considered conducive to healthy, safe and prosperous communities. Furthermore, these industrial uses limit the ability of local residents to access the waterfront, a key goal indicated in the New Jersey State Plan. The piecemeal ownership of public vacant lands and private industrial facilities along the Back Channel does a large disservice to the Cramer Hill neighborhood by limiting development and public use of the riverfront. The Camden Master Plan of 2002 recognizes that this area contains obsolete uses detrimental to quality of life in the neighborhood and in the future Land Use Plan for Cramer Hill designates these blocks as Mixed-Use Corridor, Medium-Density Residential, Community Facilities and Parks and Recreation & Open Space along with a small portion of Light Industrial.



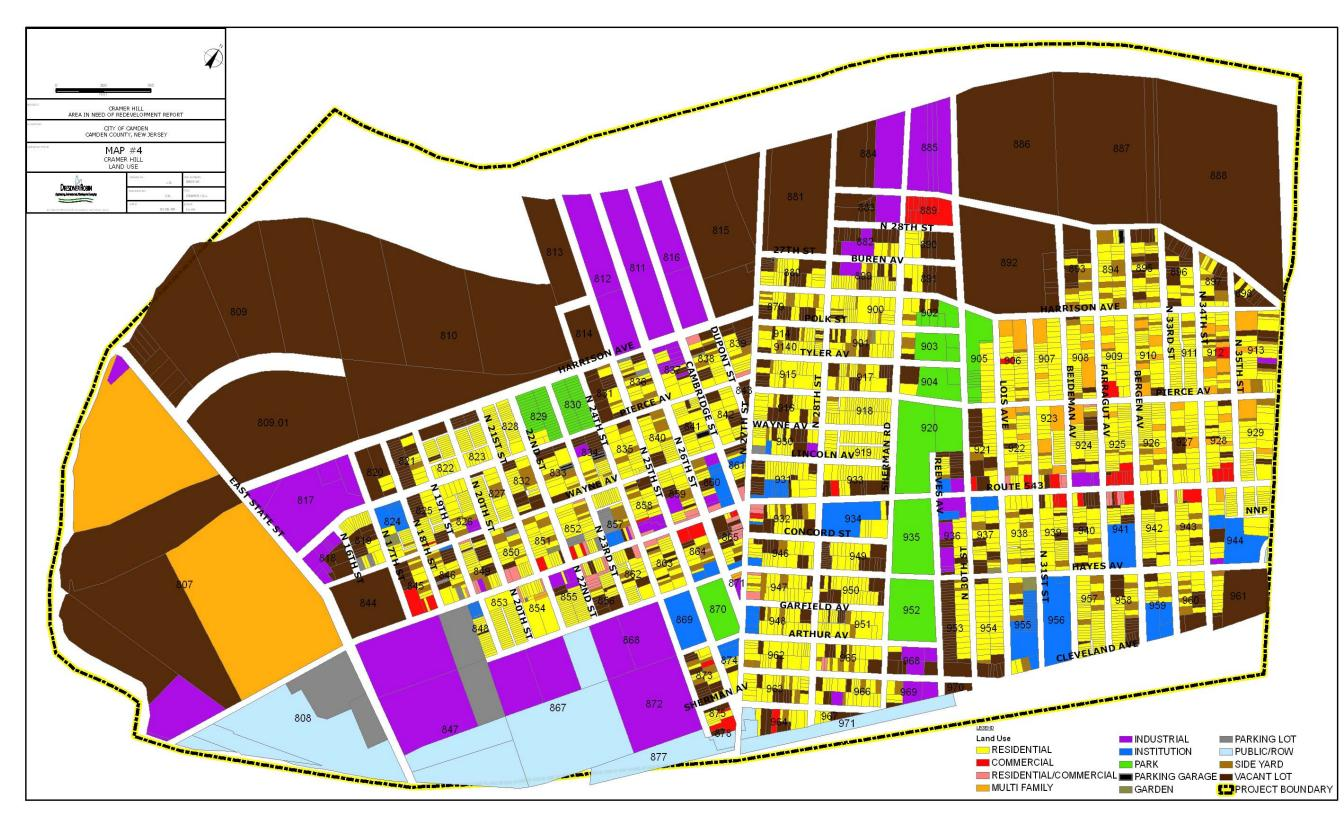
B. Land Uses and Vacancy

The majority of properties (63%) in the Cramer Hill Study Area contain residential structures. 60% of lots in the Study Area contain attached, two-story row homes, 1.3% of lots in the Study Area contain multi-family buildings and 1.4% contains mixed-use residential / commercial buildings. The second most-prominent land use in the Area is undeveloped land, which makes up nearly one-third (29%) of the Study Area. Undeveloped land is used here to include any type of land use that does not contain a structure or other improvements, such as parking lots, side yards, gardens and completely unoccupied lots. Land uses not included in this category are parks land and rights of way.



In the site reconnaissance, side yards were defined as vacant parcels that were being maintained and were found under the same ownership as a residential or commercial structure on an adjacent parcel. Likewise, parking lots were defined as vacant lots being used for legitimate parking by an adjacent commercial, residential or institutional use under the same ownership. A total of 8.7% of Study Area parcels are recognized as side yards, 0.6% are parking lots, 0.2% are gardens and 19.4% are unoccupied or vacant lots. In total, there are 229 publicly-owned vacant properties in the Study Area, which account for 21% of the total number of undeveloped lots.

The majority of vacant lots, and the largest vacant lots in the Study Area, are located on formerly industrial parcels along the Back Channel of the Delaware River to the northwest and Cooper River to the southwest. Most of these large, vacant waterfront properties are owned by the City of Camden. Additional vacant lots are scattered throughout the Study Area blocks, yet are more prevalent in blocks near the periphery of the neighborhood. In addition to residential uses and vacant parcels, there are a number of commercial, institutional and industrial properties in this neighborhood as well. 1.5% of the parcels in the Study Area are strictly commercial and 1.4% are mixed-use residential/commercial. Most commercial lots are located along the River Road / River Avenue commercial corridor, running northeast to southwest through the Study Area. Institutional uses occupy 1.6% of the parcels in the Study Area. These include churches, schools and other non-profit institutions. Many of these properties are located along the River Road / River Avenue corridor while the remaining sites are scattered throughout the neighborhood.



2.2% of the parcels in the Cramer Hill Study Area house industrial operations, many of which are large lots and some of which cover entire city blocks. These industrial uses are located primarily along the Back Channel of the Delaware River at the northwestern edge of the neighborhood and adjacent to the rail right-of-way along the southeastern border of the Area. A total of 0.2% of all parcels in the Study Area are designated as "Right of Way" for Conrail freight lines and New Jersey Transit passenger rail lines, located in the south and southeastern portions of the neighborhood. An important feature of Cramer Hill is its open space. At the northern end of the neighborhood is Von Neida Park, which is 18.75 acres and cuts through the neighborhood on a northwest-southeast axis. The park contains baseball fields, playgrounds, basketball courts and other uses. The park constitutes 2.6% of the Study Area parcels.

The mixed uses found in the Cramer Hill neighborhood, its transit accessibility and its ample open space provide the potential for a very walk able, accessible community with high levels of public activity. The River Road / River Avenue commercial corridor interconnected street grid and Von Neida Park are a strong infrastructure foundation. Diverse land uses, including commercial parcels interspersed on corner lots within residential neighborhoods is evidence of an organic, human-scale pattern of development. However, the neighborhood is plagued by an inordinately high number of unoccupied lots and other forms of vacant parcels, such as side yards and parking lots. These vacant properties detract from neighborhood vibrancy, provide a venue for criminal activity and are an inefficient use of urban land. These vacant parcels

must be addressed as potential sites for infill development that will add to the current mix of residential and commercial uses.

Additionally, the neighborhood is surrounded by industrial uses that have naturally occurred along riverfronts and rail lines. These industrial uses must be addressed individually to determine whether their location remains appropriate according to present and future planned land uses and whether their presence is contributing to the decay experienced by the Cramer Hill neighborhood. For instance, the industrial uses along the Back Channel of the Delaware River are particularly detrimental to the Cramer Hill neighborhood in that they restrict public access to the riverfront and represent a "blighting" influence on the adjacent residential area, as evidenced by the fact that many of the residential blocks bordering the area show higher rates of dilapidation and vacancy.

These ten industrial lots located on five blocks along the Back Channel are owned and operated by two companies. Express Marine (also identified as Tucker Towing), a barge transportation service, operates on five contiguous lots in the northern portion of this area (Block 883, Lot 5; 884, Lot 3 and Block 885, Lots 4, 11 and 21). Riverfront Recycling, a Class B recycling facility, is located on five contiguous lots to the southwest: Block 811, Lot 8; Block 812, Lots 3 and 4 and Block816, Lots 2 and 8. Additionally, Riverfront Recycling operations are encroaching upon Lots 7 and 9 of Block 815, both of which are owned by the City of Camden. Furthermore, Riverfront Recycling has accrued a number of violations for unlawful operations and environmental contamination and has recently even lost its license as a recycling facility. (These violations are documented in files from the New Jersey Department of

Environmental Protection, Appendix D.) These five blocks are the only waterfront industrial uses that remain in Cramer Hill, including the Back Channel and Cooper River waterfronts. The remainder of the area consists of vacant lands. The Back Channel waterfront is primed for redevelopment, which could provide the benefits of open space and waterfront access to local residents as well as improve property values and reduce the blighting patterns in adjacent residential areas. The exception of these lots, currently in industrial use, detracts from the ability to implement comprehensive redevelopment of the Cramer Hill waterfront.

The City of Camden has prioritized waterfront revitalization in its citywide vision for the future in the City of Camden Master Plan (2002). Additionally, the State of New Jersey supports this notion, specifying public access to coastal and waterfront areas as a statewide policy in the State Redevelopment Plan (2001). Furthermore, the State Plan emphasizes the need for the demolition or relocation of industrial uses where "redevelopment opportunities may be increased by land assembly." In short, both the City and the State support the vision of comprehensive redevelopment of the Cramer Hill waterfront, and the relocation of incongruent and obsolete industrial uses. It is necessary to acknowledge the potential of the existing industrial uses to cause further detriment to the adjacent residential neighborhood as well as the benefit of opening up the waterfront area as a public park and greenway, linking directly to the Von Neida park system. A comprehensive redevelopment effort in this area is the primary means by which the inaccessible and underutilized waterfront land can be redeveloped to a public open space providing ecological, social and

health benefits to the Cramer Hill neighborhood and City of Camden. Below is a breakdown of the current land uses identified in the Cramer Hill neighborhood. **Map 4 delineates all land uses in the Study Area.** * Institutional land uses include all active churches, schools and government buildings.

Land Use	Number of Lots	Percent of Study Area Lots
Residential	2265	60%
Multi-family Residential	48	1.3%
Residential / Commercial	53	1.4%
Commercial	57	1.5%
Institutional*	59	1.6%
Industrial	82	2.2%
Garage	10	0.3%
Side Yard	327	8.7%
Garden	7	0.2%
Parking Lot	22	0.6%
Unoccupied Lot	731	19.4%
Right of Way	9	0.2%
Park	100	2.6%
TOTAL	3770	100%

C. Building Conditions

The following methods were used in gathering information and preparing a physical condition survey of the Study Area. The site reconnaissance and data collection described below was conducted and overseen by a professional licensed planner.

- a. Parcel ownership, land use, lot assignments, size and assessed value were obtained from the municipal tax records for the Study Area parcel. When necessary, land use categories were modified through field surveys. Dresdner Robin made every effort to verify tax record information through field surveys, but takes no responsibility for the correctness of tax record information provided by the City of Camden.
- b. A physical survey of the property was conducted to determine the general physical condition for the parcel within the Study Area, and where necessary to modify characteristics obtained from the tax records. The criteria for the evaluation of the condition of buildings and properties consisted of those factors that would indicate the generality of active maintenance and investment, or the lack thereof, in the residence, business, plant or property surveyed. Building and property condition was determined by focusing on certain indicators such as the following: windows, entranceways, siding, brickwork, cornices, sidewalks and curbing, evident rubbish, foundations and retaining walls, fencing, arrangement of driveways, parking and loading areas, relationship of buildings and land use to the surrounding area, condition of pavement and the grounds in general. Factors which weighed against a positive rating included: cracks and fissures in masonry or concrete,

broken windows, rotted and deteriorated wood elements, missing or damaged siding sections, evident debris and poor maintenance of the grounds or lot areas, rusted or broken fencing elements, damaged or missing sidewalk areas and overcrowding or excessive coverage of buildings and land-use.

Building conditions were assessed during site reconnaissance conducted and overseen by a professional licensed planner. Building conditions were evaluated as either: "Good," "Fair" or "Poor" according to descriptive standards set forth by Dresdner Robin. The following descriptive standards were also used for evaluating the physical conditions of the buildings where applicable:

Good- A structure with no noticeable building code violations. However, it may need minimal improvements, e.g. painting, woodwork, replacing of windows sash.

Fair- A structure, which is beginning to deteriorate, noted by an urgent need for painting, replacement of windows, repair of fire escapes, steps, and roof repairs.

Substandard- Structure indicating several major maintenance problems or code violations. Such problems or code violations include electrical, plumbing, and/or hearing, ventilating, air conditioning systems, etc. Other significant conditions are those deemed to be unsafe, unsanitary, obsolete or

possess any such characteristics, or are so lacking in light, air or space as to be conducive to unwholesome human occupation.

Dilapidated- A structure in the advanced stages of deterioration is considered to be substandard, unsafe, unsanitary or obsolete. These buildings possess major code violations and maintenance problems so as not to be fit for human habitation or fall into so great a state of disrepair as to be untenantable.

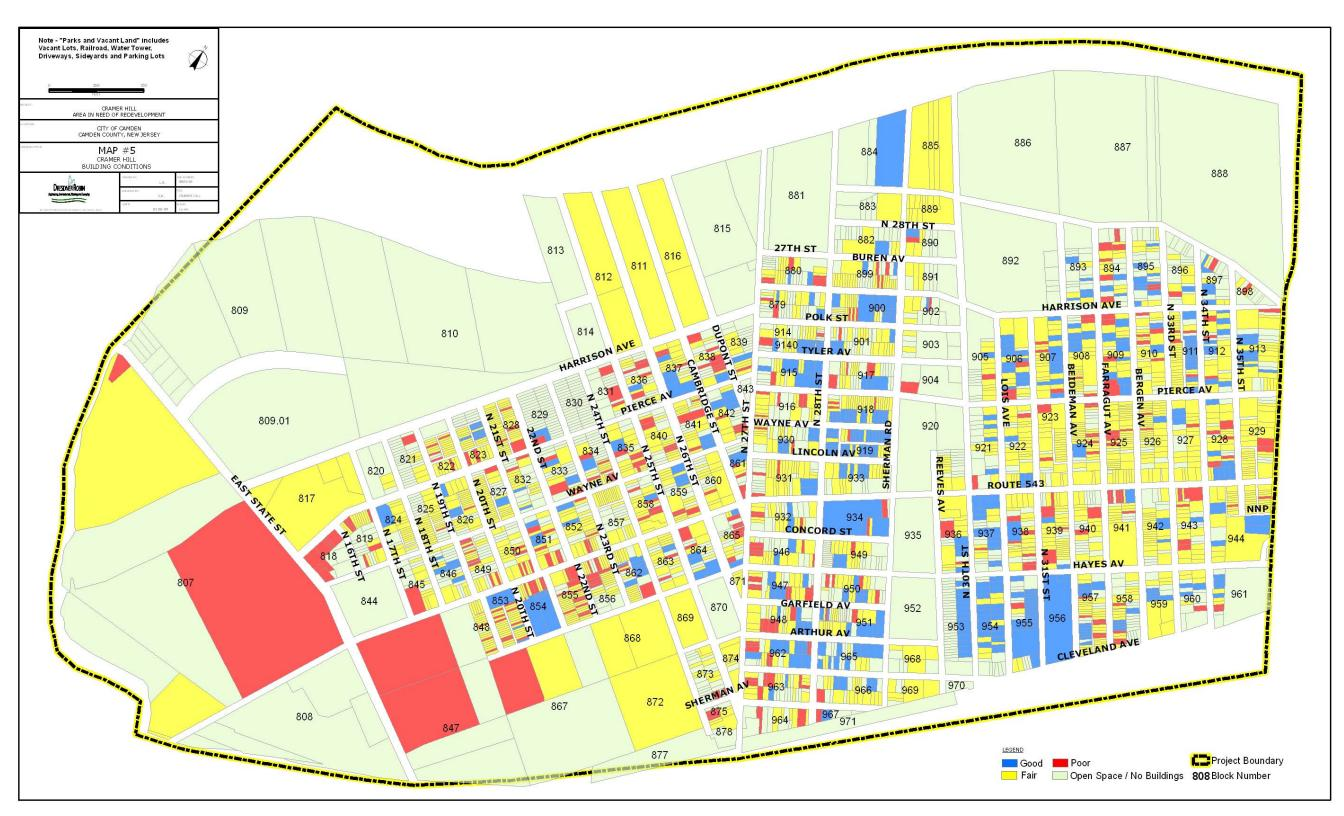
The physical survey revealed that a majority of the parcels containing structures in the Cramer Hill Study Area are in "Good" (18.8%) or "Fair" (66.6%) condition. Conversely, 14.6% of structures are in "Poor" condition. Poor condition buildings typically suffered from physical dilapidation due to lack of maintenance as well as vandalism, evidenced in broken windows, rotting wood, water damage, cracked foundations and other structural damage. The majority of structures found in the Cramer Hill Study Area (88%) are residential buildings. The number of "Poor" condition structures is low compared to nearby Camden neighborhoods, which often have higher levels of decaying housing. Nevertheless, these "Poor" condition buildings represent a significant portion of Cramer Hill parcels and are strong indicators of the need for reinvestment. Dilapidated and vacant structures are present on almost every block in the Study Area. The table below describes the building conditions found in the property survey. **Map 5 shows building conditions of all parcels with structures in the Area.**

Building Condition	Number of Lots	% Lots Containing Buildings
Good	485	18.8%
Fair	1713	66.6%
Poor	376	14.6%
TOTAL	2574	100%

*This table

includes *only* parcels with buildings. Undeveloped lots, park space and rights of way are not included.





D. Occupancy

Occupancy was assessed during site reconnaissance as a category separate from land use, due to the fact that each building and / or lot has both a use and an occupancy status. In the occupancy field, each parcel was judged by whether it was being utilized (as a building or lot). The three categories of occupancy reflect this status: "Occupied "signifies an occupied building or utilized lot, "Vacant Building" signifies an unoccupied building and "Vacant Lot" signifies an unutilized lot. Additionally, a total of 197 buildings in the Study Area (5%) are vacant, abandoned and boarded-up buildings. These represent 50% of the "Poor" condition buildings. 164 of these boarded-up buildings are residential. Abandoned buildings such as these are particularly detrimental to residential neighborhoods, as they harbor vermin, induce vandalism and provide a venue for criminal activity, thereby affecting the property values and quality of life of the surrounding community.

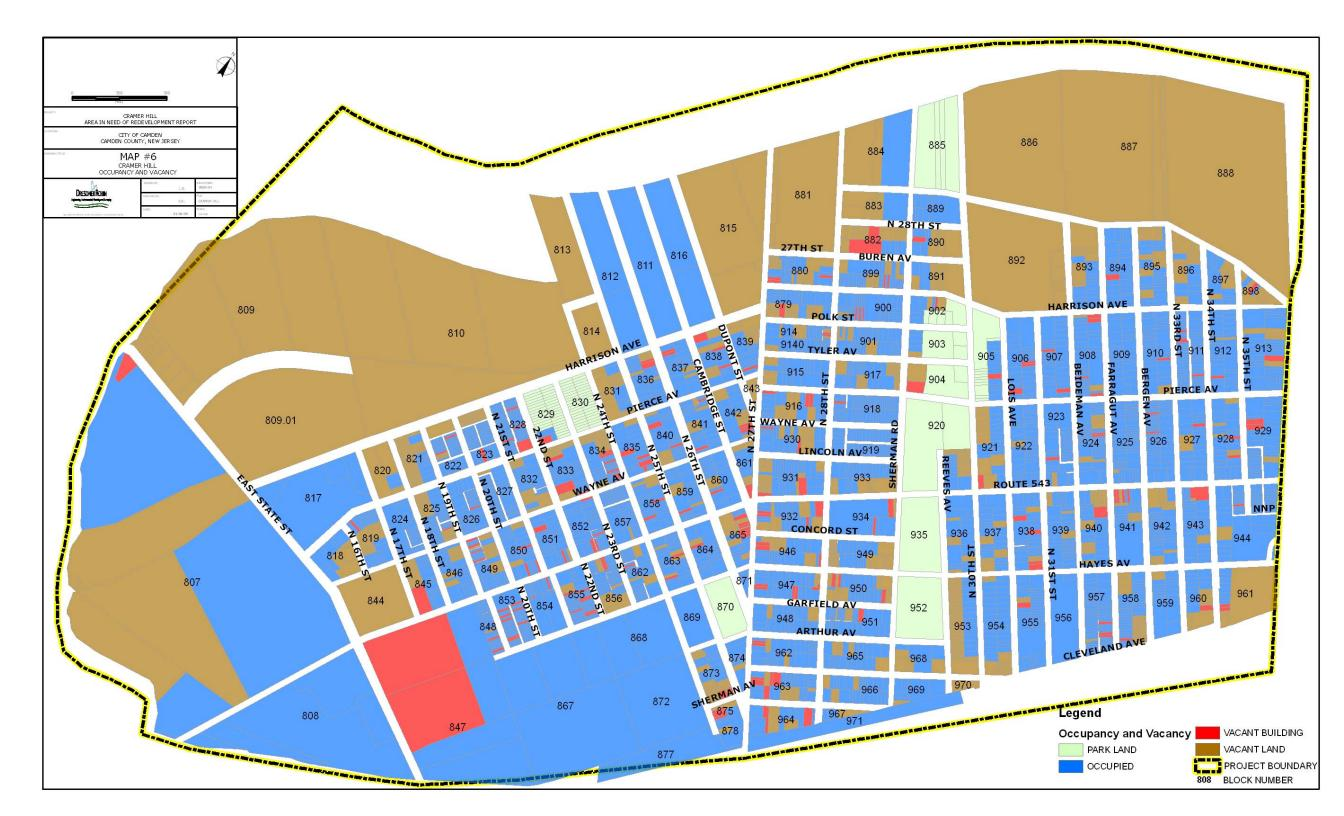
A total of 731 parcels are "Vacant Lots," representing a total of 20% of the parcels in the Study Area. These are parcels of land that are serving absolutely no use, and are currently abandoned or not maintained by their owners. The remainder (2742 lots) are occupied lots in that they are currently in use. These include both occupied buildings *and* occupied parcels of land that do not contain buildings. Examples of "Occupied" lots that do not qualify as "Vacant Lots" are side yards, gardens, parking lots and rights of way. A side yard is defined as open land that is currently being maintained as yard space and is under the same ownership as an adjacent residential, commercial or institutional lot. A parking lot is defined as spaces that are currently being used for automobile parking and are under the same ownership as an

adjacent residential, commercial or institutional lot. A garden is a fully productive garden, under public ownership and a right-of-way is land utilized for transportation and owned by a transit company.

Occupancy	Number of Lots	Percent of Study Area Lots
Occupied Lots	2742	75%
Vacant Land	731	20%
Vacant Buildings	197	5%
TOTAL	3670	100%

^{*}This table does *not* include parcels serving as park space (100 parcels).





E. Environmental Conditions

New Jersey state law (NJSA 58:10B-23d) states that a brownfield is "any former or current commercial or industrial site that is currently vacant or underutilized and on which there has been, or there is suspected to have been, a discharge of a contaminant." Sections of Cramer Hill have traditionally been home to a variety of industrial uses and therefore contain potentially contaminated sites which may require environmental remediation before redevelopment can occur. There are twelve sites in Cramer Hill that have been identified by the New Jersey Department of Environmental Protection as Known Contaminated Sites and four brownfields identified by the City of Camden. These sites cover a total of fifty (50) lots on fourteen (14) blocks. These blocks and lots that contain contamination are listed below. Active and dormant industrial sites, as well as large vacant lots, may contain contamination and therefore have been designated as suspected contamination sites. The block and lot locations of these ninety-five (95) sites with suspected contamination are also listed below. Map 7 displays the location of known and suspected contaminated sites and brownfields. The information summarized in this section does not confirm or guarantee the absence or presence of disposed hazardous waste or environmental concerns on any property within the Study Area.

Known Contaminated Sites:

Block 807, Lots 1.01, 2, 2.01 Block 809, Lots 7, 8, 9, 10, 11, 12, 13, 14, 15, 16, 17 Block 809.01, Lot 18 Block 810, Lots 4, 5, 6,18.01 Block 815, Lots 7, 14

Block 819, Lots 4, 5, 7, 8, 9, 12, 20, 21, 22, 23, 24, 26, 27, 28, 29, 33

Block 844, Lot 13

Block 847, Lots 2, 17

Block 866, Lots 2, 17

Block 867, Lots 1, 10, 15

Block 868, Lots 12, 14

Block 881, Lot 2

Block 882, Lot 23

Block 892, Lot 12

Suspected Contaminated Sites:

Block 807, Lots 1.01, 2, 6.01, 21, 63

Block 808, Lots 1, 7, 13

Block 809, Lots 7, 8, 9, 10, 11, 14, 15, 16, 17, 18

Block 809.01, Lot 18

Block 810, Lots 4, 5, 6, 18.01

Block 811, Lot 8

Block 812, Lots 3, 4

Block 813, Lot 1

Block 814, Lot 2

Block 815, Lot 7, 9

Block 816, Lots 2, 8

Block 817, Lots 1, 1.01, 52, 60

Block 818, Lots 14, 16

Block 820, Lots 2, 21

Block 822, Lot 35

Block 839, Lot 18

Block 844, Lot 13

Block 847, Lots 2, 17

Block 859, Lot 41

Block 866, Lots 2, 17

Block 867, Lots 1, 10, 15

Block 868, Lots 12, 14

Block 880, Lot 85

Block 881, Lots 1, 2

Block 882, Lot 23

Block 883, Lots 1, 5, 11

Block 884, Lots 1, 2, 3

Block 885, Lots 4, 5, 11, 21

Block 886, Lot 6

Block 887, Lot 14

Block 888, Lot 10

Block 809, Lot 11

Block 891, Lot 18

Block 892, Lots 11, 12, 15

Block 893, Lot 3

Block 899, Lot 6

Block 904, Lot 73

Block 921, Lot 74

Block 927, Lot 47

Block 933, Lot 35

Block 936, Lots 1, 14, 38

Block 942, Lot 1

Block 944, Lot 218

Block 949, Lot 7

Block 953, Lot 60

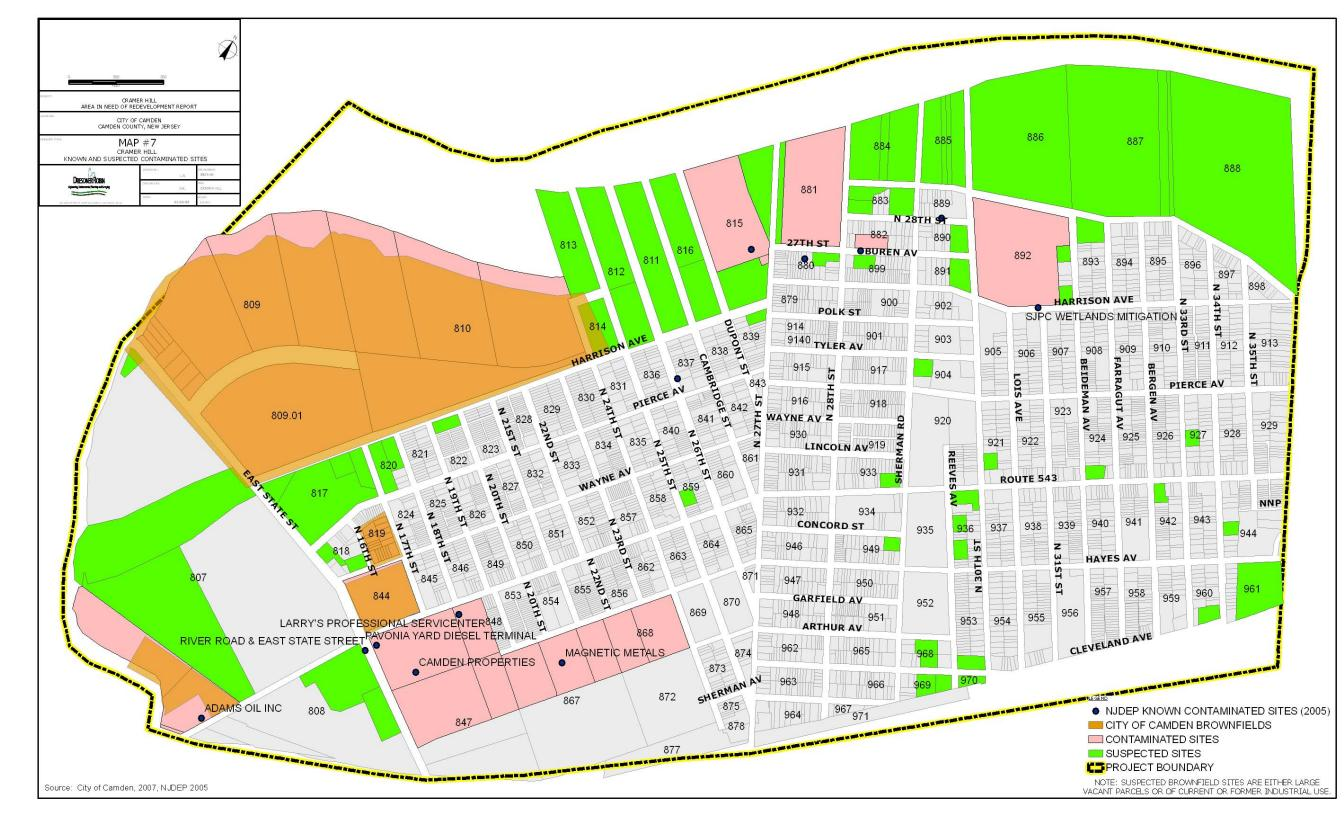
Block 960, Lot 42

Block 961, Lot 14

Block 968, Lots 5, 15

Block 969, Lots 10, 11

Block 970, Lot 61



F. Property Ownership

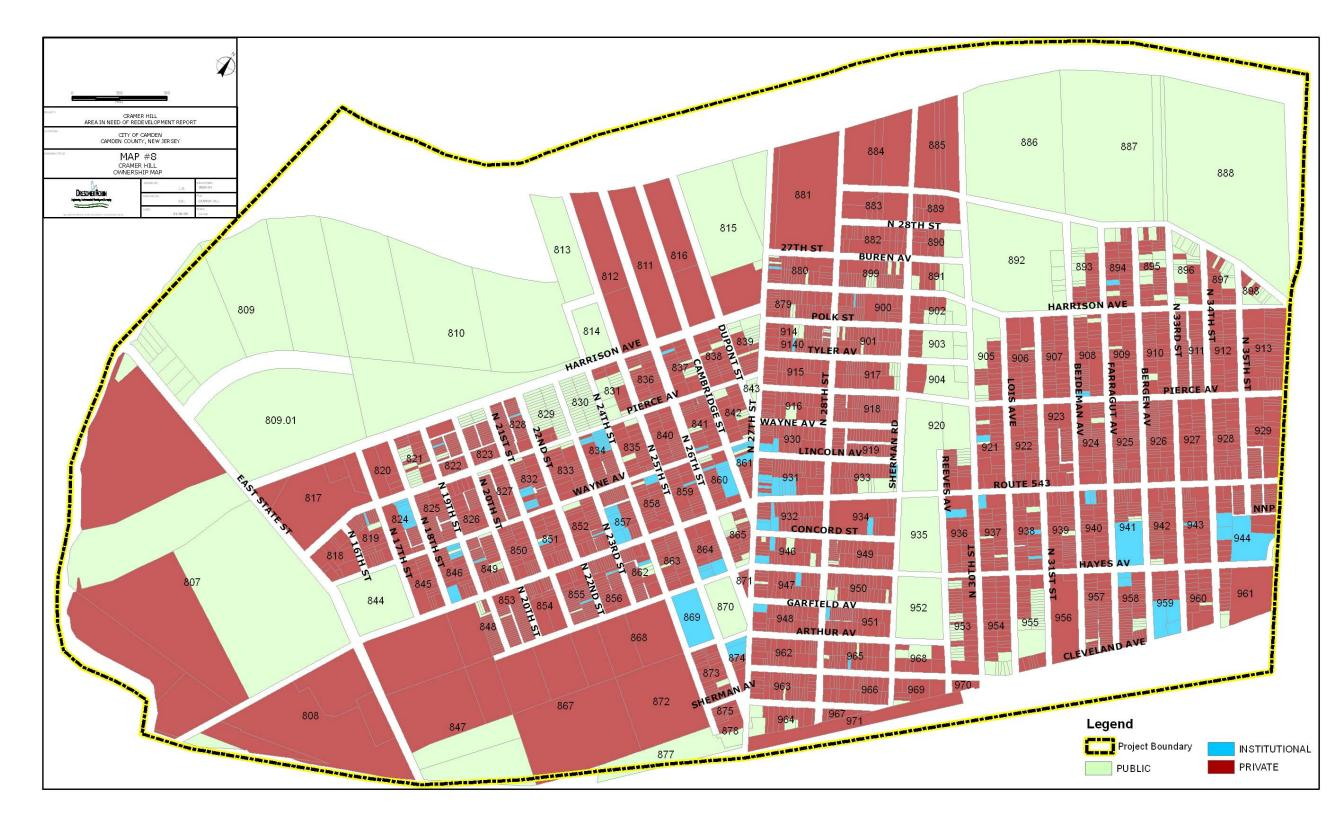
Parcels in the Cramer Hill Study Area are owned predominantly by private entities, such as individuals and businesses, which own 86.7% of properties. Non-profits and institutions, such as churches, hospitals and schools, own 2.5% of properties. 10.8% of the Study Area parcels are owned by public entities including the City of Camden, Camden Redevelopment Authority, City of Camden Housing Authority, Camden County (including the Camden County Improvement Authority and the Camden County Municipal Utilities Authority) and NJ Transit. The high level of public ownership in the Area points to the economic decline which Camden has witnessed over the past fifty years. As building owners were no longer able to maintain their homes, buildings were abandoned and left to deteriorate. Eventually these debilitated structures were purchased by public entities or foreclosed upon by the City of Camden due to lack of tax payments. They remain public properties due to a general lack of investment by the private sector.

At the time of this survey, 21% of all vacant parcels were owned by the City of Camden or another public entity. On most of the publicly-owned parcels, the structures had been removed and the lots cleared in order to eliminate unsafe conditions. Public ownership and maintenance of these parcels is thus paving the way for future redevelopment. However, 94% of the "Poor" condition buildings (376 parcels) remain privately owned. Private ownership of these dilapidated and vacant buildings that are dispersed throughout the neighborhood signifies the need for broad-scale redevelopment where public entities rehabilitation assistance for homeowners and business owners.

Below is a table outlining the different types of land owners in the Study Area. **See**Map 8 for a parcel-by-parcel breakdown of ownership between public entities,
non-profit organizations, private entities and rights-of-way.

Land Ownership	Number of Lots	Percent of Study Area Lots
Public*	409	10.8%
Institutional/Non- Profit**	93	2.5%
Private	3268	86.7%
TOTAL	3770	100%

^{*}Public ownership denotes the City of Camden, Camden Redevelopment Authority, City of Camden Housing Authority, Camden County (including the Camden County Improvement Authority and Camden County Municipal Utilities Authority) and NJ Transit.



IV. CRITERIA FOR DETERMINATION OF NEED FOR REDEVELOPMENT OR REHABILITATION

The Local Redevelopment and Housing Law (LRHL) lays out the criteria that an area must meet to qualify as an area in need of redevelopment or rehabilitation. If an area is found to be in need of redevelopment, a redevelopment plan will be prepared and broad powers will be given to the municipality to redevelop the area, including eminent domain. If an area is found to be in need of rehabilitation, the municipality shall have the same powers as in an area in need of redevelopment with the exception of eminent domain. The Study Area may be determined to be in need of redevelopment if, after investigation, notice and hearing, as provided within NJSA 40A:12A-6, the governing body concludes by resolution that within the study area, any of the following conditions are found:

- a. The generality of buildings are substandard, unsafe, unsanitary, dilapidated, or obsolescent, or possess any of such characteristics, or are so lacking in light, air or space, as to be conducive to unwholesome living or working conditions.
- b. The discontinuance of the use of buildings previously used for commercial, manufacturing, or industrial purposes; the abandonment of such buildings; or the same being allowed to fall into so great a state of disrepair as to be untenantable.
- c. Land that is owned by the municipality, the county, a local housing authority, redevelopment agency or redevelopment entity, or unimproved vacant land that

has remained so for a period of ten years prior to adoption of the resolution, and that by reason of its location, remoteness, lack of means of access to developed sections or portions of the municipality, or topography, or nature of the soil, is not likely to be developed through the instrumentality of private capital.

- d. Areas with buildings or improvements which, by reason of dilapidation, obsolescence, overcrowding, faulty arrangement or design, lack of ventilation, light and sanitary facilities, excessive land coverage, deleterious land use or obsolete layout, or any combination of these or other factors, are detrimental to the safety, health, morals, or welfare of the community.
- e. A growing lack or total lack of proper utilization of areas caused by the condition of the title, diverse ownership of the real property therein or other conditions, resulting in a stagnant or not fully productive condition of land potentially useful and valuable for contributing to and serving the public health, safety and welfare.
- f. Areas, in excess of five contiguous acres, whereon buildings or improvements have been destroyed, consumed by fire, demolished or altered by the action of storm, fire, cyclone, tornado, earthquake or other casualty in such a way that the aggregate assessed value of the area has been materially depreciated.
- g. In any municipality in which an enterprise zone has been designated pursuant to the "New Jersey Urban Enterprise Zones Act," P.L. 1983, c.303 (C.52:27H-60 et seg.) the execution of the actions prescribed in that act for the adoption by the

municipality and approval by the New Jersey Urban Enterprise Zone Authority of the zone development plan for the area of the enterprise zone shall be considered sufficient for the determination that the area is in need of redevelopment pursuant to sections 5 and 6 of P.L. 1992, c.79 (C.40A: 12A-5 and 40A: 12A-6) for the purpose of granting tax exemptions within the enterprise zone district pursuant to the provisions of P.L. 1991, c.431. (C.40A:20-I et seq.) or the adoption of a tax abatement and exemption ordinance pursuant to the provisions of P.L. 1992, c.441 (C.40A:21-1 et seq.). The municipality shall not utilize any other redevelopment powers within the urban enterprise zone unless the municipal governing body and planning board have also taken the actions and fulfilled the requirements prescribed in P.L. 1992, c.79 (C.40A: 12A-1 et seq.) for determining that the area is in need of redevelopment or an area in need of rehabilitation and the municipal governing body has adopted a redevelopment plan ordinance including the area of the enterprise zone.

h. The designation of the delineated area is consistent with New Jersey Smart Growth planning principles adopted pursuant to law or regulation.



The Study Area may be determined to be in need of **rehabilitation** if, after investigation, notice and hearing, as provided within NJSA 40A:12A-14, the governing body concludes by resolution that within the Study Area, any of the following conditions are found:

- a. (1) A significant portion of the structures therein are in a deteriorated or substandard condition and there is a continuing pattern of vacancy, abandonment or underutilization of properties in the area, with a persistent arrearage of property tax payments thereon, or (2) More than half of the housing stock in the delineated area is at least 50 years old, or a majority of the water and sewer infrastructure in the delineated area is at least 50 years old and is in need of repair or substantial maintenance; and, (3) A program of rehabilitation, as defined in section 3 of P.L. 1992, c. 79 (C.40A:12A-3), may be expected to prevent further deterioration and promote the overall development of the community. Where warranted by consideration of the overall conditions and requirements of the community, a finding of need for rehabilitation may extend to the entire area of a municipality.
- b. A delineated area shall be deemed to have been determined to be an area in need of rehabilitation in accordance with the provisions of this act if it has heretofore been determined to be an area in need of rehabilitation pursuant to P.L. 1975, c.104, P.L. 1977, c.12 or P.L. 1979, c.233.



V. ANALYSIS

A. Area in Need of Rehabilitation

An analysis of the collected data, as well as field observations documented that the Cramer Hill Study Area manifests numerous signs of deterioration and disinvestment. However, it was also apparent that Cramer Hill is one of the least blighted and most resilient neighborhoods in the City of Camden, and many of its parcels remain physically sound. Therefore, the majority of the Cramer Hill neighborhood (125 blocks) is recommended to be an Area in Need of Rehabilitation pursuant to the "Local Redevelopment and Housing Law" (NJSA 40A:12A-14). These 125 blocks consist of residential blocks and park space and are all located within the interior portion of the Cramer Hill Study Area. These blocks, while containing a significant number of vacant lots and dilapidated homes, did not manifest blight to the extent of the remaining 51 blocks that are designated as an Area in Redevelopment later in this document.

Subsection 1 requires that "a significant portion of the structures therein are in a deteriorated substandard condition and there is a continuing pattern of vacancy, abandonment or underutilization of properties in the area." As previously stated, approximately fifteen percent (15%) of the buildings found in the Study Area are in "poor" condition, which includes substandard and deteriorated, yet habitable, structures as well as vacant, boarded up buildings that are not fit for residence. A total of twenty-nine percent (29%) of all parcels in the Study Area are vacant lots.

Taken together, these statistics show a widespread pattern of dilapidation, vacancy, abandonment and underutilization throughout the Study Area.

Subsection 2 states that an area is in need of rehabilitation if "more than half of the housing stock in the delineated area is at least 50 years old, or a majority of the water and sewer infrastructure in the delineated area is at least 50 years old and is in need of repair or substantial maintenance." A majority of the housing stock and the sewer systems meet this standard. As previously stated, the City of Camden saw its greatest growth between 1870 and 1920, coinciding with the rise of industry in the area, including the Cramer Hill neighborhood. The vast majority of housing in the area is comprised of small row houses and townhouses constructed during the late 19th and early 20th century, and the infrastructure to support this population growth was also constructed during this time frame. As noted in the 2002 City of Camden Master Plan, 70% of the housing stock in the City was built prior to 1950. Thus, the vast majority of the housing stock and water and sewer infrastructure in this area is at least 50 years old.

Subsection 3 states that an area is in need of rehabilitation if "a program of rehabilitation may be expected to prevent further deterioration and promote the overall development of the community." For the reasons stated above, it is clear that municipal action is necessary to promote stabilization and growth in the Cramer Hill Study Area, and would be expected to prevent further deterioration and promote the overall development of the community. These 125 blocks are in need of a comprehensive rehabilitation strategy to preserve their assets and improve areas

which have suffered from community disinvestment. To be successful, this effort must also be complemented by a comprehensive redevelopment process.

B. Area in Need of Redevelopment

In order to effect successful, long-term rehabilitation of the 111 blocks recommended as an Area in Need of Rehabilitation, this effort must be coupled with a comprehensive redevelopment of the most blighted and deteriorated blocks within the Study Area. These remaining 52 blocks, which will be addressed in the following section, contain the highest rates of land vacancy, building vacancy, dilapidated buildings and deleterious and obsolete land uses. It is apparent that these blocks are already having a pointed effect on the residential portion of the Cramer Hill neighborhood, as the poorest condition residential blocks are located along the periphery of the neighborhood, adjacent to these blighted areas. If these 52 deteriorated blocks are left in their current state, there is a strong possibility that blocks now designated as an Area in Need of Rehabilitation will continue to decline.

An analysis of the collected data, as well as field observations, indicate that fifty-two (52) blocks of the Cramer Hill Study Area qualify as an Area in Need of Redevelopment pursuant to the "Local Redevelopment and Housing Law" (NJSA 40A:12A-1 et.seq.): A lot-by-lot analysis of the Study Area revealed that a significant majority (approximately 70%) of the lots in each of the 52 blocks met one or more of the area in need of redevelopment criteria as set forth by the "Local Redevelopment and Housing Law" (NJSA 40A: 12A-1 et seq.). These blocks, containing high levels

of dilapidated housing, vacant lands, obsolete and deleterious land uses and other forms of underutilization were deemed in need of a comprehensive redevelopment strategy. These 52 blocks constitute approximately twenty-three percent (31%) of the entire Study Area of 163 blocks. These 52 blocks are designated as the Cramer Hill Area in Need of Redevelopment pursuant to the "Local Redevelopment and Housing Law" (NJSA 40A:12A-1 et.seq.), as listed below:

807, 808, 809, 809.01, 810, 811, 812, 813, 814, 815, 816, 817, 818, 820, 821, 831, 833, 836, 837, 838, 839, 843, 844, 845, 847, 849, 861, 865, 867, 868, 872, 873, 881, 882, 883, 884, 885, 886, 887, 888, 890, 891, 892, 893, 896, 897, 898, 949, 953, 967, 968 and 969.

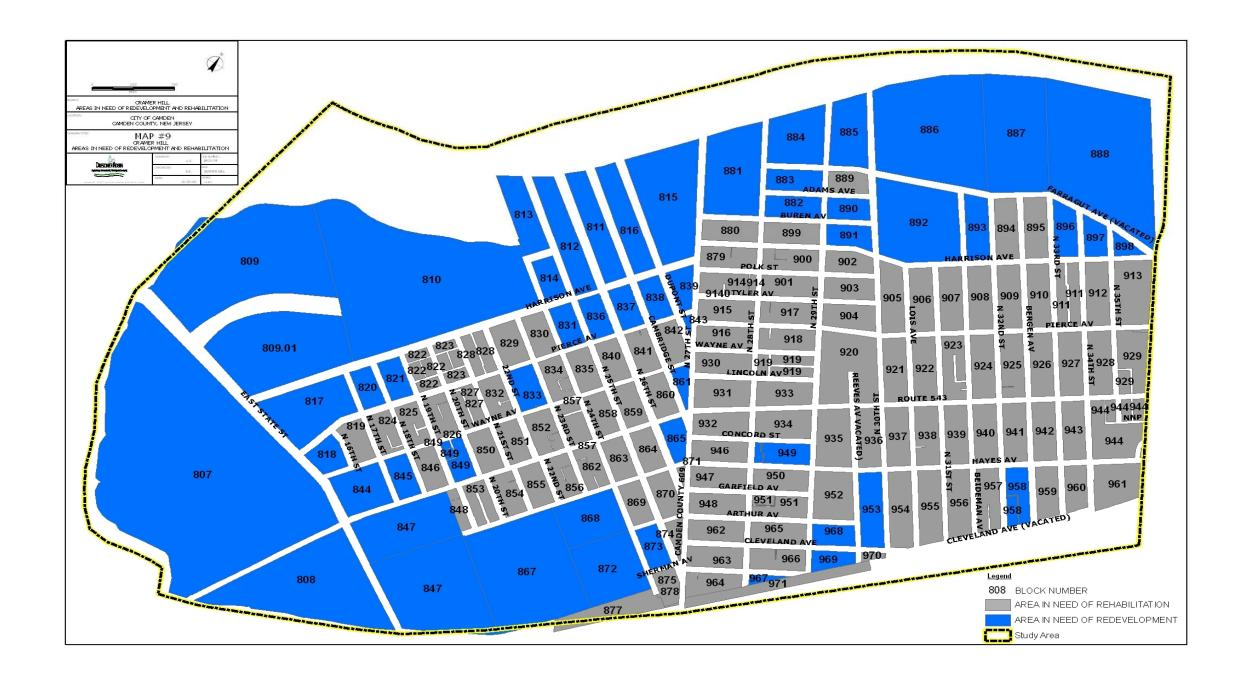
These 52 blocks form a semi-contiguous area that lines the perimeter of the Cramer Hill neighborhood and includes a handful of blocks in the interior residential portion o the neighborhood. The main swath of redevelopment blocks is located along the Back Channel and Cooper River to the west and south and along the New Jersey Transit / Conrail right-of-way. The interior residential blocks are located near the periphery of the neighborhood, adjacent to either the vacant, untended waterfront properties to the west or the industrial blocks to the south. Those blocks that are located within the interior of the neighborhood often contain additional factors which have caused them to be more susceptible to blight and underutilization, namely irregular shapes (the triangular-shaped blocks located at the center of the neighborhood along North 27th Street) and adjacency to Von Neida Park, where many lots near the park remain vacant.



Generally, the potential Redevelopment Area can be broken into three geographic sections. The first is the waterfront area located along the Back Channel and Cooper River, the second is located adjacent to the rail corridor, and the third consists of blocks located within the residential neighborhood. The majority of blocks in the waterfront areas and along the right-of-way are vacant, industrial and/or publicly owned. Those remaining are residential blocks located at the perimeter of the neighborhood that contain privately- and publicly-owned vacant lots and dilapidated and/or abandoned homes. Eighteen (18) of these blocks (807, 809, 809.01, 810, 811, 812, 813, 814, 815, 816, 881, 883, 884, 885, 886, 887, 888 and 892) form a contiguous area that covers the western and southern borders of the Cramer Hill

neighborhood along the waterfronts of both the Back Channel and Cooper River. Many of these 18 blocks contain large lots, with few or no lot subdivisions. Most lots are vacant and/or publicly owned, and those which are not vacant contain industrial uses. These blocks currently inhabit the I-1Industrial and M-R Manufacturing-Residential districts. Additionally, four of these blocks (885, 886, 887 and 892) fall within the CV-2 Conservation Overlay district. The future land uses planned for this waterfront area by the City of Camden 2002 Master Plan are Parks and Recreation & Open Space, Residential, Mixed Development, Commercial/Open Space and Light Industrial.

Eight additional blocks (808, 817, 818, 844, 847, 867, 868 and 872) are located in the I-1 Industrial zone to the west and the I-2 Industrial zones along the rail corridor right-of-way to the south. These lots contain a variety of vacant, formerly industrial lands and dilapidated industrial buildings. Finally, 26 blocks (820, 821, 831, 833, 836, 837, 838, 839, 843, 845, 849, 861, 865, 873, 882, 890, 891, 896, 893, 897, 898, 949, 953, 967, 968 and 969) are located in the R-1-A Residential district in the interior of the Cramer Hill neighborhood. A number of these blocks border the formerly industrial and vacant waterfront area to the west and northwest, and some of these are vacant and unimproved, despite their residential designation. All of these blocks are located on or near the perimeter of the residential district. These blocks contain many dilapidated and abandoned residential buildings as well as scattered vacant lots. It is apparent that the formerly vacant and industrial blocks adjacent to these blocks are having a detrimental, blighting influence upon this area. **Map 9 displays the blocks contained in the Redevelopment and Rehabilitation Areas.**



C. Area-wide Analysis

As described in Section III (Criteria for Determination of Need of Redevelopment) numerous criteria of the Local Redevelopment and Housing Law (LRHL) pertain to areas, not just individual parcels. In addition to meeting Area in Need of Redevelopment criteria as set forth by the "Local Redevelopment and Housing Law" (NJSA 40A: 12A-1 et seq.) on an individual block basis, the entire Cramer Hill Area in Need of Redevelopment meets criteria "a," "b," "c," "d," "e" and "g" on an area-wide basis. Following is a description of these six criteria as they apply to the Area in Need of Redevelopment. Additionally, each criterion is applied individually in the subsequent Block by Block Analysis.

Criteria "a" applies to areas where the generality of buildings are substandard, unsafe, unsanitary, dilapidated, or obsolescent, or possess any of such characteristics, or are so lacking in light, air or space, as to be conducive to unwholesome living or working conditions. Some of the factors that contribute to a conclusion that a property meets the "a" criteria include: visible structural damage caused by water or lack of maintenance, broken windows, rotting wood elements on the façade, the abandonment of a residential property, general dilapidation of the façade of a building and buildings that have been boarded up by the Department of Public Works, many of which no longer had utility service or meters. Clearly boarded up houses, homes missing windows and homes without utilities are not habitable and are conducive to unwholesome living conditions. A detailed description of the methodology and descriptive evaluation of buildings conditions in the Study Area can be found in Section III.

In addition to being unsafe, unsanitary, dilapidated, substandard and obsolescent for their inhabitants, these buildings (particularly those which are vacant) pose a threat to nearby occupied residences as well. Vacant and dilapidated buildings can harbor vermin, induce vandalism, constitute a physical hazard, create an unattractive setting, are prone to fire and further decay, and provide a venue for drug usage and other criminal activity. A total of 9% of the lots in the Cramer Hill Redevelopment Area meet criterion "a" due to the fact that they contain "Poor" condition buildings in a state of extreme dilapidation conducive to unwholesome living or working conditions.

Criterion "b" refers to lots where the discontinuance of the use of buildings previously used for commercial, manufacturing, or industrial purposes; the abandonment of such buildings; or the same being allowed to fall into so great a state of disrepair as to be untenantable. Factors that contribute to a conclusion that a property meets the "b" criterion include: boarded up storefronts, abandoned industrial bays and all conditions that fulfill any of the "a" criterion as it pertains to former commercial, manufacturing or industrial purposes. These unutilized, poor condition and abandoned industrial properties represent parcels that are untenantable and therefore meet the "b" criterion. There are a number of former industrial and commercial sites in Cramer Hill, as well as many dilapidated industrial and commercial buildings, some of which are also vacant and abandoned. A total of 3% of the lots in the Cramer Hill Redevelopment Area meet criterion "b" due to the fact that they contain industrial or commercial facilities that are in "Poor" condition and are either abandoned or have been allowed to fall into so great a state of disrepair as

to be untenantable. Requests have been made to the City of Camden Building Department to determine if any violations are present. No information has been received as of this date. Upon receipt, this information will be incorporated into the report.

Criterion "c" refers to "Land that is owned by the municipality, the county, a local housing authority, redevelopment agency or redevelopment entity, or unimproved vacant land that has remained so for a period of ten years prior to adoption of the resolution, and that by reason of its location, remoteness, lack of means of access to developed sections or portions of the municipality, or topography, or nature of the soil, is not likely to be developed through the instrumentality of private capital." The Cramer Hill Redevelopment Area contains a number of publicly-owned and vacant lands, particularly in the large blocks along the Back Channel and Cooper River waterfronts. 28 out of the 52 blocks designated for redevelopment contain vacant lots and 23 out of the 52 blocks contain parcels owned by the City of Camden, Camden County or the Camden Redevelopment Agency. Specifically, a total of 61% of the lots located in the Redevelopment Area are vacant, and 33% of these vacant lots are owned by a public entity.

In addition to public ownership and vacancy, the Area in Need of Redevelopment meets criterion "c" in that its location, in a remote area with limited access to developed portions of the municipality, its topographic difficulties represented due to location within the floodplain and its identity as a distressed and disinvested urban neighborhood limit the possibility for redevelopment via private capital. First, a

number of the redevelopment blocks located directly along the Back Channel and Cooper River are detached from the Cramer Hill neighborhood and cannot be accessed at all via public streets. Specifically, waterfront blocks 813, 884, 885 and 886 have absolutely no public access routes. Additionally, blocks 809.01, 809, 810, 811, 812, 814, 815, 816, 883, 887, 888, 889 and 892, which are also located in the waterfront portion of Cramer Hill, have public access routes along only one of the block boundary lines, and thus many contain lots that cannot be reached via any public access route. The remoteness and lack of access to the adjacent developed neighborhood is one factor discouraging private investment in the development of these tracts along the Back Channel and Cooper River waterfronts. This is particularly significant in light of New Jersey's statewide policy to provide public access to waterfront areas as well as the City of Camden's view that waterfront usage for recreation and tourism is essential to citywide revitalization, as stated in the 2002 Master Plan.

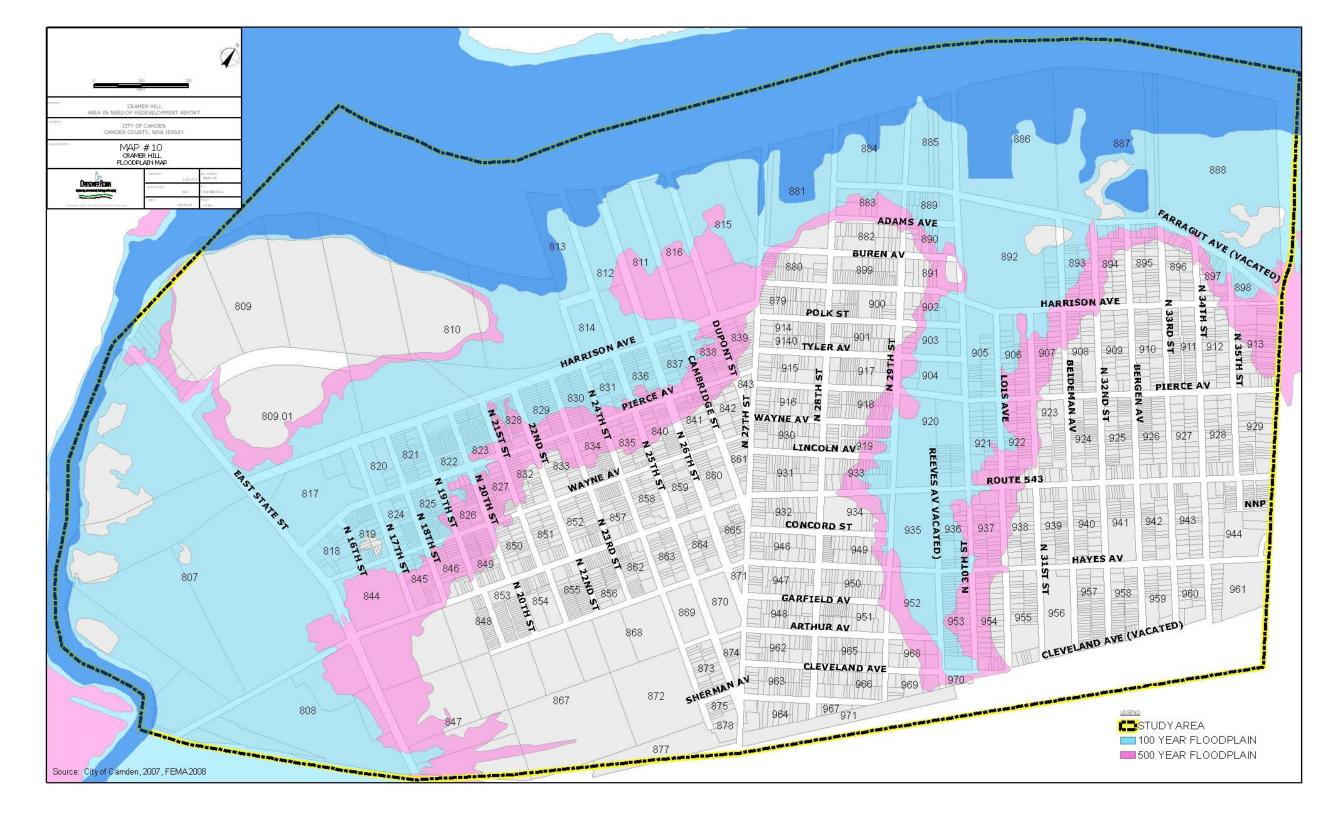
Secondly, the majority of blocks in the Redevelopment Area are contained partially or entirely by the 100 year flood plain. 32 out of 52 blocks are located completely or partially within both the 100 year floodplain and the 500 year floodplain. One block, 891, only falls partially within the 500 year floodplain. Five blocks (867, 868, 869, 872 and 896) are not located within either the 100 year or 500 year floodplain. The fact that the majority of the Area is located within the floodplain constitutes a topographical difficulty that prevents private development as described within criterion "c." Map 10 displays the 100 year and 500 year floodplains.

Finally, these waterfront lots and all of those contained in the Cramer Hill neighborhood have disproportionately low prospects for redevelopment via private capital due to their location in a distressed urban neighborhood. The state of community distress in Cramer Hill is evidenced by the high quantity of vacant lands 28.9% of parcels in the neighborhood are vacant); "poor" condition buildings (14.6% of buildings are in poor condition) and abandoned buildings (5% of buildings are abandoned). Despite the fact that Cramer Hill has proven more resilient than other neighborhoods of Camden, it nonetheless contains many signs of a distressed urban area suffering from disinvestment and abandonment requiring public intervention to enable the redevelopment of its most blighted blocks.

In addition to these local statistics, Cramer Hill suffers from citywide circumstances that discourage private development throughout City of Camden. Camden exhibits a low home ownership rate (46% in 2000 compared to the national and state rates of 66%), indicating community instability. The median value of owner-occupied homes in the City of Camden in 2000 was only \$40,700, compared to the state median of \$170,800 and the national median of \$119,600. The median household income in 1999 was only \$23,421, which was 42% of the state median and 53% of the national median. Additionally, 36% of Camden's population lived below the poverty line in 1999, compared to 8.5% in the state of New Jersey and 12.7% nationwide. (U.S. Census 1999 and 2000) In addition, Camden has witnessed high crime rates in recent years. In 2003, the murder rate in the City of Camden was 6.69 times the national rate, total violent crime was 4.02 times the national rate and property crime was 1.49 times the national rate (2003 FBI Report of Offenses Known to Law

Enforcement). These statistics illustrating high vacancy rates, deteriorated housing stock, low household incomes, high crime rates, low owner occupancy rates and low home values depict Cramer Hill as a distressed urban neighborhood, where private interests are unlikely to invest. Rather, a comprehensive redevelopment mechanism is recommended to encourage and enable the revitalization of these 52 least accessible and most blighted blocks. In terms of marketing these publicly owned vacant lots. The City of Camden is generally not in the business to market individual lots, however, the redevelopment process and the creation of a redevelopment plan will in effect be the marketing for this area.

Criterion "d" pertains to "Areas with buildings or improvements which, by reason of dilapidation, obsolescence, overcrowding, faulty arrangement or design, lack of ventilation, light and sanitary facilities, excessive land coverage, deleterious land use or obsolete layout, or any combination of these or other factors, are detrimental to the safety, health, morals, or welfare of the community." The Redevelopment Area meets criterion "d" due to the fact that there are obsolete and deleterious land uses represented within the blocks that result in specific and general threats to the safety, health and welfare of the community. These land uses (which include vacancy, industrial uses and dilapidated residential buildings) cause direct harm to the community by contributing a "blighting" force upon adjacent parcels, preventing public access to the waterfront and/or generally hindering the possibility for a comprehensive revitalization strategy.



To begin, a number of these 52 blocks are active industrial uses. While many meet the current zoning, being located in areas designated I-1 or I-2 Industrial, they are nonetheless obsolete uses that contribute to a detrimental pattern of land use that is not conducive to a healthy community. The current zoning dates from 1978 and the neighborhood, as well as acceptable limits of proximity between residential and industrial uses, has changed significantly since then. While residential and industrial uses were once tied together due to a necessity for proximate workforce housing, this is no longer the case. In addition, Camden's industrial sector has greatly declined since its height in the 1950s. Today, these industrial uses clearly reduce the quality of life in the community, as evidenced by the fact that the most blighted residential blocks are located near industrial areas. Furthermore, many of these industrial uses prevent public access to waterfront land, and in general inhabit land that could otherwise be redeveloped to improve, rather than harm, the local community.

The City of Camden clearly recognizes the fact that these industrial blocks are obsolete and deleterious uses, as the future Land Use Plan for the Cramer Hill neighborhood as depicted in the 2002 City of Camden Master Plan recommends almost entirely new uses for this portion of the neighborhood. Those blocks along the Back Channel and Cooper River, which are currently zoned I-1 Industrial and Manufacturing / Residential are designated as Mixed-Use Corridor, Medium-Density Residential and Community Facilities and Parks and Recreation & Open Space in the future, with a portion of waterfront land maintained as Light Industrial. Hence, nearly all of the blocks along the Back Channel that are vacant lots or industrial

parcels are obsolescent land uses due to inconsistency with the Camden Master Plan.

Currently, only seven blocks along the Cooper River and the Back Channel in Cramer Hill continue to possess industrial facilities. The remaining 11 blocks are completely vacant, with the exception of one block that contains multi-family housing developments. This fact in itself illustrates the changing character of waterfront land. In order to encourage a comprehensive redevelopment effort along the waterfront, it is essential that all industrial uses be removed and that land is available for future uses that will benefit, rather than harm, the community. The New Jersey State Development and Redevelopment Plan (2001) likewise emphasizes this notion, instructing that industrial uses be demolished or relocated where "redevelopment opportunities may be increased by land assembly." Thus, even those blocks that fall under the "Light Industrial" designation in the future Land Use Plan by the City of Camden must be addressed in order to effectuate a comprehensive redevelopment effort that will optimize the opportunity for community revitalization in Cramer Hill.

Additionally, all blocks lining the waterfront and those adjacent vacant and industrial parcels are obsolete and deleterious land uses in that in their present state as vacant or industrial lands, they are preventing public access to waterfront areas. Some of these blocks do not even contain public roads, creating a situation which not only limits public access and discourages private investment but endangers community safety and health due to the potential emergencies of fire or natural disaster and the inability to combat such emergencies effectively due to the lack of adequate access.

These situations constitute an obsolete layout, which further qualifies the area for criterion "d." Specifically, waterfront blocks 813, 884, 885 and 886 have absolutely no public access routes. Additionally, blocks 809.01, 809, 810, 811, 812, 814, 815, 816, 883, 887, 888, 889 and 892, which are also located in the waterfront portion of Cramer Hill, have public access routes along only one of the block boundary lines, and many contain lots that cannot be reached via any public access route. These are clear examples of obsolete layout and land use patterns that pose a threat to the larger community as well as hinder private development.

The New Jersey State Plan clearly lists as a goal, in Policy 12, Coastal / Waterfront Access: "Maintain and improve public access to coastal and waterfront areas of recreational, aesthetic, cultural or ecological value." The City of Camden 2002 Master Plan also prioritizes waterfront revitalizations as a key element in its vision of citywide prosperity, and notes that "recreation, open space and public access to the waterfront" are included in the future plans for Cramer Hill. These initiatives reinforce the sentiment that waterfront lands are valuable and limited, and should be developed for recreation and other uses beneficial to the public. Under this rationale, all industrial and vacant lands in the waterfront areas along the Back Channel and Cooper River constitute obsolete and deleterious uses and are detrimental to the public welfare.

Finally, these industrial and vacant lots along the two rivers, the rail corridors and the perimeter of the Cramer Hill residential neighborhood are deleterious in that their presence appears to be inducing deterioration of the adjacent residential blocks. As

is evident in this block-by-block analysis of the Redevelopment Area, all of the residential blocks identified as being in need of redevelopment are located on the periphery of the neighborhood, adjacent to either the vacant or industrial blocks noted herein. These residential blocks have the highest percentages of undeveloped lands and poor condition buildings, with greater than 70% of their lots meeting redevelopment criteria. This phenomenon illustrates how these vacant and industrial uses are a blighting factor acting like a "cancer" spreading to nearby residential lots, evidently encouraging home abandonment and discouraging investment. In this sense, all of the blocks identified in the Cramer Hill Redevelopment Area constitute deleterious land uses that are detrimental to the safety, health, morals, or welfare of the community.



In sum, the blocks that form the Cramer Hill Redevelopment Area all contain obsolescent and/or deleterious land uses that are detrimental to the safety, health, morals, or welfare of the community. Some are inconsistent with future land uses designated by the 2002 Land Use Master Plan, others restrict access to the waterfronts of the Back Channel and Cooper River and all are shown to act as a detrimental force inducing blighted conditions within the residential neighborhood of Cramer Hill. Additionally, the Redevelopment Area meets criterion "e." In order to meet criterion "e," a determination of underutilization caused by the condition of title, diverse ownership of the real property therein or other conditions must be met. After establishing underutilization, it is necessary to provide evidence that due to these conditions a stagnant or not fully productive condition of land potentially useful and valuable for contributing to and serving the public health, safety and welfare has occurred. Stagnation is defined as "characterized by a lack of development, advancement or progressive movement" by the Random House Unabridged Dictionary, 2006.

The blocks within the recommended Cramer Hill Redevelopment Area manifest underutilization due to the fact that 61% of the parcels within the Redevelopment Area are vacant, and 10% of buildings in the Redevelopment Area are vacant. Vacant properties and vacant buildings are clear examples of land that is not serving its highest, most productive potential use and furthermore is not serving *any* productive use. It is evident that these vacant properties are found to meet the criteria due to the fact that they represent a stagnant and not fully productive condition of the Redevelopment Area. The recent Gallenthin case found that property

cannot be redeveloped based solely on the fact that the owners are "not optimizing use of the property." With this understanding, it should be noted that vacant lands located along the Back Channel and Cooper River waterfront areas and throughout the residential and industrial portions of the Cramer Hill neighborhood represent, in fact, *a complete lack of use* since these lands are entirely undeveloped and serve no productive use. Thus, there is no discussion as to whether or not this is the optimal use, since essentially vacant lands contain no use at all.

These waterfront properties in particular are extremely valuable from an aesthetic and environmental perspective and there are numerous potentially productive uses that would be preferable to their current state of abandonment, which provides no benefits to the surrounding community. Despite this fact, many have remained undeveloped over long periods of time, dating back as far as the decline of the original manufacturing operations in these areas that began in the 1950s. The fact that these parcels have remained vacant in spite of their potential to provide recreational, commercial, ecological and tourism uses is a sign of deeply-rooted stagnancy. The underutilization (based on a complete lack of utilization) and stagnancy found on these redevelopment blocks is a result of diverse ownership, burdensome conditions of title and conditions such as poverty, physical blight and a history of disinvestment in the community which has resulted in a lack of private investment in the area.

These 52 redevelopment blocks, which contain 336 parcels, are owned by 126 different individuals and entities, clearly demonstrating diverse ownership and a

significant hindrance to the assembly of properties into suitable development parcels. 13 of the 52 Redevelopment Area blocks contain or consist of contaminated sites or known brownfield sites due to prior or present industrial operations. This adds a burdensome condition to the title in that such lands must be properly assessed and mitigated in order for future development, in particular residential uses, to be established. The contaminated status of the land is a difficulty that hinders private investment and development. The stagnant and unproductive condition of these properties has led to a growing lack of proper utilization throughout the Study Area, representing a growing cancer spreading through the community. As mentioned earlier, the residential blocks in Cramer Hill that have exhibited the highest rates of vacancies and poor condition buildings are those located adjacent to the vacant and industrial lands forming the perimeter of the neighborhood. The underutilization of these lands is working as blighting force, contributing to the deterioration of the Cramer Hill residential blocks located in the neighborhood interior.

Additionally, these blocks suffer from the condition of being located in a distressed urban neighborhood that faces significant barriers to private investment and revitalization. As previously outlined in respect to criterion "c," the Cramer Hill neighborhood and the City of Camden itself exhibit a number of symptoms of physical blight and deterioration, as well as challenging socioeconomic conditions, such as high poverty rates, low home ownership rates, high crime rates and low household incomes. In some cases, these blocks do not even contain public access routes, illustrating the effects of long-term disinvestment. These factors all serve to prevent private investment and redevelopment in the neighborhood. These

conditions, and their role in preventing private investment, contribute greatly to the underutilization and stagnancy which these blocks have experienced.



All of these redevelopment blocks, which exhibit stagnancy and underutilization as a result of the conditions outlined above, could potentially serve the greater good for the Cramer Hill neighborhood. In the case of the residential blocks, these vacant parcels could provide infill housing, a strong need in a community such as Camden, where, according to the 2002 Master Plan, 70% of housing was built prior to 1950. Any productive use of vacant parcels, including public open space, will serve to improve the social fabric of the community while removing the threat of untended vacant lands which provide a venue for criminal activity, reduce property values and instigate further dilapidation of adjacent parcels. On the other hand, the underutilized waterfront properties are extremely valuable community assets, as acknowledged by the City of Camden, the State of New Jersey and many other communities across the nation. In Cramer Hill in particular, waterfront lands pose a natural transition to parks and open space, and could easily be linked with the adjacent Von Neida Park to create a broad greenway, providing ecological, health and social benefits to the community. Through a process of comprehensive redevelopment, each of these 52 underutilized blocks has the potential to provide housing, commercial development or public open space to contribute to the health, safety and welfare of the neighborhood and the City at large.

In sum, criterion "e" is applicable to the Cramer Hill Redevelopment Area since its lands suffer from underutilization as illustrated by its high numbers of vacant lands and vacant buildings. It is apparent that these blocks represent a stagnancy, in that no new development has taken place in the area and has allowed them to remain as vacant and undeveloped. This underutilization is a result of diverse ownership in the

Redevelopment Area, environmental contamination which represents a burdensome condition of title and other conditions such as the deteriorated and disinvested state of the surrounding community. As detailed in respect to criterion "c," Camden is a declining city that has struggled under the burden of high poverty rates, low per capita incomes, low home ownership rates and deteriorated housing stock and infrastructure. This communitywide deterioration clearly inhibits private investment and development in the Redevelopment Area and thus prevents these blocks from contributing a full and productive use to the community and the City as infill development, open space or public waterfront access opportunities.

The entire area is within an Urban Enterprise Zone (UEZ) and therefore meets the Local Redevelopment and Housing Law (LRHL) Area in Need of Redevelopment "g" criteria. The *Local Redevelopment and Housing Law, (C.40A: 12A-3)*, herein referred to as Section 3, speaks to the ability to include certain parcels in a redevelopment area that are not detrimental to the public health, safety or welfare of the region but the inclusion of which, with or without change in their condition, is necessary for the effective redevelopment of the area in which they are a part. This refers to those blocks that either do not meet any of the redevelopment criteria or contain a number of parcels that meet the redevelopment criteria at a rate lower than the 70% standard used for block-wide designation. While these blocks or the parcels within them may not contain sufficient redevelopment criteria, they are nonetheless critical to the success of the Cramer Hill redevelopment efforts. They are included in order to create an appropriately shaped, contiguous Redevelopment Area and thus

effectuate comprehensive redevelopment. Their conclusion is not detrimental to the public health, safety or welfare.

D. Block by Block Analysis

Individually, these 52 blocks contain parcels and areas that meet criteria "a," "b," "c," "d," "e", "g" and Section 3. Below are brief descriptions of the blocks designated as an Area in Need of Redevelopment. These descriptions are divided into three major categories of blocks found in the Redevelopment Area: industrial waterfront blocks, industrial blocks along the rail corridor and interior residential blocks.

Waterfront Portion of the Cramer Hill Redevelopment Area

These 17 blocks represent large lots of vacant or industrial lands along or adjacent to the Back Channel and Cooper River waterfronts. These blocks as a whole represent a contiguous waterfront area that is prime for redevelopment, meeting the intentions of both the City of Camden Master Plan, which prioritizes waterfront revitalization, and the State of New Jersey Redevelopment Plan, which emphasizes public access to coastal and waterfront areas. These blocks are all currently zoned Industrial and Manufacturing-Residential. However, the 2002 City of Camden Master Plan designates nearly all of these blocks as, non-industrial uses, including residential, mixed use and open space paving the way for new patterns of waterfront development that better serve the local community. On each block (except those designated under Section 3 as mentioned earlier), 70% or more of the lots within meet one or more redevelopment criteria.

Block 807

Block 807 is located along the Cooper River waterfront in the southern portion of the Cramer Hill neighborhood, and contains nine lots (1, 2.01, 2.02, 6, 6.01, 12, 12.01, 21 and 63). Its uses include a large multi-family public housing development as well as a privately owned housing development, industrial parcels and vacant lots. The block meets criterion "a" due to the poor, dilapidated and generally substandard condition of the industrial structure on Lot 6.01. The abandoned industrial structure on Lot 6.01 also serves to meet criterion "b," in that this industrial building is in extreme disrepair and has been deemed untenantable and boarded up by the City of Camden. Four lots (2.01, 2.02, 6.01 and 12.00) contain industrial buildings in poor and fair condition, and meet criteria "d" due the fact that they constitute obsolete land uses. The existence of industrial uses in close proximity to residential development is an obsolete use in that industrial facilities can create noise, truck traffic, pollution, noxious smells and other nuisances that significantly reduce the quality of life for adjacent residents. Furthermore, these industrial lots are inconsistent with the current zoning, which designates this entire block as R-2 Residential. The block borders the Cooper River, making it a valuable piece of waterfront property that can serve as a key asset in community revitalization, as noted by the City of Camden Master Plan.

Finally, this block meets criterion "e" due to the fact that it is an example of underutilization due to diverse ownership, burdensome condition of title and the physical decline and general disinvestment evident in the Cramer Hill neighborhood. These factors all result in a stagnancy or lack of development of this potentially

useful and valuable land. This stagnancy and underutilization thus detracts from this block's ability to contribute to public health, safety and welfare. The block is contains examples not only of underutilization, but a complete lack of utilization. Three lots (1.01, 21 and 63), constituting 30% of the block, are entirely vacant and have no productive use. Three different entities own these three lots, demonstrating diverse ownership and hindering property assembly. Three lots on the block (1.01, 2, 2.01) contain known contaminated sites and another portion of the block is a designated brownfield site, creating a particularly burdensome condition of title. It is further burdened by the conditions of economic disinvestment, physical deterioration and socioeconomic breakdown that exist in the surrounding community, as evidenced in blighted buildings and lands, high levels of poverty, low household incomes, high crime rates and low home ownership rates. These combine to inhibit private investment and result directly in a stagnancy of development and underutilization of the land. Due to its location on the waterfront, this block holds a valuable potential for residential, commercial or public uses. Its vacancy in light of these factors is a clear indicator of underutilization, stagnancy of development and the failure of this block to reach full potential as a productive waterfront site due to the conditions noted herein. As such, this block meets criterion "e." In sum, this block meets criteria "a," "b," "d" and "e."

Block 809

Block 809 is located along the Back Channel waterfront at the mouth of the Cooper River and contains 11 lots (7, 8, 9, 10, 11, 12, 13, 14, 15, 16 and 17). All of these lots are vacant and are owned by the Camden Redevelopment Agency or Camden County. This block meets criterion "c" due to the fact that it is publicly-owned vacant land that is located within a distressed urban neighborhood (evidenced by low property values, a low owner-occupancy rate, high vacancies, high crime, low household incomes and high poverty rates) which limits its possibility of development through the instrumentality of private capital. Additionally, this block meets criterion "e" due to the fact that it is an example of underutilization due to burdensome condition of title and other conditions such as the physical decline and general disinvestment evident in the Cramer Hill neighborhood. These factors all result in a stagnancy or lack of development of this potentially useful and valuable land. This stagnancy and underutilization thus detracts from this block's ability to contribute to public health, safety and welfare. The block is an example not only of underutilization, but a complete lack of utilization. All 11 of the lots on the block, constituting 100% of the block, are entirely vacant and have no productive use.

Additionally, all of the lots included on the block (7, 8, 9, 10, 11, 12, 13, 14, 15, 16 and 17) contain known contaminated sites and another portion of the block is a designated brownfield site, constituting a particularly burdensome condition of title. It is further burdened by the conditions of economic disinvestment, physical deterioration and socioeconomic breakdown that exist in the surrounding community, as evidenced in blighted buildings and lands, high levels of poverty, low household

incomes, high crime rates and low home ownership rates. These combine to inhibit private investment and result directly in a stagnancy of development and underutilization of the land. Due to its location on the waterfront, this block holds a valuable potential for residential, commercial or public uses. Its vacancy in light of these factors is a clear indicator of underutilization, stagnancy of development and the failure of this block to reach full potential as a productive waterfront site due to the conditions noted herein. As such, this block meets criterion "e." In sum, this block meets criteria "c" and "e."

Block 809.01

Block 809.01 is located in the southwestern portion of the Cramer Hill neighborhood between the residential neighborhood and the Back Channel waterfront. This block contains only one lot (Lot 18), which is vacant and owned by the Camden Redevelopment Agency. This block meets criterion "c" due to the fact that it is publicly-owned vacant land that is located within a distressed urban neighborhood (evidenced by low property values, a low owner-occupancy rate, high vacancies, high crime, low household incomes and high poverty rates) and contains limited public access routes, all of which limit its possibility of development through the instrumentality of private capital. Additionally, this block meets criterion "e" due to the fact that it is an example of underutilization due to burdensome condition of title and other conditions such as the physical decline and general disinvestment evident in the Cramer Hill neighborhood. These factors all result in a stagnancy or lack of development of this potentially useful and valuable land. This stagnancy and

underutilization thus detracts from this block's ability to contribute to public health, safety and welfare.

The block is an example not only of underutilization, but a complete lack of utilization. Lot 18, constituting 100% of the block, is entirely vacant and has no productive use. Additionally, the entire block is a designated brownfield site, constituting a particularly burdensome condition of title. It is further burdened by the conditions of economic disinvestment, physical deterioration and socioeconomic breakdown that exist in the surrounding community, as evidenced in blighted buildings and lands, high levels of poverty, low household incomes, high crime rates and low home ownership rates. These combine to inhibit private investment and result directly in a stagnancy of development and underutilization of the land. Due to its location on the waterfront, this block holds a valuable potential for residential, commercial or public uses. Its vacancy in light of these factors is a clear indicator of underutilization, stagnancy of development and the failure of this block to reach full potential as a productive waterfront site due to the conditions noted herein. As such, this block meets criterion "e." In sum, this block meets criteria "c" and "e."

Block 810

Block 810 is located along the Back Channel waterfront and contains five lots (4, 5, 6, 18 and 18.01). All of these lots are vacant and are owned by the Camden Redevelopment Agency. This block meets criterion "c" due to the fact that it is publicly-owned vacant land that is located within a distressed urban neighborhood (evidenced by low property values, a low owner-occupancy rate, high vacancies.

high crime, low household incomes and high poverty rates) and contains limited public access routes, all of which limit its possibility of development through the instrumentality of private capital. Additionally, this block meets criterion "e" due to the fact that it is an example of underutilization due to burdensome condition of title and other conditions such as the physical decline and general disinvestment evident in the Cramer Hill neighborhood. These factors all result in a stagnancy or lack of development of this potentially useful and valuable land. This stagnancy and underutilization thus detracts from this block's ability to contribute to public health, safety and welfare.

The block is an example not only of underutilization, but a complete lack of utilization. All 5 of the lots on the block, constituting 100% of the block, are entirely vacant and have no productive use. Additionally, the four out of the five lots on the block (4, 5, 6 and 18.01) are designated brownfield sites, constituting a particularly burdensome condition of title. It is further burdened by the conditions of economic disinvestment, physical deterioration and socioeconomic breakdown that exist in the surrounding community, as evidenced in blighted buildings and lands, high levels of poverty, low household incomes, high crime rates and low home ownership rates. These combine to inhibit private investment and result directly in a stagnancy of development and underutilization of the land. Due to its location on the waterfront, this block holds a valuable potential for residential, commercial or public uses. Its vacancy in light of these factors is a clear indicator of underutilization, stagnancy of development and the failure of this block to reach full potential as a productive

waterfront site due to the conditions noted herein. As such, this block meets criterion "e." In sum, this block meets criteria "c," "d" and "e."

Block 811, 812 and 816

These three blocks form a contiguous area on the Back Channel waterfront and are all owned by Riverfront Recycling, a Class B recycling facility and light industrial use in fair condition. Each of these blocks consists of only one lot (Block 811, Lot 8; Block 812, Lot 3 and Block 816, lot 2) and share a number of characteristics and thus have been grouped together. These blocks meet criterion "d" due to the fact that they contain industrial facilities and as such constitute obsolete land uses. While the industrial operations are a functional land use on this site, these industrial uses are nonetheless incompatible with the City of Camden's future visions for this waterfront area as well as detrimental in that they induce blight and reduce the quality of life in the adjacent residential neighborhood. This detrimental effect is apparent in many of the residential blocks that adjoin this waterfront industrial strip that manifest significant signs of blight and as such have been included in the Redevelopment Area. This incompatibility and detriment implicitly make these industrial operations obsolete uses.

This combined property borders the Back Channel, making it a valuable piece of waterfront property that can serve as a key asset in community revitalization, as noted by the City of Camden Master Plan. As such, the industrial use of the property in essence restricts public access to the waterfront (as prioritized by the City of Camden and State of New Jersey). Furthermore, the existence of industrial uses in

close proximity to residential development, which is located adjacent to these blocks, is an obsolete land use approach in that industrial facilities can create noise, truck traffic, pollution, noxious smells and other nuisances that significantly reduce the quality of life for nearby residents. This block was zoned Industrial (I-1) by the Camden Zoning Ordinance, which was last updated in 1978, making it outdated and minimizing its relevance to present-day development patterns. Additionally, in the City of Camden Land Use Plan of 2002, this block is designated as Medium Density Residential, illustrating that the City envisions new non-industrial development in this area that can better serve the community and protect the quality of the residential neighborhood. In total, the industrial uses located on this block represent obsolete land uses due to the fact that they pose a nuisance as well as a blighting force on adjacent residences and they are incongruent with the patterns of future development for the area, as envisioned by the City of Camden.

In addition to being an obsolete use on waterfront land, the operations of Riverfront Recycling are encroaching upon Lots 7 and 9 of Block 815, both of which are owned by the City of Camden. Furthermore, Riverfront Recycling has accrued a number of violations for unlawful operations and environmental contamination and has recently even lost its license as a recycling facility (See Section VI Neighborhood Disinvestment and Community Distress). Due to these combined factors of being an obsolete land use, restricting public access to the waterfront and being an unlawful operation, it is clear that the industrial uses on these blocks represent a detriment to the safety, morals, health and welfare of the community, thereby meeting the conditions of criterion "d." Additionally, these blocks are included in the

Redevelopment Area pursuant to Section 3, in that each one is a key plot of land located within the large grouping of waterfront properties along the Back Channel and Cooper River which are otherwise included within the Cramer Hill Redevelopment Area. This strip of waterfront land has been designated by the City of Camden for future uses of Residential, Commercial / Open Space, Mixed Use or Parks and Recreation & Open Space, as well as Light Industrial. However, it is apparent that any remaining industrial operations within these blocks would constitute an incongruent and obsolete usage (as noted under criterion "d"), causing detriment to adjacent properties and preventing a comprehensive land assembly process necessary to redevelop and revitalize the waterfront as a whole. Thus, it is essential that Blocks 811, 812 and 816 be included in the Cramer Hill Redevelopment Area for effective redevelopment of the area to take place.

Block 813

Block 813 is located along the Back Channel waterfront and contains one lot (Lot 1) which is owned by the City of Camden. Lot 1 is currently being used as an active private marina as leased to Farragut Sportsmen's Club. This block meets criterion "c" due to the fact that it is publicly-owned land that is located within a distressed urban neighborhood (evidenced by low property values, a low owner-occupancy rate, high vacancies, high crime, low household incomes and high poverty rates) and contains limited public access routes, all of which limit its possibility of development through the instrumentality of private capital.

Block 814 is located within the large grouping of waterfront properties, between the Back Channel waterfront and the Cramer Hill residential neighborhood. It contains one vacant lot (Lot 2) which is owned by the City of Camden. This block meets criterion "c" due to the fact that it is publicly-owned vacant land that is located within a distressed urban neighborhood (evidenced by low property values, a low owner-occupancy rate, high vacancies, high crime, low household incomes and high poverty rates) and contains limited public access routes, all of which limit its possibility of development through the instrumentality of private capital.

Block 815

Block 815 is located on the Back Channel waterfront and contains five lots (3, 7, 9, 14 and 16). Four of these lots (7, 9, 14 and 16) are vacant and owned by the City of Camden. One lot (Lot 3) is occupied by Riverfront Recycling, a Class B recycling facility and light industrial use in fair condition. Additionally, Riverfront Recycling is encroaching upon Lots 7 and 9 of Block 815, both of which are owned by the City of Camden, utilizing these properties for its own operations. This block meets criterion "c" due to the fact that it contains a significant amount of publicly-owned vacant land that is located within a distressed urban neighborhood (evidenced by low property values, a low owner-occupancy rate, high vacancies, high crime, low household incomes and high poverty rates) and contains limited public access routes, all of which limit its possibility of development through the instrumentality of private capital. This block meets criterion "d" due to the fact that Lot 3 (and portions of Lots 7 and 9), contain industrial facilities and as such constitute an obsolete land use. While the

industrial operations are a functional land use on this site, these industrial uses are nonetheless incompatible with the City of Camden's future visions for this waterfront area as well as the detrimental in that they induce blight and reduce the quality of life in the adjacent residential neighborhood. This incompatibility and detriment implicitly make these industrial operations obsolete uses.

This block borders the Back Channel, making it a valuable piece of waterfront property that can serve as a key asset in community revitalization, as noted by the City of Camden Master Plan. As such, the industrial use of the block in essence restricts public access to the waterfront (as prioritized by the City of Camden and State of New Jersey). Furthermore, the existence of industrial uses in close proximity to residential development, which is located adjacent to this block, is an obsolete and deleterious land use approach in that industrial facilities can create noise, truck traffic, pollution, noxious smells and other nuisances that significantly reduce the quality of life for nearby residents. This block was zoned Industrial (I-1) by the Camden Zoning Ordinance, which was last updated in 1978, making it outdated and minimizing its relevance to present-day development patterns. Additionally, in the City of Camden Land Use Plan of 2002, this block is designated as Medium Density Residential, illustrating that the City envisions new non-industrial development in this area that can better serve the community and protect the quality of the residential neighborhood. In total, the industrial uses located on this block represent obsolete land uses due to the fact that they pose a nuisance as well as a blighting force on adjacent residences and they are incongruent with the patterns of future development for the area, as envisioned by the City of Camden.

Finally, this block meets criterion "e" due to the fact that it is an example of underutilization due to diverse ownership, burdensome condition of title and other conditions such as the physical decline and general disinvestment evident in the Cramer Hill neighborhood. These factors all result in a stagnancy or lack of development of this potentially useful and valuable land. This stagnancy and underutilization thus detracts from this block's ability to contribute to public health, safety and welfare. The block is an example not only of underutilization, but a complete lack of utilization. Four lots (7, 9, 14 and 16), constituting 80% of the block, are entirely vacant and have no productive use. Additionally, the block is a designated brownfield site, constituting a particularly burdensome condition of title. It is further burdened by the conditions of economic disinvestment, physical deterioration and socioeconomic breakdown that exist in the surrounding community, as evidenced in blighted buildings and lands, high levels of poverty, low household incomes, high crime rates and low home ownership rates. These combine to inhibit private investment and result directly in a stagnancy of development and underutilization of the land. Due to its location on the waterfront, this block holds a valuable potential for residential, commercial or public uses. Its vacancy in light of these factors is a clear indicator of underutilization, stagnancy of development and the failure of this block to reach full potential as a productive waterfront site due to the conditions noted herein. As such, this block meets criterion "e." In sum, this block meets criteria "c," "d" and "e."

Block 881

Block 881 is located on the Back Channel waterfront and contains two vacant lots (Lots 1 and 2) that are privately owned. This block meets criterion "e" due to the fact that it is an example of underutilization due to burdensome condition of title and other conditions such as the physical decline and general disinvestment evident in the Cramer Hill neighborhood. These factors all result in a stagnancy or lack of development of this potentially useful and valuable land. This stagnancy and underutilization thus detracts from this block's ability to contribute to public health, safety and welfare. The block is an example not only of underutilization, but a complete lack of utilization. Lots 1 and 2, constituting 100% of the block, are entirely vacant and have no productive use. Lot 2, which constitutes the majority of the block, is a designated brownfield site, creating a particularly burdensome condition of title. It is further burdened by the conditions of economic disinvestment, physical deterioration and socioeconomic breakdown that exist in the surrounding community. as evidenced in blighted buildings and lands, high levels of poverty, low household incomes, high crime rates and low home ownership rates. These combine to inhibit private investment and result directly in a stagnancy of development and underutilization of the land. Due to its location on the waterfront, this block holds a valuable potential for residential, commercial or public uses. Its vacancy in light of these factors is a clear indicator of underutilization, stagnancy of development and the failure of this block to reach full potential as a productive waterfront site due to the conditions noted herein. As such, this block meets criterion "e." In sum, this block meets criteria "d" and "e."

Block 883, 884 and 885

These three blocks form one contiguous property owned by Express Marine (also identified as Tucker Towing) along the Back Channel waterfront. These three blocks in total contain 10 vacant lots (Block 883, Lots 1, 2, 3, 4, 11, 12, 13, 31 and Block 884, Lots 1 and 2) and six industrial parcels in fair and good condition (Block 883, Lot 5; Block 884, Lot 3 and Block 885, Lots 4, 5, 11 and 21), where Express Marine, a barge transportation company, operates. These blocks meet criterion "d" due to the fact they contain obsolete and deleterious land uses. The property borders the Back Channel, making it a valuable piece of waterfront property that can serve as a key asset in community revitalization, as noted by the City of Camden Master Plan. As such, the 11 vacant lots and five industrial lots in essence restrict public access to the waterfront (as prioritized by the City of Camden and State of New Jersey). Furthermore, the existence of industrial uses in close proximity to residential development, which is located adjacent to these blocks, is an obsolete land use approach in that industrial facilities can create noise, truck traffic, pollution, noxious smells and other nuisances that significantly reduce the quality of life for nearby residents.

Two of these blocks (884 and 885) are zoned I-1 Industrial by the Camden Zoning Ordinance, which was last updated in 1978, making it outdated and minimizing its relevance to present-day development patterns. The industrial uses located on these lots (Block 883, Lot 5; Block 884, Lot 3 and Block 885, Lots 4, 5, 11 and 21) represent obsolete land uses due to the fact that they pose a nuisance as well as a blighting force on adjacent residences. The patterns of future development

envisioned for the Back Channel waterfront by the City of Camden Master Plan designates the majority of this present Industrial zone as open Space, Residential and Mixed Use. These two blocks (884 and 885) are listed as Light Industrial on the Master Plan Land Use Plan. The other block (883) is currently zoned R-1-A Residential, by the City of Camden zoning ordinance, as well as the City of Camden 2002 Master Plan. Thus, the industrial operations on Block 883, Lot 5 are inconsistent with the current zoning and future land use plan. Further, it is clear that the industrial uses on Blocks 884 and 885, if allowed to remain, would inhibit comprehensive and successful redevelopment of the waterfront area, hindering the City of Camden priority to revitalize its waterfronts. While the industrial operations are a functional land use on this site, their incompatibility with future visions for the area and the detriment they cause on adjacent blocks make them obsolete land uses.

Additionally, these blocks are included in the Redevelopment Area pursuant to Section 3, in that it is a key plot of land located within the large grouping of waterfront properties along the Back Channel and Cooper River which are otherwise included within the Cramer Hill Redevelopment Area. This strip of waterfront land has been designated by the City of Camden for future uses of Residential, Commercial / Open Space, Mixed Use or Parks and Recreation & Open Space, as well as Light Industrial. However, it is apparent that any remaining industrial operations within these lots would constitute an incongruent and obsolete usage (as noted under criterion "d"), causing detriment to adjacent properties and preventing a comprehensive land assembly process necessary to redevelop and revitalize the

waterfront as a whole. Thus, it is essential that Blocks 883, 884 and 885 be included in the Cramer Hill Redevelopment Area for effective redevelopment of the area to take place.

Block 886

Block 886 is located on the Back Channel waterfront and contains one vacant lot (Lot 6) which is owned by the City of Camden. This block meets criterion "c" due to the fact that it is publicly-owned vacant land that is located within a distressed urban neighborhood (evidenced by low property values, a low owner-occupancy rate, high vacancies, high crime, low household incomes and high poverty rates) and contains limited public access routes, all of which limit its possibility of development through the instrumentality of private capital.

Block 887

Block 887 is located on the Back Channel waterfront and contains two vacant lots (7and 14) which are owned by Camden County Municipal Utilities Authority. This block meets criterion "c" due to the fact that it is publicly-owned vacant land that is located within a distressed urban neighborhood (evidenced by low property values, a low owner-occupancy rate, high vacancies, high crime, low household incomes and high poverty rates) and contains limited public access routes, all of which limit its possibility of development through the instrumentality of private capital.

Block 888

Block 888 is located on the Back Channel waterfront and contains two vacant lots (Lots 10 and 15) which are owned by the City of Camden. This block meets criterion "c" due to the fact that it is publicly-owned vacant land that is located within a distressed urban neighborhood (evidenced by low property values, a low owner-occupancy rate, high vacancies, high crime, low household incomes and high poverty rates) and contains limited public access routes, all of which limit its possibility of development through the instrumentality of private capital.



Block 892 is located within the large grouping of Back Channel waterfront properties, between the waterfront and the Cramer Hill residential neighborhood and contains six vacant lots (10, 11, 12, 15, 16 and 30) that are owned by the City of Camden. This block meets criterion "c" due to the fact that it is publicly-owned vacant land that is located within a distressed urban neighborhood (evidenced by low property values, a low owner-occupancy rate, high vacancies, high crime, low household incomes and high poverty rates) and contains limited public access routes, all of which limit its possibility of development through the instrumentality of private capital.

2) Interior Industrial Portion of the Cramer Hill Redevelopment Area

These seven blocks are mixed-use blocks located in the southern portion of the Redevelopment Area, near the rail right-of-way and adjacent to portions of the waterfront area lands. These blocks contain a variety of uses, often juxtaposed within the same block, including active and inactive industrial facilities, vacant lots and residential uses in varying conditions. All of these blocks contain industrial uses, and while many of these blocks are zoned Industrial, others are currently zoned residential, despite their persistent industrial uses. Nearly all of the blocks are designated as non-industrial uses in the City of Camden future Land Use Plan. On each block, 70% or more of the lots within meet one or more redevelopment criteria. (Rights of way are not considered in this calculation due to the fact that their uses are not changeable and they will ultimately not be included in any redevelopment plan.)

Block 808

Block 808 is located in within the I-1 Industrial zone in the southern portion of the Cramer Hill neighborhood, along the rail right-of-way and adjacent to industrial tracts to the north. This block contains four lots (1, 2, 7 and 13), two of which (2 and 7) are rights-of-way. The remaining lots (1 and 13) are both parking lots. These two lots are currently being used to park tractor trailer trucks. This block meets criterion "e" because of underutilization due to diverse ownership and other conditions such as the physical decline and general disinvestment evident in the Cramer Hill neighborhood. These factors all result in a stagnancy or lack of development of this potentially useful and valuable land. This stagnancy and underutilization detracts from this block's ability to contribute to public health, safety and welfare. The block is an example not only of underutilization because Lots 1 and 13, which represent 100% of the block's viable lots (those not utilized as rights of way) are undeveloped. These lots do not contain any structures or improvements and are currently serving as haphazard parking for commercial trucks. Their status as parking lots is not a fully productive usage of the land in this moderate-density urban neighborhood.

The underutilization of this lot is a result of diverse ownership and other conditions such as the physical decline and general disinvestment evident in the Cramer Hill neighborhood. The two parking lots have different owners, as do the lots of the adjacent right of way. The block is further burdened by the conditions of economic disinvestment, physical deterioration and socioeconomic breakdown that exist in the surrounding community, as evidenced in blighted buildings and lands, high levels of poverty, low household incomes, high crime rates and low home ownership rates.

These combine to inhibit private investment and result directly in a stagnancy of development and underutilization of the land and essentially the failure of this block to reach full potential as a productive site due to the conditions noted herein. As such, this block meets criterion "e." Additionally, this block is included in the Redevelopment Area pursuant to Section 3, in that it is a key plot of land located within the contiguous swath of underutilized and blighted blocks that are otherwise included within the Cramer Hill Redevelopment Area. Maintaining industrial uses on this block would prevent comprehensive redevelopment efforts and hinder the success of community revitalization in Cramer Hill. Thus, it is essential that Block 817 also be included in the Cramer Hill Redevelopment Area for effective redevelopment of the area to take place.

Block 817

Block 817 contains four lots (1, 1.01, 52 and 60) and is located within the I-1 Industrial zone in the southwestern portion of the Cramer Hill neighborhood, adjacent to both industrial tracts and residential blocks. The four lots are fair condition industrial facilities owned by W. Hargrove Demolition. This block meets criterion "d" due to the fact that it contains obsolete land uses. While the industrial operations are a functional land use on this site, these industrial uses are nonetheless obsolete in that they are incompatible with the City of Camden's future visions for this area and they cause detriment to the adjacent residential neighborhood. The industrial uses located on this block are in close proximity to residential development, which is located on two adjacent blocks. This constitutes an obsolete land use approach in that industrial facilities can create noise, truck traffic, pollution, noxious smells and

other nuisances that significantly reduce the quality of life for nearby residents. Furthermore, it is apparent that industrial uses represent a detrimental force in the Cramer Hill neighborhood, as all of the most blighted residential blocks are located at the periphery of the neighborhood, adjacent to industrial areas and vacant lands.

This block was zoned Industrial by the Camden Zoning Ordinance, which was last updated in 1978, making it outdated and minimizing its relevance to present-day development patterns. Additionally, in the City of Camden Land Use Plan of 2002, this block is designated as Medium Density Residential, illustrating that the City envisions new non-industrial development in this area that can better serve the community and protect the quality of the residential neighborhood. In total, the industrial uses located on this block represent obsolete land uses due to the fact that they pose a nuisance as well as a blighting force on adjacent residences and they are incongruent with the patterns of future development for the area, as envisioned by the City of Camden. In containing obsolete land uses that threaten the safety, morals, health and welfare of the community, this block meet the conditions of criterion "d." Additionally, this block is included in the Redevelopment Area pursuant to Section 3, in that it is a key plot of land located within the contiguous swath of underutilized and blighted blocks that are otherwise included within the Cramer Hill Redevelopment Area. Maintaining industrial uses on this block would prevent comprehensive redevelopment efforts and hinder the success of community revitalization in Cramer Hill. Thus, it is essential that Block 808 also be included in the Cramer Hill Redevelopment Area for effective redevelopment of the area to take place.

Block 818 contains 11 (14, 16, 17, 30, 31, 48, 49, 51, 53, 57 and 59) lots and is located within the I-1 Industrial zone in the southwestern portion of the Cramer Hill neighborhood, adjacent to both industrial tracts and one residential block. Seven of these lots (14, 30, 48, 49, 53, 57 and 59) contain industrial facilities in poor condition, and the remaining four lots (16, 17, 31 and 52) are vacant. The block meets criterion "a" due to the general substandard state of the industrial structures on the lots 14, 30, 48, 49, 53, 57 and 59. This block meets criterion "c" due to the fact that lots 16 and 17 contain vacant land that has remained vacant for ten years or more and is located within a distressed urban neighborhood (evidenced by low property values, a low owner-occupancy rate, high vacancies, high crime, low household incomes and high poverty rates), limiting its possibility of development through the instrumentality of private capital. This block meets criterion "d" due to the fact that it contains obsolete land uses. While the industrial operations are a functional land use on this site, these industrial uses are nonetheless obsolete in that they are incompatible with the City of Camden's future visions for this area and they cause detriment to the adjacent residential neighborhood. The industrial uses located on this block are adjacent to a residential neighborhood, constituting an obsolete land use approach in that industrial facilities can create noise, truck traffic, pollution, noxious smells and other nuisances that significantly reduce the quality of life for nearby residents. Furthermore, it is apparent that industrial uses represent a detrimental force in the Cramer Hill neighborhood, as all of the most blighted residential blocks are located at the periphery of the neighborhood, adjacent to industrial areas and vacant lands.

This block was zoned Industrial by the Camden Zoning Ordinance, which was last updated in 1978, making it outdated and minimizing its relevance to present-day development patterns. Additionally, in the City of Camden Land Use Plan of 2002, this block is designated as Commercial Retail use, illustrating that the City envisions new non-industrial development in this area that can better serve the community and protect the quality of the residential neighborhood. In total, the industrial uses located on this block represent obsolete land uses due to the fact that they pose a nuisance as well as a blighting force on adjacent residences and they are incongruent with the patterns of future development for the area, as envisioned by the City of Camden. In containing obsolete land uses that threaten the safety, morals, health and welfare of the community, this block meet the conditions of criterion "d." In sum, this block meets criteria "a," "c," and "d."



Block 844 is located within the I-1 Industrial zone in the southwestern portion of the Cramer Hill neighborhood, adjacent to both industrial tracts and residential blocks, and contains one vacant lot (Lot 13) that is owned by the City of Camden. This block meets criterion "c" due to the fact that it is publicly-owned vacant land that is located within a distressed urban neighborhood (evidenced by low property values, a low owner-occupancy rate, high vacancies, high crime, low household incomes and high poverty rates), limiting its possibility of development through the instrumentality of private capital. This block likewise meets criterion "e" due to the fact that it is an example of underutilization due to a burdensome condition of title and other conditions such as the physical decline and general disinvestment evident in the Cramer Hill neighborhood. These factors all result in a stagnancy or lack of development of this potentially useful and valuable land. This stagnancy and underutilization thus detracts from this block's ability to contribute to public health, safety and welfare.

The block is an example not only of underutilization, but a complete lack of utilization. Lot 13, constituting 100% of the block, is entirely vacant and has no productive use. Additionally, the block is a designated City of Camden brownfield site, constituting a particularly burdensome condition of title. It is further burdened by the conditions of economic disinvestment, physical deterioration and socioeconomic breakdown that exist in the surrounding community, as evidenced in blighted buildings and lands, high levels of poverty, low household incomes, high crime rates and low home ownership rates. These combine to inhibit private investment and

result directly in a stagnancy of development and underutilization of the land and essentially the failure of this block to reach full potential as a productive site due to the conditions noted herein. As such, this block meets criterion "e." In sum, this block meets criteria "c" and "e."

Block 847

Block 847 contains four lots (2, 7, 8 and 17) and is located within the I-1 Industrial zone in the southern portion of the Cramer Hill neighborhood, adjacent to both industrial tracts and one residential block. One lot (2) contains an abandoned industrial structure, one lot (17) is being used as parking lot for tractor trailer trucks and the remaining two lots (7 and 8) are rights of way owned by Conrail. The block meets criterion "a" due to the poor, dilapidated and generally substandard condition of the vacant industrial structure on Lot 2. The dilapidated and abandoned industrial building on Lot 2 also meet criterion "b." in that this structure has fallen into a state of severe disrepair and is currently untenantable. This block meets criterion "d" due to the fact that it contains an obsolete land use. The industrial use on Lot 2 is in close proximity to residential development, which is located on an adjacent block. This use constitutes an obsolete and deleterious land use approach in that industrial facilities can create noise, truck traffic, pollution, noxious smells and other nuisances that significantly reduce the quality of life for nearby residents. Furthermore, it is apparent that industrial uses represent a detrimental force in the Cramer Hill neighborhood, as all of the most blighted residential blocks are located at the periphery of the neighborhood, adjacent to industrial areas.

The block is zoned Industrial by the Camden Zoning Ordinance, which was last updated in 1978, making it outdated and minimizing its relevance to present-day development patterns. Additionally, in the City of Camden Land Use Plan of 2002, this block is designated as Mixed Corridor and Community Facilities use, illustrating that the City envisions new non-industrial development in this area that can better serve the community and protect the quality of the residential neighborhood. In containing obsolete land uses that threaten the safety, morals, health and welfare of the community, this block meet the conditions of criterion "d." In sum, this block meets criteria "a," "b" and "d." Additionally, this block is included in the Redevelopment Area pursuant to Section 3, in that it is a key plot of land located within the contiguous swath of underutilized and blighted blocks that are otherwise included within the Cramer Hill Redevelopment Area. Only one (Lot 2) of the two viable lots (those not used as rights of way) on the block contains redevelopment criteria, which makes the block criteria measurement 50%, which is under the previously established standard of 70%. However, because Lot 2 covers the majority of the area Block 847, it follows that the dilapidation and obsolete land usage evident on Lot 2 be an indicator of the block's need for redevelopment. Furthermore, it is essential that Block 868 also be included in the Cramer Hill Redevelopment Area for effective redevelopment and community revitalization of Cramer Hill to take place.

Block 867

Block 867 contains four lots (1, 1.01, 10 and 15) and is located within the I-1 Industrial zone in the southern portion of the Cramer Hill neighborhood, along the rail right-of-way. The block contains two industrial lots in poor condition (10 and 15), and two lots that constitute rail rights-of-way (1 and 1.01). The block meets criterion "a" due to the general substandard state of the industrial structures on Lots 10 and 15. The block meets criterion "d" due to the fact that it contains obsolete land uses. While the industrial uses on Lots 10 and 15 are functional, they are nonetheless obsolete, primarily due to their close proximity residential development and inconsistency with future plans for the area. This use constitutes an obsolete and deleterious land use approach in that industrial facilities can create noise, truck traffic, pollution, noxious smells and other nuisances that significantly reduce the quality of life for nearby residents. Furthermore, it is apparent that industrial uses represent a detrimental force in the Cramer Hill neighborhood, as all of the most blighted residential blocks are located at the periphery of the neighborhood, adjacent to industrial areas. The poor condition industrial facilities on Lot 10 and 15 is not only an obsolete land use but also a dilapidated structure that further threatens public health and welfare.

The block is currently zoned Industrial by the Camden Zoning Ordinance, which was last updated in 1978, and has also been designated as Light Industrial in the City of Camden Master Plan Land Use Plan. However, the Master Plan designates nearly all of the surrounding blocks as non-industrial uses including mixed use development and Medium Density Residential. This phenomenon illustrates that the area is

undergoing a metamorphosis from its history as an industrial district to a non-industrial, mixed use district. Finally, even if this block is redeveloped in the future for light industrial use, the development on these lots should be designed in such as way to create a barrier between industrial operations and the adjacent residential lots. The present state of development represents not only dilapidation and obsolete use but a faulty arrangement or design in that industrial use lots are located directly across from residential lots without any physical buffers.

Based on the fact that the industrial uses located on this block pose a nuisance and blighting force to adjacent residences, resulting in obsolete land use, and the fact that the current structures are dilapidated and contain a faulty design, these two lots and the block as a whole threaten the safety, morals, health and welfare of the community, this block meet the conditions of criterion "d." In sum, this block meets criteria "a" and "d."

Block 868

Block 868 contains two industrial lots in fair condition (Lots 12 and 14) and is located within the I-1 Industrial zone in the southern portion of the Cramer Hill neighborhood, along the rail right-of-way. The block meets criterion "d" due to the fact that it contains obsolete land uses. While the industrial uses on this block are functional, they are nonetheless obsolete, primarily due to their close proximity to residential development. This use constitutes an obsolete land use approach in that industrial facilities can create noise, truck traffic, pollution, noxious smells and other nuisances that significantly reduce the quality of life for nearby residents. Furthermore, it is

apparent that industrial uses represent a detrimental force in the Cramer Hill neighborhood, as all of the most blighted residential blocks are located at the periphery of the neighborhood, adjacent to industrial areas. The block is currently zoned Industrial by the Camden Zoning Ordinance, which was last updated in 1978, and has also been designated as Light Industrial in the City of Camden Master Plan Land Use Plan. However, the Master Plan designates nearly all of the surrounding blocks as non-industrial uses including Mixed Use Development and Medium Density Residential. This phenomenon illustrates that the area is undergoing a metamorphosis from its history as an industrial district to a non-industrial, mixed use district.

Finally, even if this block is redeveloped in the future for light industrial use, the development on these lots should be designed in such as way to create a barrier between industrial operations and the adjacent residential lots. The present state of development represents not only dilapidation and obsolete use but a faulty arrangement or design in that industrial use lots are located directly across from residential lots without any physical buffers. Additionally, this block is included in the Redevelopment Area pursuant to Section 3, in that it is a key plot of land located within the contiguous swath of underutilized and blighted blocks that are otherwise included within the Cramer Hill Redevelopment Area. Maintaining industrial uses on this block would prevent comprehensive redevelopment efforts and hinder the success of community revitalization in Cramer Hill. Thus, it is essential that Block 868 also be included in the Cramer Hill Redevelopment Area for effective redevelopment of the area to take place.

Block 872 contains only one lot, which is an industrial use, and is located within the I-1 Industrial zone in the southern portion of the Cramer Hill neighborhood, along the rail right-of-way. This block meets criterion "d" due to the fact that it contains an obsolete and deleterious land use. The industrial use on this block is in close proximity to residential development, which is located on adjacent blocks. This use constitutes an obsolete and deleterious land use approach in that industrial facilities can create noise, truck traffic, pollution, noxious smells and other nuisances that significantly reduce the quality of life for nearby residents. Furthermore, it is apparent that industrial uses represent a detrimental force in the Cramer Hill neighborhood, as all of the most blighted residential blocks are located at the periphery of the neighborhood, adjacent to industrial areas. Finally, the block is zoned Industrial by the Camden Zoning Ordinance, which was last updated in 1978, making it outdated and minimizing its relevance to present-day development patterns. In total, these industrial uses located on this block represent obsolete and deleterious land uses due to the fact that they pose a nuisance as well as a blighting force on adjacent residences and they are incongruent with the patterns of future development, as envisioned by the City of Camden. In containing obsolete and deleterious land uses that threaten the safety, morals, health and welfare of the community, this block meet the conditions of criterion "d."

Additionally, this block is included in the Redevelopment Area pursuant to Section 3, in that it is a key plot of land located within the contiguous swath of underutilized and blighted blocks that are otherwise included within the Cramer Hill Redevelopment

Area. Maintaining industrial uses on this block would prevent comprehensive redevelopment efforts and hinder the success of community revitalization in Cramer Hill. Thus, it is essential that Block 868 also be included in the Cramer Hill Redevelopment Area for effective redevelopment of the area to take place.

3) Residential Portion of the Cramer Hill Redevelopment Area

These remaining 12 redevelopment blocks are primarily residential blocks that are located within the Cramer Hill residential neighborhood and are also zoned for residential. All of them are located at the periphery of the neighborhood, adjacent to either vacant or industrial parcels that have also been included in the Redevelopment Area. These residential blocks suffer from high numbers of vacant parcels, dilapidated housing and scattered industrial uses and known contaminated sites. The location of these residential redevelopment blocks is evidence of the threatening force of the vacant and industrial parcels lining the neighborhood, demonstrating how the blight witnessed on these deteriorated lands is spreading inward into the residential area. On each block, 70% or more of the lots within meet one or more redevelopment criteria.

Block 821

Block 821 contains 32 lots (1, 2, 3, 4, 5, 6, 7, 8, 9, 10, 11, 13, 14, 15, 16, 17, 18, 19, 21, 22, 23, 24, 25, 26, 27, 29, 31, 33, 75, 76, 82 and 97) and is located within the residential portion of the Cramer Hill neighborhood, along the southwestern periphery, adjacent to the vacant lots of the Back Channel waterfront area. 23 of these lots are vacant, one lot contains a residential structure in poor condition, two

lots are side yards and the remaining six lots contain fair condition residential structures. This block meets criterion "a" due to the fact that Lot 22 contains a residential structure in poor, substandard and dilapidated condition. This block meets criterion "c" due to the fact that the 13 of these lots (5, 6, 7, 8, 9, 11, 14, 15, 16, 17, 18, 19, 22, 26, 75 and 82) are publicly-owned vacant land and eight lots (1, 2, 4, 10, 13, 21, 23 and 24) are privately-owned and have been vacant for at least 10 years, as verified through municipal tax records contained in the New Jersey Parcel Map software. This block is located within a distressed urban neighborhood (evidenced by low property values, a low owner-occupancy rate, high vacancies, high crime, low household incomes and high poverty rates), limiting its possibility of development through the instrumentality of private capital thereby meeting criteria "c."

Additionally, this block meets criterion "e" due to the fact that it is an example of underutilization due to diverse ownership and other conditions such as the physical decline and general disinvestment evident in the Cramer Hill neighborhood. These factors all result in a stagnancy or lack of development of this potentially useful and valuable land. This stagnancy and underutilization thus detracts from this block's ability to contribute to public health, safety and welfare. This block is an example of underutilization of the land due to the fact that 25 of these lots (1, 2, 3, 4, 5, 6, 7, 8, 9, 10, 11, 13, 14, 15, 16, 17, 18, 19, 21, 23, 24, 26, 27, 75 and 82), or 78% of the block, are either vacant lots or side yards. The 23 vacant lots have no productive use at all, and the 2 remaining sideyards are underutilized as they are undeveloped land located in an urban neighborhood. The block exhibits diverse ownership in that nine different individuals and entities own the 25 undeveloped lots therein. It is burdened

by the conditions of economic disinvestment, physical deterioration and socioeconomic breakdown that exist in the surrounding community, as evidenced in blighted buildings and lands, high levels of poverty, low household incomes, high crime rates and low home ownership rates. These combine to inhibit private investment and result directly in a stagnancy of development and underutilization of the land and essentially the failure of this block to reach full potential as a productive site due to the conditions noted herein. As such, this block meets criterion "e." In sum, this block meets criteria "a" and "c" and "e."



Block 831 contains19 lots (1, 2, 3, 4, 5, 7, 8, 9, 11, 12, 13, 16, 18, 19, 21, 22, 53, 54 and 58) and is located within the residential portion of the Cramer Hill neighborhood, along the southwestern periphery, adjacent to the industrial lots of the Back Channel waterfront area. 13 of these lots are vacant, three lots contain residential buildings in poor condition, two lots contain a side yard and one lot contains a residential building in fair condition. This block meets criterion "a" due to the fact that three lots (9, 16 and 18) contain residential structures that are in poor, substandard and dilapidated condition. This block meets criterion "c" due to the fact that the block contains 11 lots (3, 4, 5, 7, 11, 12, 13, 21, 22, 53 and 54) of publicly-owned vacant land and two lots (1 and 2) that are privately owned and have been vacant for at least ten years. This block is located within a distressed urban neighborhood (evidenced by low property values, a low owner-occupancy rate, high vacancies, high crime, low household incomes and high poverty rates) which limits its possibility of development through the instrumentality of private capital thereby meeting criteria "c."

This block meets criterion "d" due to the fact that it contains three poor condition residential buildings, which constitute dilapidation. The dilapidated, poor condition buildings are eyesores, attract vermin and are safety hazards. The dilapidated buildings on this block represent deleterious land uses due to the fact that they pose a nuisance and threaten the safety, morals, health and welfare of the community. The block thereby meets the conditions of criterion "d." Additionally, this block meets criterion "e" due to the fact that it is an example of underutilization due to diverse ownership and other conditions such as the physical decline and general

disinvestment evident in the Cramer Hill neighborhood. These factors all result in a stagnancy or lack of development of this potentially useful and valuable land. This stagnancy and underutilization thus detracts from this block's ability to contribute to public health, safety and welfare.

This block is an example of underutilization of the land, due to the fact that 15 of these lots (1, 2, 3, 4, 5, 7, 8, 11, 12, 13, 21, 22, 53, 54 1nd 58), or 79% of the block, are either vacant lots or side yards. The 13 vacant lots have no productive use at all, and the 2 remaining sideyards are underutilized as they are undeveloped land located in an urban neighborhood. The block exhibits diverse ownership in that four different individuals and entities own the underutilized lots therein. It is burdened by the conditions of economic disinvestment, physical deterioration and socioeconomic breakdown that exist in the surrounding community, as evidenced in blighted buildings and lands, high levels of poverty, low household incomes, high crime rates and low home ownership rates. These combine to inhibit private investment and result directly in a stagnancy of development and underutilization of the land and essentially the failure of this block to reach full potential as a productive site due to the conditions noted herein. As such, this block meets criterion "e." In sum, this block meets criteria "a," "c," "d" and "e."

Block 836 contains31lots (23, 24, 25, 26, 27, 28, 29, 30, 31, 32, 33, 34, 35, 36, 37, 38, 39, 40, 41, 42, 43, 44, 45, 46, 47, 48, 49, 50, 51, 52 and 57) and is located within the residential portion of the Cramer Hill neighborhood, along the western periphery, adjacent to the industrial lots of the Back Channel waterfront area. This block meets criterion "a" due to the fact that five lots (28, 34, 41, 42 and 44), or 29% of the residential structures on this block, are in substandard, dilapidated condition. This block meets criterion "c" due to the fact that two lots (27 and 36) are publicly-owned vacant land and two lots (37 and 46) are privately-owned land that has been vacant for 10 years, as verified through municipal tax records contained in the New Jersey Parcel Map software. This block is located within a distressed urban neighborhood (evidenced by low property values, a low owner-occupancy rate, high vacancies, high crime, low household incomes and high poverty rates), limiting its possibility of development through the instrumentality of private capital thereby meeting criteria "c."

This block meets criterion "d" due to the fact that it contains five poor condition residential buildings (28, 34, 41, 42, and 44), which constitute deleterious land uses and dilapidation. The dilapidated, poor condition buildings are eyesores, attract vermin and are safety hazards. In total, the dilapidated buildings on this block represent deleterious land uses due to the fact that they pose a nuisance and threaten the safety, morals, health and welfare of the community. The block thereby meets the conditions of criterion "d." Finally, this block meets criterion "e" due to the fact that it is an example of underutilization due to diverse ownership and other

conditions such as the physical decline and general disinvestment evident in the Cramer Hill neighborhood. These factors all result in a stagnancy or lack of development of this potentially useful and valuable land. This stagnancy and underutilization thus detracts from this block's ability to contribute to public health, safety and welfare.

This block is an example of underutilization due to the fact that 17 of these lots, constituting 56% of the block, are either vacant lots, parking lots or side yards. Five vacant lots (27, 29, 36, 37 and 46) have no productive use at all. The seven remaining side yards (30, 32, 35, 47, 49, 50 and 52) and five parking lots (23, 38, 39, 40 and 43) are underutilized as they are undeveloped land located in an urban neighborhood. Their status as undeveloped land points to the fact that this block is suffering from an extreme lack of residential stability as well as investment and new development. The block exhibits diverse ownership in that 11 different individuals and entities own the undeveloped lots therein. It is burdened by the conditions of economic disinvestment, physical deterioration and socioeconomic breakdown that exist in the surrounding community, as evidenced in blighted buildings and lands, high levels of poverty, low household incomes, high crime rates and low home ownership rates. These combine to inhibit private investment and result directly in a stagnancy of development and underutilization of the land and essentially the failure of this block to reach full potential as a productive site due to the conditions noted herein. As such, this block meets criterion "e." In sum, this block meets criteria "a," "c," "d" and "e."

Block 837 contains 24 lots (1, 2, 3, 4, 5, 6, 7, 8, 10, 14, 16, 17, 19, 20, 21, 22, 23, 24, 25, 27, 55, 57, 58 and 60) and is located within the residential portion of the Cramer Hill neighborhood, along the western periphery, adjacent to the industrial lots of the Back Channel waterfront area. The block contains 12 lots with industrial facilities, nine residential lots and three vacant lots. This block meets criterion "a" due to the fact that three lots (2, 3 and 55), or 33% of the residential structures on this block, are in substandard, dilapidated condition. This block meets criterion "c" due to the fact that two lots (24 and 60) on the block contain publicly-owned vacant land and one lot (22) is privately-owned and has been vacant for at least ten years. This block is located within a distressed urban neighborhood (evidenced by low property values, a low owner-occupancy rate, high vacancies, high crime, low household incomes and high poverty rates), limiting its possibility of development through the instrumentality of private capital thereby meeting criteria "c."

This block meets criterion "d" due to the fact that it contains 12 industrial lots (1, 5, 6, 7, 8, 16, 17, 19, 20, 21, 23 and 58) that constitute obsolete land uses and three poorcondition residential lots that represent dilapidation. The industrial uses on this block are in extremely close proximity to residential development, which is located within this block and adjacent blocks. This use constitutes an obsolete land use approach in that industrial facilities can create noise, truck traffic, pollution, noxious smells and other nuisances that significantly reduce the quality of life for nearby residents. Furthermore, it is apparent that industrial uses represent a detrimental force in the Cramer Hill neighborhood, as all of the most blighted residential blocks are located at

the periphery of the neighborhood, adjacent to industrial areas. Finally, the industrial uses on the block are incongruent with the current zoning, which is R-1-A Residential as well as the future Land Use Plan established by the City of Camden. In total, these industrial uses located on this block represent an obsolete land use approach due to the fact that they pose a nuisance as well as a blighting force on adjacent residences and they are incongruent with the current zoning ordinance and future development patterns, as envisioned by the City of Camden.

The dilapidated, poor condition buildings are eyesores, attract vermin and are safety hazards, making them deleterious land uses as well. In total, the dilapidated buildings as well as the industrial lots represent obsolete and deleterious land uses that threaten the safety, morals, health and welfare of the community, thus meeting the conditions of criterion "d." In containing dilapidated structures and obsolete and deleterious land uses that threaten the safety, morals, health and welfare of the community, this block meet the conditions of criterion "d." In sum, this block meets criteria "a," "c" and "d."

Block 838

Block 838 contains 25 lots and is located within the residential portion of the Cramer Hill neighborhood, along the western periphery, adjacent to the industrial lots of the Back Channel waterfront area. The block contains 13 residential lots, one mixed-use lot and 11 undeveloped lots (including vacant lots, side yards and one garden). This block meets criterion "a" due to the fact that seven lots (34, 44, 47, 48, 49, 50 and 54), or 50% of the residential structures on this block, are in substandard, dilapidated, poor condition. This block meets criterion "c" due to the fact that the one lot (43) contains publicly-owned vacant land and five lots (35, 36, 37, 38 and 40) contain privately-owned land that has been vacant for at least 10 years, as verified through municipal tax records contained in the New Jersey Parcel Map software.. This block is located within a distressed urban neighborhood (evidenced by low property values, a low owner-occupancy rate, high vacancies, high crime, low household incomes and high poverty rates), limiting its possibility of development through the instrumentality of private capital, thereby meeting criteria "c." This block meets criterion "d" due to the fact that it contains seven poor condition residential buildings (34, 44, 47, 48, 49, 50 and 54), which constitute deleterious land uses and dilapidation. The dilapidated, poor condition buildings are eyesores, attract vermin and are safety hazards. The dilapidated buildings on this block represent deleterious land uses due to the fact that they pose a nuisance and threaten the safety, morals, health and welfare of the community. The block thereby meets the conditions of criterion "d."

Additionally, this block meets criterion "e" due to the fact that it is an example of underutilization due to diverse ownership and other conditions such as the physical decline and general disinvestment evident in the Cramer Hill neighborhood. These factors all result in a stagnancy or lack of development of this potentially useful and valuable land. This stagnancy and underutilization thus detracts from this block's ability to contribute to public health, safety and welfare. This block is an example of underutilization due to the fact that 11 of these lots, constituting 44% of the block, are vacant lots, parking lots or side yards. Six vacant lots (35, 36, 37, 38, 40 and 43) have no productive use at all. The four remaining side yards (30, 33, 42 and 45) and garden (31) are underutilized as they are undeveloped land located in an urban neighborhood. Their status as undeveloped land points to the fact that this block is suffering from an extreme lack of residential stability as well as investment and new development. These lots could serve a much more productive and beneficial use for the community as infill residential or other development.

The block exhibits diverse ownership in that seven different individuals and entities own the undeveloped lots therein. Additionally, a portion of the block is a known contaminated site which constitutes a particularly burdensome condition of title. It is further burdened by the conditions of economic disinvestment, physical deterioration and socioeconomic breakdown that exist in the surrounding community, as evidenced in blighted buildings and lands, high levels of poverty, low household incomes, high crime rates and low home ownership rates. These combine to inhibit private investment and result directly in a stagnancy of development and

underutilization of the land and essentially the failure of this block to reach full potential. In sum, this block meets criteria "a," "c," "d" and "e."

Block 843

Block 843 is located in the residential interior of the neighborhood and is a triangular block composed of entirely vacant land. The four lots that make up Block 843 (15, 16, 17 and 26) are all vacant and city-owned. This block meets criterion "c" due to the fact that 4 lots contain publicly-owned vacant land. This block is located within a distressed urban neighborhood (evidenced by low property values, a low owner-occupancy rate, high vacancies, high crime, low household incomes and high poverty rates), limiting its possibility of development through the instrumentality of private capital, thereby meeting criteria "c."

Block 882

Block 882 contains 22 lots and is located within the residential portion of the Cramer Hill neighborhood, along the northwestern periphery, adjacent to the industrial lots of the Back Channel waterfront area. The block contains two lots with industrial facilities, four fair and good condition residential lots, 15 vacant lots and one side yard. This block meets criterion "c" due to the fact that 15 lots (18, 19, 21, 26, 27, 28, 29, 30, 32, 34, 35, 39, 40, 44 and 49) contain privately-owned land that has been vacant for at least 10 years, as verified through municipal tax records contained in the New Jersey Parcel Map software.. This block is located within a distressed urban neighborhood (evidenced by low property values, a low owner-occupancy rate, high vacancies, high crime, low household incomes and high poverty rates), limiting its

possibility of development through the instrumentality of private capital, thereby meeting criteria "c." This block meets criterion "d" due to the fact that it contains two industrial lots (20 and 23), which are obsolete land uses. The industrial uses on this block are in extremely close proximity to residential development, which is located within the same block and adjacent blocks. This use constitutes an obsolete and deleterious land use approach in that industrial facilities can create noise, truck traffic, pollution, noxious smells and other nuisances that significantly reduce the quality of life for nearby residents. Furthermore, it is apparent that industrial uses represent a detrimental force in the Cramer Hill neighborhood, as all of the most blighted residential blocks are located at the periphery of the neighborhood, adjacent to industrial areas.

Finally, the industrial uses on the block are incongruent with the current zoning, which is R-1-A Residential as well as the future Land Use Plan established by the City of Camden, which designates this block as Parks and Recreation & Open Space. In total, these industrial uses located on this block represent obsolete and deleterious land uses due to the fact that they pose a nuisance as well as a blighting force on adjacent residences and they are incongruent with the current zoning ordinance and future development patterns, as envisioned by the City of Camden. In containing obsolete and deleterious land uses that threaten the safety, morals, health and welfare of the community, this block meet the conditions of criterion "d." Additionally, this block meets criterion "e" due to the fact that it is an example of underutilization due to diverse ownership and other conditions such as the physical decline and general disinvestment evident in the Cramer Hill neighborhood. These

factors all result in a stagnancy or lack of development of this potentially useful and valuable land. This stagnancy and underutilization thus detracts from this block's ability to contribute to public health, safety and welfare. This block is an example of underutilization due to the fact that 16 of these lots, constituting 73% of the block, are either vacant lots or side yards. 15 vacant lots (18, 19, 21, 26, 27, 28, 29, 30, 32, 34, 35, 39, 40, 44, 46 and 49) have no productive use at all. The remaining side yard (Lot 46) is underutilized as it is undeveloped land located in an urban neighborhood. These lots could serve a much more productive and beneficial use for the community as infill residential or other development.

The block exhibits diverse ownership in that three different individuals and entities own the undeveloped lots therein. Additionally, a portion of the block is a known contaminated site which constitutes a particularly burdensome condition of title. It is further burdened by the conditions of economic disinvestment, physical deterioration and socioeconomic breakdown that exist in the surrounding community, as evidenced in blighted buildings and lands, high levels of poverty, low household incomes, high crime rates and low home ownership rates. These combine to inhibit private investment and result directly in a stagnancy of development and underutilization of the land and essentially the failure of this block to reach full potential as a productive site due to the conditions noted herein. As such, this block meets criterion "e." In sum, this block meets criteria "c," "d" and "e."

Block 891

Block 891 is located within the residential portion of the Cramer Hill neighborhood, near the western periphery, adjacent to the vacant lands of the Back Channel waterfront area. This block meets criterion "c" due to the fact that five lots (17, 18, 22, 23 and 25) contain publicly-owned vacant land and one lot (21) contains privately-owned land that has been vacant for at least 10 years, as verified through municipal tax records contained in the New Jersey Parcel Map software.. This block is located within a distressed urban neighborhood (evidenced by low property values, a low owner-occupancy rate, high vacancies, high crime, low household incomes and high poverty rates), limiting its possibility of development through the instrumentality of private capital, thereby meeting criterion "c."

Additionally, this block meets criterion "e" due to the fact that it is an example of underutilization, diverse ownership and stagnancy of potentially useful and valuable land that detracts from its ability to contribute to public health, safety and welfare. This block is an example not only of underutilization but a complete lack of utilization of the land, due to the fact that eight lots (15, 16, 17, 18, 21, 22, 23 and 25), or 72% of the block, are entirely vacant and have no productive use. The block exhibits diverse ownership in that four different individuals and entities own the undeveloped lots therein. This high vacancy rate is a clear indicator of underutilization, stagnancy of development and the failure of this lot to reach full potential as a productive residential, commercial or public use, thus meeting criterion "e." As part of a comprehensive redevelopment effort, this block can be reallocated to more

appropriate uses that better serve the public health, safety and welfare. In sum, this block meets criteria "c" and "e."

Block 893

Block 893 contains 27 lots (3, 5, 6, 7, 8, 9, 12, 13, 14, 17, 18, 19, 20, 21, 22, 23, 24, 25, 26, 27, 28, 29, 31, 32, 33, 34 and 35) and is located within the residential portion of the Cramer Hill neighborhood, near the northwestern periphery, adjacent to the vacant lands of the Back Channel waterfront area. It contains 27 lots, 19 of which are undeveloped, 12 of which are vacant and owned by the City of Camden and eight of which are residential lots in fair and good condition. This block meets criterion "c" due to the fact that 12 lots (3, 5, 8, 9, 12, 14, 20, 21, 22, 23, 25 and 26) are publiclyowned vacant land that is located within a distressed urban neighborhood (evidenced by low property values, a low owner-occupancy rate, high vacancies, high crime, low household incomes and high poverty rates), limiting its possibility of development through the instrumentality of private capital. Finally, this block meets criterion "e" due to the fact that it is an example of underutilization due to diverse ownership and other conditions such as the physical decline and general disinvestment evident in the Cramer Hill neighborhood. These factors all result in a stagnancy or lack of development of this potentially useful and valuable land. This stagnancy and underutilization thus detracts from this block's ability to contribute to public health, safety and welfare.

This block is an example not of underutilization of the land, due to the fact that 19 lots (3, 5, 6, 7, 8, 9, 12, 14, 20, 21, 22, 23, 24, 25, 26, 27, 28, 31 and 34), or 70% of the block, are either vacant lots or side yards. 12 vacant lots (3, 5, 8, 9, 12, 14, 20, 21, 22, 23, 25 and 26) have no productive use at all. The seven remaining side yards (6, 7, 24, 27, 28, 31 and 34) are underutilized as they are undeveloped land located in an urban neighborhood. These lots could serve a much more productive and beneficial use for the community as infill residential or other development.

The block exhibits diverse ownership in that seven different individuals and entities own the 19 undeveloped lots therein. It is further burdened by the conditions of economic disinvestment, physical deterioration and socioeconomic breakdown that exist in the surrounding community, as evidenced in blighted buildings and lands, high levels of poverty, low household incomes, high crime rates and low home ownership rates. These combine to inhibit private investment and result directly in a stagnancy of development and underutilization of the land. Due to its location within a residential neighborhood, this block holds a valuable potential for residential or public uses. Its vacancy in light of these factors is a clear indicator of underutilization, stagnancy of development and the failure of this block to reach full potential as a productive site due to the conditions noted herein. As such, this block meets criterion "e." In sum, this block meets criteria "c," "d" and "e."

Block 896

Block 896 contains 25 lots (1, 2, 3, 4, 5, 6, 8, 9, 11, 12, 13, 14, 25, 26, 27, 30, 32, 33, 36, 39, 40, 43, 44, 49 and 50) and is located within the residential portion of the Cramer Hill neighborhood, along the northwestern periphery, adjacent to the vacant lots of the Back Channel waterfront area. The block contains 18 undeveloped lots and seven residential lots. This block meets criterion "a" due to the fact that one lot (Lot 12) contains a residential structure in poor, substandard, dilapidated condition. This block meets criterion "c" due to the fact that 16 lots (1, 2, 3, 4, 5, 6, 8, 9, 13, 25, 26, 27, 30, 32, 40 and 49) are publicly-owned vacant land. These lots are located within a distressed urban neighborhood (evidenced by low property values, a low owner-occupancy rate, high vacancies, high crime, low household incomes and high poverty rates), limiting its possibility of development through the instrumentality of private capital.

Additionally, this block meets criterion "e" due to the fact that it is an example of underutilization, diverse ownership and stagnancy of potentially useful and valuable land that detracts from its ability to contribute to public health, safety and welfare. This block is an example, not only of underutilization but a complete lack of utilization of the land on the 16 lots, or 64% of the lots on the block, that are entirely vacant and serve no productive use. Additionally, two side yards (Lots 44 and 50) are underutilized in that they are undeveloped properties in an urban neighborhood. The block exhibits diverse ownership in that three different individuals and entities own the undeveloped lots therein. This high vacancy rate is a clear indicator of underutilization, stagnancy of development and the failure of this lot to reach full

potential as a productive residential, commercial or public use, thus meeting criterion "e." As part of a comprehensive redevelopment effort, this block can be reallocated to more appropriate uses that better serve the public health, safety and welfare. In sum, this block meets criteria "a," "c" and "e."

Block 898

Block 898 contains 11 lots (2, 3, 4, 5, 6, 7, 8, 9, 10, 11 and 12) and is located within the residential portion of the Cramer Hill neighborhood, along the northwestern periphery, adjacent to the vacant lots of the Back Channel waterfront area. The block contains eight vacant lots and three residential lots. This block meets criterion "a" due to the fact that one lot (Lot 11) contains a residential structure in poor, substandard, dilapidated condition. This block meets criterion "c" due to the fact that 7 lots (3, 4, 5, 6, 7, 10 and 12) are publicly-owned vacant land and one lot (8) is privately-owned land that has been vacant for more than 10 years, as verified through municipal tax records contained in the New Jersey Parcel Map software.. These lots are located within a distressed urban neighborhood (evidenced by low property values, a low owner-occupancy rate, high vacancies, high crime, low household incomes and high poverty rates), limiting its possibility of development through the instrumentality of private capital.

In sum, this block meets criteria "a" and "c."

Block 968

Block 968 contains 9 lots (2, 3, 4, 5, 6, 15, 16, 17 and 18) and is located within the residential portion of the Cramer Hill neighborhood, along the eastern periphery, within the residential neighborhood and adjacent to the Von Neida Park. The block contains five vacant lots, three industrial use lots and one residential lot. This block meets criterion "c" due to the fact that one lot (Lot 18) contains publicly-owned vacant land that is located within a distressed urban neighborhood (evidenced by low property values, a low owner-occupancy rate, high vacancies, high crime, low household incomes and high poverty rates), limiting its possibility of development through the instrumentality of private capital. This block meets criterion "d" due to the fact that it contains obsolete and deleterious land uses. The industrial uses on this block (Lots 5, 15 and 16) are in extremely close proximity to residential development, which is located within the same block and adjacent blocks. This use constitutes an obsolete and deleterious land use approach in that industrial facilities can create noise, truck traffic, pollution, noxious smells and other nuisances that significantly reduce the quality of life for nearby residents. Furthermore, it is apparent that industrial uses represent a detrimental force in the Cramer Hill neighborhood, as all of the most blighted residential blocks are located at the periphery of the neighborhood, adjacent to industrial areas.

Finally, the industrial uses on the block are incongruent with the current zoning, which is R-1-A Residential as well as the future Land Use Plan established by the City of Camden, which designates this block as Residential. In total, these industrial uses located on this block represent obsolete and deleterious land uses due to the

fact that they pose a nuisance as well as a blighting force on adjacent residences and they are incongruent with the current zoning ordinance and future development patterns, as envisioned by the City of Camden. In containing obsolete and deleterious land uses that threaten the safety, morals, health and welfare of the community, this block meets the conditions of criterion "d." Finally, this block meets criterion "e" due to the fact that it is an example of underutilization due to diverse ownership and other conditions such as the physical decline and general disinvestment evident in the Cramer Hill neighborhood. These factors all result in a stagnancy or lack of development of this potentially useful and valuable land. This stagnancy and underutilization thus detracts from this block's ability to contribute to public health, safety and welfare.

This block is an example, not only of underutilization but a complete lack of utilization of the land on the five lots (2, 3, 4, 6 and 18) that are entirely vacant. The block exhibits diverse ownership in that three different individuals and entities own the vacant lots therein. It is further burdened by the conditions of economic disinvestment, physical deterioration and socioeconomic breakdown that exist in the surrounding community, as evidenced in blighted buildings and lands, high levels of poverty, low household incomes, high crime rates and low home ownership rates. These combine to inhibit private investment and result directly in a stagnancy of development and underutilization of the land. Its vacancy is a clear indicator of underutilization, stagnancy of development and the failure of this block to reach full potential as a productive site due to the conditions noted herein. As such, this block meets criterion "e." In sum, this block meets criteria "c." "d" and "e."

VI. CONCLUSION

As is indicated by the above analysis, 38 blocks of the Cramer Hill Study Area qualify as an Area in Need of Redevelopment pursuant to the "Local Redevelopment and Housing Law" (NJSA 40A:12A-1 et.seq.). There blocks, according to a lot-by-lot survey and analysis, contain seventy percent (70%) or more lots meeting the conditions of one or more of the redevelopment criteria of subsections a, b, c, d and e. The prevalence and distribution of vacant land, abandoned lots and dilapidated land uses on these blocks evidenced their need for comprehensive mechanism for redevelopment.

The remaining 125 blocks are recommended as in Area in Need of Rehabilitation, meeting the rehabilitation criteria of NJSA 40A:12A-14, subsection "a", which states that areas wherein there is a general degradation of buildings, the housing stock or sewage system is at least 50 years old and where "a program of rehabilitation, as defined in Section 3 of P.L. 1992, c. 79 (C.40A:12A-3), may be expected to prevent further deterioration and promote the overall development of the community," qualify as in need of rehabilitation.

Cramer Hill has proven to be one of the most resilient neighborhoods in the City of Camden, with a more stable population and less abandoned homes and vacant lots than many other neighborhoods of the City. The River Road / River Avenue commercial corridor, vacant and mainly undeveloped waterfront lands and substantial open space all serve as excellent assets for the revitalization of the

Cramer Hill neighborhood. Despite these positive features, the neighborhood contains a relatively high number of vacant lots, dilapidated homes and obsolete industrial uses. The identification of 38 blocks in particularly poor condition in this neighborhood for designation as an Area in Need of Redevelopment and the designation of the remaining 125 blocks as an Area in Need of Rehabilitation is the key step towards ensuring that any blighting forces within the community can be halted and the neighborhood be revitalized as a whole.

Therefore, it is recommended that the thirty-eight (38) blocks in the aforementioned Study Area and designated on Map 8 be determined as an "AREA IN NEED OF REDEVELOPMENT"; as they qualify for such a determination under subsections a, b, c, d, e and g of NJSA 40A:12A-5. It is recommended that the remaining 125 blocks in the Study Area, designated on Map 8 as rehabilitation blocks, be determined as an "AREA IN NEED OF REHABILITATION"; as they qualify for such a determination under section "a", subsections 1, 2 and 3 of NJSA 40A-1.

VII. NEIGHBORHOOD DISINVESTMENT and COMMUNITY DISTRESS INDICATORS

In addition to the physical characteristics and conditions observed through the field survey and described in the above sections of this report, there are several accompanying indicators of neighborhood (property) disinvestment and community (socio-economic) distress. These indicators for Cramer Hill (U.S. census tracts #6009, 6010) become evident through a review of data provided by the U.S Census Bureau, as well as municipal departments that record housing and building code enforcement, public safety and property values (assessments and taxes). This information, supplemental to that considered in making a determination as to the need for redevelopment, is given below.

A. Population, Age and Income

During a 20 years' period, Cramer Hill gained 6% in population, contrasted with Camden's population decline of 6%; the biggest increase occurring from 1990-2000.

Census Year	Cramer Hill	Camden
1980	9,446 (10.3%)	84,910
1990	10,107 (11.6%)	87,492
2000	10,035 (4.6%) *	79,904

Significant in this general picture of population, was the dwindling numbers of seniors (65 years+) with a nearly 17% reduction in Cramer Hill and 42.5% for Camden, presently accounting for slightly more than 5% and 7% of their populations

respectively. Population numbers for those 19 years old and younger grew 6.7% for Cramer Hill; but fell 20.5% for Camden, resulting in 40% and nearly 35% of their respective general populations.

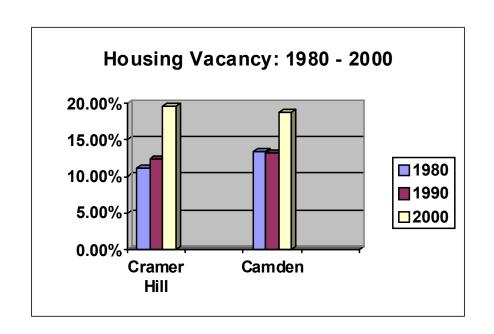
Regarding Median Household Incomes, in Cramer Hill MHI more than doubled over 20 years, while it nearly doubled for Camden overall; more dramatically, these income increases closed – if not reversed — the gap between Cramer Hill and Camden MHIs from Cramer Hill's income being 88% of Camden's (1980) to 106% of Camden's (2000). Correspondingly, poverty levels have dropped nearly 20% for Cramer Hill and 1.4% for Camden, over this 20 years' period, resulting in Cramer Hill having approximately 5% less in poverty than Camden by the year 2000.

Census Year	Cram	er Hill	Camden		
	MHI	% Poverty	MHI	% Poverty	
1980	\$10, 312	38.3	11,756	36.9%	
1990	\$17,660	46.9	22,650	36.6	
2000	\$24,934	30.7	\$23,421	35.5	

B. Property Vacancy and Occupancy

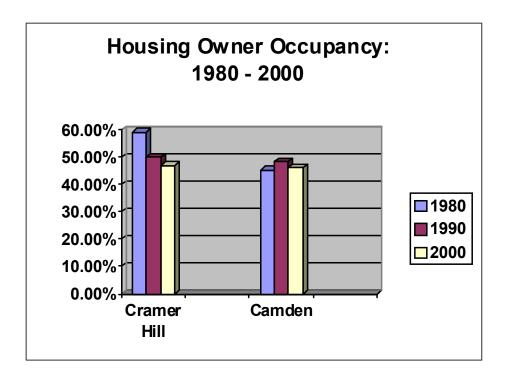
During the past 20 years, the number of housing units declined for Cramer Hill (-6%) and Camden overall (-8.6%), closing the gap between Cramer Hill and Camden: 10.5% (1980) to 10.8% (2000). Conversely, the percentage of housing vacancy increased for both during the same 20 years period, from 11.2% and 13.4% (1980) to 19.6% and 18.8% (2000) for Cramer Hill and Camden respectively, making the change in the relative amount of Cramer Hill's vacants as a portion of Camden's vacants from 8.1% to 5.5%.

Census Year	Cran	ner Hill	Camden			
	Total Hsg	Total Hsg Vacants		Vacants		
1980	3,422	355 (11.2%)	32,573	4,352 (13.4%)		
1990	3,263	266 (12.3%)	26,526	3,512 (13.2%)		
2000	3,220	307 (19.6%)	29,769	5,592 (18.8%)		



Census Year	C	ramer Hill		Camden			
	Total Occ Owner		% O-O	Total Occ	Owner	% O-O	
	Housing	Occupied		Housing	Occup		
1980	3,067	1,816	59,2	33,573	15,171	45.2	
1990	2,997	1,501	50.0	26,626	12,885	48.4	
2000	2,913	1,365	46.8	24,177	11,141	46.1	

Regarding owner occupancy of existing housing, this rate has steadily decreased during 1980-2000 for Cramer Hill (59.2% - 46.8%), but remained virtually unchanged for Camden (45.2%-46.1%) – resulting in less than half of all occupied housing being owner-occupied.



C. Substandard Housing and Crowding

According to the 1980-2000 U.S. census data, there has been an increase in the amount of substandard housing (i.e. lacking complete plumbing and kitchen facilities) for Cramer Hill and Camden overall, +30.6% and +15.9% respectively. Regarding housing density, the number of persons per unit has increased slightly, from roughly two-and-a-half to 3 and 4 persons for Camden and Cramer Hill respectively.

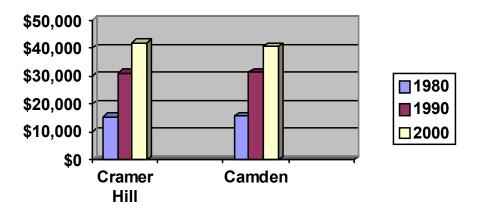
Census Year	Cramer I	Hill	Camden			
	Substandard	P/Unit	Substandard	P/Unit		
1980	49	2.74	895	2.51		
1990	133	3.40	1,107	3.15		
2000	64	3.94	1,037	3.12		

D. Property Values and Tax Delinquency

According to the 1980-2000 U.S. census data, Median House Value and Median Contract Rent have substantially increased over this 20 years' period with MHV at +172% and 159% and MCR at +164% and 191% for Cramer Hill and Camden respectively, slightly reversing the position of prosperity between Cramer's MHV (98% of the city's – 1980, up to 103% -- 2000) and Camden's overall.

Census Year	Crame	r Hill	Camden			
	MHV	MCR	MHV	MCR		
1980	\$15,400	\$156	\$15,700	\$152		
1990	\$31,200	\$288	\$31,300	\$323		
2000	\$42,000	\$412	\$40.700	\$440		

Median House Value: 1980 - 2000



Regarding real estate tax delinquency, 315 parcels (8%) in Cramer Hill accounted for \$11,546,017 in tax liens in 2008. Although this massive amount of property disinvestment in Cramer Hill, as reflected by tax delinquency, would suggest a corresponding erosion of property values, it is difficult to definitively make this case in Camden, where properties have been historically under-valued as compared to values in the surrounding region.

E. Public Safety

A review of recent crime data for Cramer Hill, as reported to and recorded by the Camden Police Department reveals that crimes against property (909) are slightly more than three times as frequent than those against people (228). Person-related crimes, mostly robbery and assault, occur on 4 east-west streets: Pierce, River, Hayes and Wayne; whereas property crimes, e.g. burglary, auto theft, vandalism, arson, drug dealing, etc. occur mostly on 12 north-south streets: 19th, 22nd, 27th, Bergen, 30th, 32nd, 36th, etc. Violent crimes against people, as well as violent crimes against property mostly occur on (5) east-west streets: Harrison, River, Wayne, Pierce and Hayes.

CRIME - PERSONS -- 1/07-12/08

Source: Camden Police Department

CRIME TYPE	INCIDENCE	LOCATIONS: Concentration
Murder, Homicide	5	Pierce, River, Hayes
Assault with firearm, knife, other weapon, hands, fists, feet	103	State, River, Bergen, Wayne, 27th
Sexual Assault	2	27th, River
Robbery, street, business, residential	118	River, Wayne, 27th
Total	228	

CRIME - PROPERTY -- 1/07-12/08

Source: Camden Police Department

CRIME TYPE	INCIDENCE	LOCATIONS: Concentration
Burglary, residential, non- residential, building, motor vehicle, misc.	454	River, Wayne, Hayes, Harrison, Cleveland, 19th, 27th, 32nd, Bergen, 33rd, 36th
Motor Vehicle Theft	239	River, Harrison, 20th, 27th, 30th, 32nd, 35th, Wayne,
Arson, residence (occupied, vacant), motor vehicle	48	Hayes, Cleveland, Harrison, Farragut, State, 22nd, 29th, 32nd, 34th Bergen
Vandalism, residence, business, public building land, motor vehicle	62	Harrison, River, Hayes, 19th, 25th, 27th, 29th, 33rd
Drug sale, manufacture possession: Cocaine, Heroin, Marijuana	106	River, Wayne, Hayes, 19th, 27th, 32nd, 34th, Ablett Village
Total	909	

F. Correlations To Redevelopment Criteria:

Although there are no direct correlations between the demographic and crime data discussed above and New Jersey's criteria used to determine whether an area is **in need of redevelopment**, the following inferences and connections between socioeconomic and land use conditions are suggested for several applicable redevelopment need criteria:

The generality of buildings are substandard, unsafe, unsanitary, dilapidated, or obsolescent, etc. as to be conducive to unwholesome living or working conditions. Although U.S. census data point to an increasing amount of substandard building conditions for Cramer Hill, these observations apply only to housing. Redevelopment need criteria only address non-residential conditions and characteristics, i.e. commercial and industrial buildings and vacant land. There is no data available, census or otherwise, that has comprehensively assessed these conditions and characteristics for commercial and/or industrial properties, occupied or vacant, and their impacts on the living conditions of adjacent housing.

Discontinuance of buildings previously used for commercial, manufacturing, or industrial purposes; the abandonment of such buildings or being in so great a state of disrepair as to be untenantable. Again, in contrast to the building abandonment and conditions surveys done for this redevelopment study, census data is silent on this matter as it applies to commercial and industrial properties..

Areas with buildings or improvements which, by reason of dilapidation, obsolescence, overcrowding, faulty arrangement or design, lack of ventilation, light and sanitary facilities, excessive land coverage, deleterious land use or obsolete layout, or any combination of these or other factors, are detrimental to the safety, health, morals, or welfare of the community. As might be expected, crime data for Cramer Hill indicates that most crimes against persons (murder, assault, robbery) occur on streets that are well populated or traveled, whereas most crimes against property occur on streets less populated or traveled. A common characteristic for streets with concentrations of crime, particularly robbery, assault and drug dealing, is a correspondingly noticeable amount of vacant buildings and land.

In conclusion it must be said that although there are no demographic data that directly make the case for redevelopment in Cramer Hill, as per New Jersey's Local Housing and Redevelopment Law, clearly a slightly dwindling population, growing property abandonment, increasing property values flanked by substantial property tax delinquency, and notoriously significant personal and property crimes concentrated on blocks showing signs of such property disinvestments, indicate that such evidence of socio-economic distress exacerbates and underscores the need for a substantial and comprehensive public-private intervention for neighborhood revitalization, i.e. redevelopment.

APPENDIX A: CITY COUNCIL AUTHORIZING RESOLUTION

K. K.

MAR:dh 09-11-07 RESOLUTION RE-AUTHORIZING THE PLANNING BOARD AND THE DIVISION OF PLANNING OF THE CITY OF CAMBEN TO CONDUCT AN INVESTIGATION AND PREPARE AN AREA IN NEED OF REDEVELOPMENT STUDY AND A REDEVELOPMENT PLAN FOR THE CRAMER HILL NEIGHBORHOOD (CENSUS TRACT 8009 AND 8010)

WHEREAS, NJSA, 40A:12A-1, of seq., authorizes the governing body of any municipality, by resolution to have its Planning Board conduct a determination of need study for any areas of the municipality for the purpose of developing a redevelopment pian; and

WHEREAS, the City Council of the City of Camden considers it to be in the best interest of the City to have its Planning Board conduct such an investigation and study for the purpose of development plan for the Cramer Hill Neighborhood Area; and

WHEREAS, the proposed areas to be studied in the Cramer Hill Neighborhood Area is a diverse development opportunities through potential acquisitions of property in certain select development areas within census tract 6009 and 6010; and

WHEREAS, the present land uses within the subject areas indicated an under utilization of valuable property that would better serve the City of Camden if it were redeveloped; now, therefore

BE IT RESOLVED, by the City Council of the City of Camban that the Planning Board of the City of Camban is requested to conduct a Determination of Need Study for the purpose of developing a Redevelopment Plan for the Cramer Hill Neighborhood Area; and BE IT FURTHER RESOLVED that the staff of the Planning Department, the Camden Redevalopment Agency and other appropriate City agencies, and their consultants assist the Planning Board in conducting said study and developing a Redevelopment Plan for the afteresald areas of the City, and BE IT FURTHER RESOLVED that said Determination of Need Study and Redevelopment Plan shell be submitted to the governing body for their review and approval in accordance with the provisions of <u>NALSA</u>. 40A:12A-1, <u>et 960</u>.

BE IT FURTHER RESOLVED that pursuant to NALS.A. 62:27888-23, a true copy of this resolution shall be forwarded to the Chief Operating Officer, who shall have ten days from the receipt thereof to approve or veto this resolution. Notice of approval or veto shall be filled in the office of the Municipal Clerk.

On Motion Of: CILBERT WHIP" WISON

Dated: September 11, 2007

The above has been reviewed and approved as to form.

LEWIS WILSON

City Attorney

ANGEL FUENTES President, City Council

APPROVED: SEPTEMBER 11, 2007

ATTEST: 72

LUIS PASTORIZA

Municipal Clerk

APPENDIX B: PROPERTY PROFILE

CRAMER HILL PROPERTY PROFILE

BLOCK	Lot	STREET	USE	COND	O/V	OWNER_NAME	OWNER_CITY
807	1	SW EAST STATE & RIVER AVE	MUL	POOR	OCC	CAMDEN HOUSING AUTHORITY	CAMDEN NJ
807	2.01	WS RIVER 200 N FEDERAL	IND	FAIR	occ	CONRAIL	CAMDEN NJ
807	2.02	RIVER RD AT COOPER RIVER	IND	FAIR	occ	NJ TRANSIT CORP	NEWARK NJ
807	6	SS EAST STATE 1551N RIVER	MUL	FAIR	occ	STATE STREET 86 ASSOCIATES	NEEDHAM MA
807	6.01	SE EAST STATE & COOPER RV	IND	POOR	VB	CITY OF CAMDEN	CAMDEN N.J.
807	12	1435 RIVER AVE	IND	FAIR	occ	W H ENTERPRISES LLC	CAMDEN NJ
807	12.01	REAR 1435 RIVER AVE	VL	X	VL	ANDREW WILLIAM LLC	CAMDEN NJ
807	21	WS RIVER 848 S EAST STATE	VL	X	VL	WH ENTERPRISES LLC	CAMDEN NJ
807	63	SS EAST STATE 1284 W RVR	VL	X	VL	CAMDEN COUNTY	CAMDEN N.J.
808	1	SE EAST STATE & RIVER AVE	PKG	X	OCC	PONTE EQUITIES INC	NEW YORK NY
808	2	SS RIVER 440 W EAST STATE	ROW	X	OCC	CONRAIL	CAMDEN NJ
808	7	1432 RIVER AVE	ROW	X	occ	CONRAIL	CAMDEN NJ
808	13	825 EAST STATE ST	PKG	X	occ	HAMILTON CHARLES H JR & SNYDER KATH	ELM NJ
809	7	CL PROP RD NE EAST STATE	VL	X	VL	CAMDEN REDEVELOPMENT AGENCY	CAMDEN NJ
809	8	CL PROP RD NE EAST STATE	VL	X	VL	CAMDEN REDEVELOPMENT AGENCY	CAMDEN NJ
809	9	CL PROP RD NE LT NO 4A	VL	X	VL	CAMDEN REDEVELOPMENT AGENCY	CAMDEN NJ
809	10	EL COOPER RIVER Lot #5	VL	X	VL	CAMDEN REDEVELOPMENT AGENCY	CAMDEN NJ
809	11	EL COOPER RVR 100 NW E ST	VL	X	VL	CAMDEN REDEVELOPMENT AGENCY	CAMDEN NJ
809	12	EL COOPER RVR 50 NW E ST	VL	X	VL	CAMDEN REDEVELOPMENT AGENCY	CAMDEN NJ
809	13	NE EAST STATE 462 NW PROP	VL	X	VL	COUNTY OF CAMDEN	CAMDEN N.J.
809	14	NE EAST STATE 362 NW PROP	VL	X	VL	COUNTY OF CAMDEN	CAMDEN N.J.
809	15	NE EAST STATE 262 NW PROP	VL	X	VL	COUNTY OF CAMDEN	CAMDEN N.J.
809	16	NE EAST STATE 162 NW PROP	VL	X	VL	COUNTY OF CAMDEN	CAMDEN N.J.
809	17	NW E STATE ST & CL PROP	VL	X	VL	COUNTY OF CAMDEN	CAMDEN N.J.
809.01	18	NW EAST STATE & HARRISON	VL	X	VL	CAMDEN REDEVELOPMENT AGENCY	CAMDEN NJ

BLOCK	Lot	STREET	USE	COND	O/V	OWNER_NAME	OWNER_CITY
810	4	NW EAST STATE-HARRISN/24	VL	X	VL	CAMDEN REDEVELOPMENT AGENCY	CAMDEN NJ
810	5	RR EAST STATE & HARRISON	VL	X	VL	CAMDEN REDEVELOPMENT AGENCY	CAMDEN NJ
810	6	RR NW EAST STATE&HARRISON	VL	X	VL	CAMDEN REDEVELOPMENT AGENCY	CAMDEN NJ
810	18	NW HARRISON & 24TH ST	VL	X	VL	CAMDEN REDEVELOPMENT AGENCY	CAMDEN NJ
810	18.01	NW HARRISON & 24TH ST	VL	X	VL	CAMDEN REDEVELOPMENT AGENCY	CAMDEN NJ
811	8	NE HARRISON & 26TH ST	IND	FAIR	occ	RIVER FRONT RECYCLING & AGGREGATE	MEDFORD NJ
812	3	NS HARRISON 25TH TO 26TH	IND	FAIR	OCC	RIVER FRONT RECYCLING & AGGREGATE	MEDFORD NJ
813	1	NS FARRAGUT 24TH TO 25TH	COM	FAIR	OCC	CITY OF CAMDEN	CAMDEN NJ
814	2	NS HARRISON 24TH TO 25TH	VL	X	VL	CITY OF CAMDEN	CAMDEN NJ
815	3	NS HARRISON-DUPONT/27TH	VL	X	VL	RIVER FRONT RECYCLING & AGGREGATE	MEDFORD NJ
815	7	RR NS HARRISN-DUPONT/27TH	VL	X	VL	CITY OF CAMDEN	CAMDEN N.J.
815	9	WS N 27TH 432 N HARRISON	VL	X	VL	CITY OF CAMDEN	CAMDEN N.J.
815	14	WS N 27TH 247 N HARRISON	VL	X	VL	CITY OF CAMDEN	CAMDEN N.J.
815	16	SS N 27TH 119 N HARRISON	VL	X	VL	CAMDEN COUNTY MUA	CAMDEN NJ
816	2	NE HARRISON & CAMBRIDGE	IND	FAIR	occ	RIVER FRONT RECYCLING & AGGREGATE	MEDFORD NJ
817	1	SW 17TH & HARRISON AVE	IND	FAIR	occ	WILLIAM HARGROVE REAL ESTATE	CAMDEN NJ
817	1.01	1200 EAST STATE ST	IND	FAIR	occ	HARGROVE WILLIAM	CAMDEN NJ
817	52	1506 HARRISON AVE	IND	FAIR	occ	HARGROVE WILLIAM	CAMDEN NJ
817	60	SS HARRISON 100 W 17TH	IND	FAIR	OCC	W HARGROVE RECYCLING CO INC	CAMDEN NJ
818	14	1558 PIERCE AVE	IND	POOR	occ	1100 STATE STREET LLC	CHERRYHILL NJ
818	16	NW WAYNE & 16TH ST	VL	X	VL	STEED SCRAP PAPER & METAL	CAMDEN N.J.
818	17	WS N 16TH 200 N WAYNE AVE	VL	X	VL	STEED SCRAP PAPER & METAL	CAMDEN N.J.
818	30	SS PIERCE 100 W 16TH ST	IND	POOR	occ	HALACJ HOLDINGS LLC	CHERRY HILL NJ
818	31	1115 NO 16TH ST	VL	X	VL	STEED SCRAP PAPER & METAL	CAMDEN N.J.
818	48	NW EAST STATE & WAYNE AVE	IND	POOR	OCC	1100 STATE STREET LLC	CHERRYHILL NJ
818	49	1590 PIERCE AVE	IND	POOR	OCC	HALACJ HOLDINGS LLC	CHERRYHILL NJ
818	51	NS WAYNE 140 W 16TH ST	VL	X	VL	8137 PARTNERSHIP	CAMDEN NJ

BLOCK	Lot	STREET	USE	COND	O/V	OWNER_NAME	OWNER_CITY
818	53	1568 PIERCE AVE	IND	POOR	occ	1100 STATE STREET LLC	CHERRYHILL NJ
818	57	SS PIERCE 80 W 16TH ST	IND	POOR	occ	HALACJ HOLDINGS LLC	CHERRYHILL NJ
818	59	1114 EAST STATE ST	IND	POOR	occ	1100 STATE STREET LLC	CHERRYHILL NJ
819	4	1605 WAYNE AVE	RES	POOR	occ	ORTEGA LYDIA TR FOR ORTEGA VICTOR	CAMDEN NJ
819	5	1607 WAYNE AVE	RES	FAIR	occ	NEGRON MARTA R	CAMDEN NJ
819	6	1125 NO 17TH ST	VL	X	VL	KLINE EDITH L	CAMDEN NJ
819	7	1613 WAYNE AVE	RES	FAIR	OCC	TORRES ROSALIA	COLLINGSWOOD NJ
819	8	1615 WAYNE AVE	RES	FAIR	OCC	TORRES ROSALIA	COLLINGSWOOD NJ
819	9	ES N 16TH 220 N WAYNE AVE	VL	X	VL	KELLY DONALD ET UX	AVALON NJ
819	12	1117 NO 17TH ST	RES	FAIR	occ	SNYDER SAMUEL E ET UX	CAMDEN NJ
819	18	ES N 16TH 200 N WAYNE AVE	VL	X	VL	KELLY DONALD ET UX	AVALON NJ
819	20	ES N 16TH 100 N WAYNE AVE	VL	X	VL	KELLY DONALD ET UX	AVALON NJ
819	21	NS WAYNE 80 E 16TH ST	PKG	X	occ	NEGRON MARTA R	CAMDEN NJ
819	22	NS WAYNE 100 E 16TH ST	PKG	X	OCC	TORRES ROSALIA	COLLINGSWOOD NJ
819	23	ES N 16TH 140 N WAYNE AVE	VL	X	VL	KELLY DONALD ET UX	AVALON NJ
819	24	WS N 17TH 180 N OF WAYNE	VL	X	VL	SNYDER SAMUEL E ET UX	CAMDEN NJ
819	25	1600 PIERCE AVE	RES	FAIR	occ	AMADOR MANUEL	CAMDEN NJ
819	26	WS N 17TH 260 N WAYNE	VL	X	VL	CITY OF CAMDEN	CAMDEN N.J.
819	27	1113 NO 17TH ST	RES	POOR	OCC	BUCHMAN CHARLES W & RITA	MAPLE SHADE NJ
819	28	ES N 16TH 160 N OF WAYNE	VL	X	VL	KELLY DONALD ET UX	AVALON NJ
819	29	NE WAYNE & 16TH ST	PKG	X	occ	ORTEGA LYDIA TR FOR ORTEGA VICTOR	CAMDEN NJ
819	33	ES N 16TH 120 N WAYNE AVE	VL	X	VL	KELLY DONALD ET UX	AVALON NJ
819	35	1602 PIERCE AVE	RES	FAIR	OCC	PLASENCIA JOSE & RAMONA	CAMDEN NJ
819	36	1604 PIERCE AVE	RES	POOR	VB	CASSAR S S ET UX	CAMDEN N.J.
819	37	1606 PIERCE AVE	RES	POOR	OCC	COLLAZO JUAN A	CAMDEN NJ
819	38	1608 PIERCE AVE	RES	POOR	OCC	VELAZQUEZ CARMEN	CAMDEN NJ
819	39	1612 PIERCE AVE	RES	FAIR	OCC	ACEVEDO ISMAEL & ROSARDO ANGEL L	CAMDEN NJ

BLOCK	Lot	STREET	USE	COND	O/V	OWNER_NAME	OWNER_CITY
819	40	1614 PIERCE AVE	RES	FAIR	occ	RIVERA LIZZETTE	CAMDEN NJ
819	41	1616 PIERCE AVE	RES	FAIR	occ	TORRES MANUEL & FIEORDALIZA	CAMDEN NJ
819	42	1618 PIERCE AVE	RES	FAIR	occ	ADM OF VET AFFAIRS	CAMDEN NJ
819	43	1620 PIERCE AVE	RES	FAIR	occ	MEDINA JR GENARO	CAMDEN NJ
819	44	1622 PIERCE AVE	RES	FAIR	occ	TORRES ORLANDO	CAMDEN NJ
819	45	1624 PIERCE AVE	RES	FAIR	occ	MUNOZ JENNIFER P	CAMDEN NJ
819	46	1626 PIERCE AVE	RES	FAIR	OCC	ABED ZAYED S	BORDENTOWN NJ
819	47	1628 PIERCE AVE	RES	POOR	OCC	ABED S ABED	CAMDEN NJ
820	2	SW 18TH & HARRISON AVE	VL	X	VL	W HARGROVE RECYCLING CO INC	CAMDEN NJ
820	3	1217 NO 18TH ST	RES	FAIR	occ	DAVILA JUAN	CAMDEN NJ
820	4	1207 NO 18TH ST	RES	FAIR	occ	SANTANA LUIS ET UX	CAMDEN NJ
820	5	1201 NO 18TH ST	VL	X	VL	RIEBEL DONNA L	WASHINGTON DC
820	21	NE 17TH & PIERCE AVE	VL	X	VL	W HARGROVE RECYCLING CO INC	CAMDEN NJ
821	1	SE 18TH & HARRISON AVE	VL	X	VL	ROBLES JEANNETTE	CAMDEN NJ
821	2	ES N 18TH 340 N PIERCE	VL	X	VL	ROBLES JEANNETTE	CAMDEN NJ
821	3	1236 NO 18TH ST	VL	X	VL	ALMODOVAR CARMEN G	CAMDEN NJ
821	4	ES N 18TH 300 N PIERCE	VL	X	VL	ALMODOVAR CARMEN G	CAMDEN NJ
821	5	ES N 18TH 280 N PIERCE	VL	X	VL	CITY OF CAMDEN	CAMDEN N.J.
821	6	ES N 18TH 260 N PIERCE	VL	X	VL	CITY OF CAMDEN	CAMDEN N.J.
821	7	ES N 18TH 240 N PIERCE	VL	X	VL	CITY OF CAMDEN	CAMDEN N.J.
821	8	ES N 18TH 220 N PIERCE	VL	X	VL	CITY OF CAMDEN	CAMDEN N.J.
821	9	1224 NO 18TH ST	VL	X	VL	CITY OF CAMDEN	CAMDEN N.J.
821	10	1222 NO 18TH ST	VL	X	VL	FISHER MARY	BLACKWOOD NJ
821	11	1218 NO 18TH ST	VL	X	VL	CITY OF CAMDEN	CAMDEN NJ
821	13	ES N 18TH 120 N PIERCE	VL	X	VL	MCBRIDE ANNA	CAMDEN NJ
821	14	ES N 18TH 100 N PIERCE	VL	X	VL	CITY OF CAMDEN	CAMDEN N.J.
821	15	ES N 18TH 80 N PIERCE	VL	X	VL	CITY OF CAMDEN	CAMDEN N.J.

BLOCK	Lot	STREET	USE	COND	O/V	OWNER_NAME	OWNER_CITY
821	16	ES N 18TH 60 N PIERCE	VL	X	VL	CITY OF CAMDEN	CAMDEN N.J.
821	17	ES N 18TH 40 N PIERCE	VL	X	VL	CITY OF CAMDEN	CAMDEN N.J.
821	18	ES N 18TH 20 N PIERCE	VL	X	VL	CITY OF CAMDEN	CAMDEN N.J.
821	19	NE 18TH & PIERCE AVE	VL	X	VL	CITY OF CAMDEN	CAMDEN N.J.
821	21	SW 19TH & HARRISON AVE	VL	X	VL	RUSHWORTH JOHN H	PENNSAUKEN NJ
821	22	1243 NO 19TH ST	RES	POOR	occ	KOHLENBERG ELIZABETH ET VIR	CAMDEN NJ
821	23	1233 NO 19TH ST	VL	X	VL	KOHLENBERG CARL H JR & ELIZABETH	CAMDEN NJ
821	24	1231 NO 19TH ST	VL	X	VL	STANFORD JERRY W	PHILADELPHIA PA
821	25	1225 NO 19TH ST	RES	FAIR	occ	TRUMP KENNETH ET UX	CAMDEN NJ
821	26	1223 NO 19TH ST	SY	X	occ	TRUMP KATHLEEN F	CAMDEN NJ
821	27	WS N 19TH 120 N PIERCE	SY	X	occ	CITY OF CAMDEN	CAMDEN NJ
821	29	1215 NO 19TH ST	RES	FAIR	occ	DOMINGUEZ JULIO & LINDA	CAMDEN NJ
821	31	1209 NO 19TH ST	RES	FAIR	occ	STANLEY ROCHELLE	CAMDEN NJ
821	33	1203 NO 19TH ST	RES	FAIR	occ	DURAN ALBERT	CAMDEN NJ
821	75	1220 NO 18TH ST	VL	X	VL	SOTO PEDRO ET UX	CAMDEN NJ
821	76	1229 NO 19TH ST	RES	FAIR	occ	LOPEZ ALFONSO V & LOPEZ JULIE E	CAMDEN NJ
821	82	1235 NO 19TH ST	VL	X	VL	KOHLENBERG CARL H JR ET UX	CAMDEN NJ
821	97	1227 NO 19TH ST	RES	FAIR	OCC	TRUMP KENNETH ET UX	CAMDEN NJ
822	35	SS HARRISON 19TH TO 20TH	VL	X	VL	MATEO LUIS	CAMDEN NJ
822	39	1238 NO 19TH ST	RES	FAIR	occ	JAVIER RAFAEL	CAMDEN NJ
822	40	1240 NO 19TH ST	RES	FAIR	occ	SOLDEVILA ANGELIKA R	CAMDEN NJ
822	41	1236 NO 19TH ST	RES	FAIR	OCC	SPANN ADDLINE	CAMDEN NJ
822	42	1234 NO 19TH ST	RES	POOR	OCC	ADM VET AFFAIRS	CAMDEN NJ
822	43	1232 NO 19TH ST	RES	FAIR	OCC	RIVERA WILLIAM ET UX	CAMDEN NJ
822	44	1228 NO 19TH ST	RES	FAIR	OCC	BERRIOS LUZ E	CAMDEN NJ
822	45	1226 NO 19TH ST	RES	POOR	VB	RODRIGUEZ ELVIN	CHERRY HILL NJ
822	46	1224 NO 19TH ST	VL	X	VL	CITY OF CAMDEN	CAMDEN NJ

BLOCK	Lot	STREET	USE	COND	O/V	OWNER_NAME	OWNER_CITY
822	47	1220 NO 19TH ST	RES	POOR	occ	WEIN ROY	OLD BRIDGE NJ
822	48	1222 NO 19TH ST	VL	X	VL	CITY OF CAMDEN	CAMDEN NJ
822	59	1239 NO 20TH ST	RES	POOR	VB	RAY E F ETUX	FRANKLINVILLE NJ
822	60	1241 NO 20TH ST	RES	FAIR	occ	FELICIANO CARMEN A	CAMDEN NJ
822	61	1237 NO 20TH ST	RES	FAIR	occ	TORRES CARMEN A	CAMDEN NJ
822	62	1235 NO 20TH ST	RES	FAIR	occ	JIMENEZ FELIX	CAMDEN NJ
822	63	1233 NO 20TH ST	RES	FAIR	OCC	BARBERENA GLORIA	CAMDEN NJ
822	64	1229 NO 20TH ST	RES	FAIR	OCC	GONZALEZ DAMARIS	CAMDEN NJ
822	65	1227 NO 20TH ST	RES	FAIR	occ	PAEZ CAREN	CAMDEN NJ
822	66	1225 NO 20TH ST	RES	FAIR	occ	WIBLE FRANK	CAMDEN NJ
822	67	1221 NO 20TH ST	RES	FAIR	occ	ROSARIO DAVID	CAMDEN NJ
822	68	1223 NO 20TH ST	RES	FAIR	occ	URBINA DAVID A	CAMDEN NJ
822	79	1230 NO 19TH ST	RES	FAIR	occ	PLACENCIA ELVIS R	CAMDEN NJ
822	80	1231 NO 20TH ST	RES	FAIR	occ	CAJINA MEYLIN R	CAMDEN NJ
822	85	1903 PIERCE AVE	RES	FAIR	occ	SANCHEZ REYNALDO I	CAMDEN NJ
822	86	1905 PIERCE AVE	RES	FAIR	occ	NESMITH SHIRLEY	CAMDEN NJ
822	87	1907 PIERCE AVE	RES	FAIR	occ	TRUMP CHRISTINE	CAMDEN NJ
822	88	1909 PIERCE AVE	RES	FAIR	occ	FISHER VIRGINIA	CAMDEN NJ
822	89	1913 PIERCE AVE	RES	FAIR	occ	SHARP ARNOLD	CAMDEN NJ
822	90	1915 PIERCE AVE	RES	POOR	occ	MCNEILL TRULLA M	CAMDEN NJ
822	91	1917 PIERCE AVE	RES	FAIR	occ	LOPEZ KARLA C	CAMDEN NJ
822	92	1919 PIERCE AVE	RES	FAIR	occ	HIDALGO CIRO	CAMDEN NJ
822	98	ES N 19TH 81 S HARRISON	VL	X	VL	MATEO LUIS	CAMDEN NJ
822			VL	X	VL	MATEO LUIS	CAMDEN NJ
823	1	SE 20TH & HARRISON AVE	VL	X	VL	CITY OF CAMDEN	CAMDEN N.J.
823	2	ES N 20TH 340 N PIERCE	VL	X	VL	CITY OF CAMDEN	CAMDEN N.J.
823	3	ES N 20TH 320 N PIERCE	VL	X	VL	CITY OF CAMDEN	CAMDEN N.J.

BLOCK	Lot	STREET	USE	COND	O/V	OWNER_NAME	OWNER_CITY
823	4	ES N 20TH 300 N PIERCE	VL	X	VL	CITY OF CAMDEN	CAMDEN N.J.
823	5	1238 NO 20TH ST	RES	FAIR	occ	BOARDLEY FRANCES E	CAMDEN NJ
823	6	1240 NO 20TH ST	RES	FAIR	occ	DURAN FELIX L	CAMDEN NJ
823	7	1236 NO 20TH ST	RES	FAIR	occ	ORTIZ ANDRES ET ALS	CAMDEN NJ
823	8	1234 NO 20TH ST	RES	FAIR	occ	RIVERA WANDA	CAMDEN NJ
823	9	1232 NO 20TH ST	RES	FAIR	occ	DIAZ CLEMENTE	CAMDEN NJ
823	10	1228 NO 20TH ST	RES	FAIR	occ	HERNANDEZ ALEXANDER	CAMDEN NJ
823	11	1226 NO 20TH ST	RES	FAIR	occ	SHAMS SHIREEN	HOWELL NJ
823	12	1224 NO 20TH ST	RES	FAIR	occ	NUNEZ JUAN F	CAMDEN NJ
823	13	1220 NO 20TH ST	RES	FAIR	occ	COLON ANGEL L JR	CAMDEN NJ
823	14	1222 NO 20TH ST	RES	FAIR	occ	VELAZQUES MONSERRATE & AGUIRRE MARI	CAMDEN NJ
823	21	SW 21ST & HARRISON AVE	VL	X	VL	CITY OF CAMDEN	CAMDEN N.J.
823	22	WS N 21ST 340 N PIERCE	VL	X	VL	CITY OF CAMDEN	CAMDEN N.J.
823	23	WS N 21ST 320 N PIERCE	VL	X	VL	CITY OF CAMDEN	CAMDEN N.J.
823	24	WS N 21ST 300 N PIERCE	VL	X	VL	CITY OF CAMDEN	CAMDEN N.J.
823	25	1239 NO 21ST ST	RES	GOOD	occ	NUNEZ MARIA M & ALEXANDER	CAMDEN NJ
823	26	1241 NO 21ST ST	RES	GOOD	occ	MOTA CARMEN	CAMDEN NJ
823	27	1237 NO 21ST ST	RES	GOOD	occ	LEE DEBRISE	CAMDEN NJ
823	28	1235 NO 21ST ST	RES	FAIR	occ	ALMONTE ORLANDO & JIMENEZ MARITZA	CAMDEN NJ
823	29	1233 NO 21ST ST	RES	GOOD	occ	ESPINAL RAMON	CAMDEN NJ
823	30	1229 NO 21ST ST	RES	GOOD	occ	CABA JOSE	CAMDEN NJ
823	31	1227 NO 21ST ST	RES	GOOD	OCC	HERNANDEZ LORENZO	CAMDEN NJ
823	32	1225 NO 21ST ST	RES	FAIR	OCC	NUNEZ LLC	CHERRY HILL NJ
823	33	1221 NO 21ST ST	RES	FAIR	OCC	ABED SUDKY ABED	CAMDEN NJ
823		I	RES	FAIR	occ	NUNEZ LLC	CHERRY HILL NJ
823	78	1231 NO 21ST ST	RES	GOOD	occ	FORTUNA LEONIDAS A	CAMDEN NJ
823	79	1230 NO 20TH ST	RES	GOOD	occ	MENDOZA NORGARIA	CAMDEN NJ

BLOCK	Lot	STREET	USE	COND	O/V	OWNER_NAME	OWNER_CITY
823	81	ES N 20TH 296 N PIERCE	VL	X	VL	CITY OF CAMDEN	CAMDEN N.J.
823	82	WS N 21ST 296 N PIERCE	VL	X	VL	CITY OF CAMDEN	CAMDEN N.J.
823	98	2003 PIERCE AVE	RES	POOR	occ	MURRAY, EVELYN E	CAMDEN N.J.
823	99	2005 PIERCE AVE	RES	FAIR	occ	SANTIAGO ROLANDO & MADELINE	MULLICA HILL NJ
823	100	2007 PIERCE AVE	RES	FAIR	occ	RAMIREZ HECTOR R	CAMDEN NJ
823	101	2009 PIERCE AVE	RES	POOR	VB	BRYANT CLARENCE & REGINA	CAMDEN NJ
823	102	2013 PIERCE AVE	RES	FAIR	OCC	KENDALL ALEXANDER L & CARMEN E	CAMDEN NJ
823	103	2015 PIERCE AVE	RES	FAIR	OCC	BAUTISTA NURIS M	MERCHANTVILLE NJ
823	104	2017 PIERCE AVE	RES	FAIR	occ	TORRES MANUEL & FIORDALIZA	CAMDEN NJ
823	105	2019 PIERCE AVE	RES	FAIR	occ	HOUSTON KYM	CAMDEN NJ
824	6	ES N 17TH 100 N WAYNE AVE	GDN	X	occ	BUCKMAN ROBERT M SR ET UX	CAMDEN NJ
824	12	1123 N 18TH ST	VL	X	VL	CAMDEN COUNTY OEO	CAMDEN NJ
824	13	1115 NO 18TH ST	RES	FAIR	occ	VASQUEZ SONIA Y	CAMDEN NJ
824	14	1117 NO 18TH ST	RES	FAIR	occ	DUFFIN JOSEPH D JR & ADA STEINMETZ	MOORESTOWN NJ
824	16	NW 18TH & WAYNE AVE	SY	X	occ	STUART JAMES W & MEDLOCK DOROTHY V	SEWELL NJ
824	17	1103 NO 18TH ST	RES	FAIR	occ	STUART JAMES W & MEDLOCK DOROTHY V	SEWELL NJ
824	18	1122 NO 17TH ST	RES	FAIR	occ	TIRADO EZEQUIEL	CAMDEN NJ
824	19	SW 17TH & PIERCE ST	INST	GOOD	OCC	CCCOEO	CAMDEN NJ
824	24	1113 NO 18TH ST	RES	FAIR	OCC	COLLADO EDWIN	CAMDEN NJ
824	25	1111 NO 18TH ST	RES	FAIR	occ	GROSS DAVID	BROOKLYN NY
824	26	1109 NO 18TH ST	RES	FAIR	occ	MERCADO JOSE A	CAMDEN NJ
824	27	1107 NO 18TH ST	SY	X	OCC	OJEDA RAFAEL & ANGELICA	CAMDEN NJ
824	28	1105 NO 18TH ST	RES	FAIR	OCC	RUIZ NANCY	CAMDEN NJ
824	29	1104 NO 17TH ST	RES	FAIR	occ	MARTINEZ IVONNE E	CAMDEN NJ
824	30	1106 NO 17TH ST	RES	FAIR	occ	FORTIS MARILYN	CAMDEN NJ
824	31	1121 NO 18TH ST	RES	FAIR	occ	SANTIAGO ALDOFO & TERESA ROSA	CAMDEN NJ
824	32	1119 NO 18TH ST	RES	FAIR	OCC	FRANK ROBERT	BROOKLYN NY

BLOCK	Lot STREET	USE	COND	O/V	OWNER_NAME	OWNER_CITY
825	1 SE 18TH & PIERCE AVE	VL	X	VL	GED 3 LLC	CHERRY HILL NJ
825	2 ES N 18TH 360 N WAYNE AVE	VL	X	VL	GED 3 LLC	CHERRY HILL NJ
825	3 ES N 18TH 340 N WAYNE AVE	VL	X	VL	ABI-KHAIR ALICE G	MARLTON NJ
825	4 Included in Tax records of Lot 3	VL	X	VL	ABI-KHAIR ALICE G	MARLTON NJ
825	5 ES N 18TH 300 N WAYNE AVE	VL	X	VL	TAYLOR RICKIE	SICKLERVILLE NJ
825	6 ES N 18TH 280 N WAYNE AVE	VL	X	VL	TAYLOR RICKIE	SICKLERVILLE NJ
825	7 ES N 18TH 260 N WAYNE AVE	VL	X	VL	TAYLOR RICKIE	SICKLERVILLE NJ
825	8 ES N 18TH 240 N WAYNE AVE	VL	X	VL	TAYLOR RICKIE	SICKLERVILLE NJ
825	9 ES N 18TH 220 N WAYNE AVE	VL	X	VL	TAYLOR RICKIE	SICKLERVILLE NJ
825	10 1126 NO 18TH ST	RES	FAIR	occ	ABED ABED S	CAMDEN NJ
825	11 1124 NO 18TH ST	RES	FAIR	occ	ORTIZ EVA LYDIA	CAMDEN NJ
825	12 1120 NO 18TH ST	RES	FAIR	occ	FERRER LAURA O	CAMDEN NJ
825	13 1118 NO 18TH ST	RES	FAIR	occ	PLACENCIA DOMINGO A	CAMDEN NJ
825	14 1116 NO 18TH ST	RES	FAIR	occ	ABED ZAYED S	BORDENTOWN NJ
825	15 1114 NO 18TH ST	RES	FAIR	occ	VAZQUEZ FIGUEROA CARMEN I	CAMDEN NJ
825	16 1110 NO 18TH ST	RES	FAIR	occ	MIAH NURUNNAHAR	BRONX NY
825	17 1108 NO 18TH ST	RES	FAIR	occ	LANE DENISE & JERRY	CAMDEN NJ
825	18 1106 NO 18TH ST	RES	FAIR	occ	FORTUNA MELIDO	CAMDEN NJ
825	19 1104 NO 18TH ST	RES	FAIR	occ	ROSAS EVETTE	CAMDEN NJ
825	20 1100 NO 18TH ST	RES	FAIR	occ	DURAN LUIS ALBERTO & GARCIA DIANA	CAMDEN NJ
825	21 1153 NO 19TH ST	RES	FAIR	occ	VARTANOV ROBERT	NEPTUNE NJ
825	23 1147 NO 19TH ST	RES	FAIR	occ	SERRANO VICTOR M ET UX	CAMDEN NJ
825	26 1143 NO 19TH ST	RES	FAIR	occ	GIBBONS JOYCE	CAMDEN NJ
825	27 WS N 19TH 260 N WAYNE AVE	SY	X	OCC	GIBBONS, JOYCE	CAMDEN, N J
825	29 1131 NO 19TH ST	RES	FAIR	OCC	ORTIZ MARIO ET UX	MARLTON NJ
825	31 1127 NO 19TH ST	RES	FAIR	OCC	CABA ARIDIO	CAMDEN NJ
825	32 1123 NO 19TH ST	RES	FAIR	OCC	BRITT MARGARET ANN	CAMDEN NJ

BLOCK	Lot	STREET	USE	COND	O/V	OWNER_NAME	OWNER_CITY
825	33	1121 NO 19TH ST	RES	FAIR	occ	ECKMAN ROBERT C & EVELYN M	CAMDEN NJ
825	34	1117 NO 19TH ST	RES	FAIR	occ	ESTATE OF MARY V KENNEDY C/O	CAMDEN NJ
825	35	1113 NO 19TH ST	RES	FAIR	occ	DEL VALLE EMANUEL	CAMDEN NJ
825	36	1111 NO 19TH ST	RES	POOR	VB	HUDACK M J	CAMDEN NJ
825	37	WS N 19TH 60 N WAYNE AVE	VL	X	VL	MANIRE CHRISTOPHER ET AL	CAMDEN NJ
825	38	1105 NO 19TH ST	VL	X	VL	MANIRE CHRISTOPHER ET AL	CAMDEN NJ
825	39	WS N 19TH 20 N WAYNE AVE	VL	X	VL	MANIRE CHRISTOPHER ET AL	CAMDEN NJ
825	40	NW 19TH & WAYNE AVE	VL	X	VL	MANIRE CHRISTOPHER ET AL	CAMDEN NJ
825	84	1122 NO 18TH ST	RES	FAIR	occ	MOLINA LUIS A	CAMDEN NJ
825	85	1102 NO 18TH ST	СОМ	FAIR	occ	NUNEZ LLC	CHERRY HILL NJ
825	86	1112 NO 18TH ST	RES	FAIR	OCC	MIAH NURUNNAHAR	BRONX NY
825	87	1125 NO 19TH ST	RES	FAIR	OCC	DOSS ROSE	CAMDEN NJ
825	88	1115 NO 19TH ST	RES	FAIR	occ	SANCHEZ CRISTOBAL	CAMDEN NJ
826	41	1928 PIERCE AVE	RES	FAIR	OCC	FERNANDEZ DAMARIS A	CAMDEN NJ
826	42	1922 PIERCE AVE	RES	FAIR	OCC	MERCADO PABLO & VAZQUEZ NORMA	CAMDEN NJ
826	43	1916 PIERCE AVE	RES	FAIR	OCC	GRIZ BRENDA LOBOS	CAMDEN NJ
826	44	1910 PIERCE AVE	RES	FAIR	occ	CHURCH KATHLEEN	PASADENA CA
826	45	1904 PIERCE AVE	RES	GOOD	OCC	DOBBINS ELSIE M ET AL	CAMDEN NJ
826	46	1142 NO 19TH ST	RES	FAIR	OCC	SCHMIDT RICHARD ET UX	CAMDEN NJ
826	48	1132 NO 19TH ST	RES	FAIR	OCC	CINTRON JUSTO R & VARGAS JULIA	CAMDEN NJ
826	51	1118 NO 19TH ST	RES	GOOD	occ	STILL D M ET UX	CAMDEN NJ
826	53	1116 NO 19TH ST	RES	GOOD	OCC	RYAN DESMOND ET UX	CAMDEN NJ
826	54	ES N 19TH 120 N WAYNE AVE	SY	X	OCC	PINEIRO ROSA & MARRERO WILSON	CAMDEN NJ
826	55	1110 NO 19TH ST	RES	FAIR	occ	PINEIRO ROSA & MARRERO WILSON	CAMDEN NJ
826	56	1108 NO 19TH ST	RES	FAIR	OCC	KLEIN YEHUDA	CAMDEN NJ
826	57	1106 NO 19TH ST	RES	FAIR	OCC	TWIGGS WAL TRENA	CAMDEN NJ
826	58	1104 NO 19TH ST	RES	FAIR	OCC	VASQUEZ CARLOS	CAMDEN NJ

BLOCK	Lot	STREET	USE	COND	O/V	OWNER_NAME	OWNER_CITY
826	59	ES N 19TH 20 N WAYNE AVE	SY	X	OCC	VASQUEZ CARLOS	CAMDEN NJ
826	60	NE 19TH & WAYNE AVE	SY	X	occ	VASQUEZ CARLOS	CAMDEN NJ
826	66	1139 NO 20TH ST	RES	FAIR	occ	DIEHL FREDERICK W	CAMDEN NJ
826	67	1135 NO 20TH ST	RES	FAIR	occ	RODRIGUEZ EDUVIGIS A & AQUILERA DIN	CAMDEN NJ
826	68	1133 NO 20TH ST	RES	FAIR	occ	NUNEZ ESMERITO ANTONIO	CAMDEN NJ
826	69	1131 NO 20TH ST	RES	FAIR	occ	RODRIGUEZ EDUVIGIS A	CAMDEN NJ
826	70	1127 NO 20TH ST	RES	FAIR	OCC	CORBITT JOAN	CAMDEN NJ
826	71	1125 NO 20TH ST	RES	FAIR	OCC	RODRIGUEZ FREDDIS A	CAMDEN NJ
826	72	1121 NO 20TH ST	RES	POOR	VB	ROMAN EDWIN	CAMDEN NJ
826	73	1119 NO 20TH ST	RES	FAIR	occ	LOPEZ GENARO & EVELYN	CAMDEN NJ
826	75	WS N 20TH 100 N WAYNE AVE	SY	X	occ	LOPEZ GENARO & EVELYN	CAMDEN NJ
826	76	WS N 20TH 80 N WAYNE AVE	SY	X	OCC	LOPEZ GENARO & EVELYN	CAMDEN NJ
826	78	1103 NO 20TH ST	IND	FAIR	occ	LOPEZ GENARO & LOPEZ JOSE LUIS	CAMDEN NJ
826	80	1101 NO 20TH ST	IND	FAIR	OCC	LOPEZ GENARO & LOPEZ JOSE L	CAMDEN NJ
826	81	1137 NO 20TH ST	RES	FAIR	occ	PLACENCIA LUZ MARIA	CAMDEN NJ
826	82	1129 NO 20TH ST	RES	FAIR	OCC	VALERIO PAULINO M & CABA MARIA	CAMDEN NJ
826	83	1123 NO 20TH ST	RES	FAIR	occ	MOORE DENEEN	CAMDEN NJ
827	1	1152 NO 20TH ST	VL	X	VL	CITY OF CAMDEN	CAMDEN NJ
827	3	1148 NO 20TH ST	RES	FAIR	OCC	ARROLIGA BAYARDO	WOODLYNNE NJ
827	4	1146 NO 20TH ST	RES	FAIR	occ	CRAMER HILL PROPERTY INVESTMENTS IN	COLLINGSWOOD NJ
827	5	1142 NO 20TH ST	RES	FAIR	occ	CRESPO CRUZITA M	CAMDEN NJ
827	6	1140 NO 20TH ST	RES	FAIR	OCC	DEFLORIO RUTH	CAMDEN NJ
827	7	1138 NO 20TH ST	RES	FAIR	OCC	CABAN MARIA	CAMDEN NJ
827	8	1134 NO 20TH ST	RES	FAIR	OCC	PEREZ NERIDAN	CAMDEN NJ
827	9	1132 NO 20TH ST	RES	FAIR	OCC	RIVERA ARACELIO	CAMDEN NJ
827	10	1128 NO 20TH ST	RES	FAIR	OCC	MINIER JOVANNY	BRONX NY
827	11	1126 NO 20TH ST	RES	FAIR	OCC	SMITH CATHELENE & SHAWN DANIEL	CAMDEN NJ

BLOCK	Lot	STREET	USE	COND	O/V	OWNER_NAME	OWNER_CITY
827	12	1122 NO 20TH ST	RES	FAIR	occ	DIGGS, T ETUX	CAMDEN NJ
827	13	1118 NO 20TH ST	RES	FAIR	occ	ABREU JOSE A	CAMDEN NJ
827	14	1116 NO 20TH ST	RES	FAIR	occ	ABREUFERNANDEZ EDWIN F	CAMDEN NJ
827	15	1114 NO 20TH ST	RES	FAIR	occ	DEFINITIVE PROPERTIES LLC	OAKLYN NJ
827	16	1110 NO 20TH ST	RES	FAIR	occ	ROSENDO TRIMINIO & MARITZA	CAMDEN NJ
827	17	1108 NO 20TH ST	RES	FAIR	occ	PLACENCIA RAMON	CAMDEN NJ
827	18	1106 NO 20TH ST	RES	FAIR	OCC	PLACENCIA EDDY F & ABREU JOSE A	PENNSAUKEN NJ
827	19	1102 NO 20TH ST	RES	FAIR	OCC	RODRIGUEZ ANTONIO & EDUVIGAS	CAMDEN NJ
827	20	1100 NO 20TH ST	RES	FAIR	occ	ZAYED ABED S	BORDENTOWN NJ
827	21	1155 NO 21ST ST	RES	POOR	occ	RIVERA WILLIAM & GARCIA TOMASITA	CAMDEN NJ
827	23	1149 NO 21ST ST	RES	FAIR	occ	MOORING TAX ASSET GROUP LLC	CAMDEN NJ
827	25	1143 NO 21ST ST	RES	FAIR	occ	MARTINEZ FELIX	PENNSAUKEN NJ
827	27	WS N 21ST 260 N WAYNE AVE	SY	X	occ	MARTINEZ FELIX	PENNSAUKEN NJ
827	28	WS N 21ST 240 N WAYNE AVE	SY	X	occ	MARTINEZ FELIX	PENNSAUKEN NJ
827	29	WS N 21ST 220 N WAYNE AVE	SY	X	occ	NUNEZ KILMA & MIRANDA RAFAEL W	CAMDEN NJ
827	30	WS N 21ST 200 N WAYNE AVE	SY	X	occ	NUNEZ KILMA & MIRANDA RAFAEL W	CAMDEN NJ
827	31	WS N 21ST 180 N WAYNE AVE	SY	X	occ	NUNEZ KILMA & MIRANDA RAFAEL W	CAMDEN NJ
827	32	1117 NO 21ST ST	RES	FAIR	occ	NUNEZ KILMA & MIRANDA RAFAEL W	CAMDEN NJ
827	33	1115 NO 21ST ST	RES	GOOD	occ	HILL S S ET UX	CAMDEN NJ
827	34	1111 NO 21ST ST	RES	FAIR	occ	RUIZ AUDELIZ	PENNSAUKEN NJ
827	35	1101 NO 21ST ST	RES	FAIR	occ	RODRIGUEZ AUGUSTO	CAMDEN NJ
827	74	1130 NO 20TH ST	RES	FAIR	occ	LUCAS OSCAR	CAMDEN NJ
827	75	1136 NO 20TH ST	RES	FAIR	OCC	ROMAN JOSE A	CAMDEN NJ
827	76	1144 NO 20TH ST	RES	FAIR	occ	JIMENEZ DIEZ LAURA G	CAMDEN NJ
827	77	1104 NO 20TH ST	RES	FAIR	OCC	MORALES RAUL	CAMDEN NJ
827	78	1112 NO 20TH ST	RES	FAIR	OCC	LOPEZ GENARO R	CAMDEN NJ
827	79	1120 NO 20TH ST	RES	FAIR	occ	SMITH DANIEL ET UX	CAMDEN NJ

BLOCK	Lot	STREET	USE	COND	O/V	OWNER_NAME	OWNER_CITY
827	80	1103 NO 21ST ST	RES	FAIR	OCC	THOMPSON AIDA	CAMDEN NJ
827	81	1105 NO 21ST ST	RES	FAIR	OCC	BOBSON RITA A	CAMDEN NJ
827	82	1107 NO 21ST ST	RES	FAIR	occ	SUY SAMET & BRELLE JANET A	CAMDEN NJ
827	83	1109 NO 21ST ST	RES	FAIR	occ	ROBINSON RENEE	NEWARK NJ
828	41	1256 NO 21ST ST	RES	FAIR	occ	SANCHEZ JOSE A	CAMDEN NJ
828	42	1254 NO 21ST ST	RES	FAIR	occ	SANCHEZ JOSE & ALEJANDRINA	CAMDEN NJ
828	43	1250 NO 21ST ST	RES	FAIR	OCC	BENITEZ EDWARD	CAMDEN NJ
828	44	1248 NO 21ST ST	RES	FAIR	OCC	ARACENA FRANCISCO ANTONIO	CAMDEN NJ
828	45	1244 NO 21ST ST	RES	FAIR	occ	NUNEZ LUIS FRANCISCO	CAMDEN NJ
828	46	1242 NO 21ST ST	RES	FAIR	occ	RAMIREZ HECTOR	CAMDEN NJ
828	47	1238 NO 21ST ST	RES	FAIR	occ	RODRIGUEZ AUGUSTO	CAMDEN NJ
828	48	1236 NO 21ST ST	RES	FAIR	occ	JIMENEZ FELIX A	CAMDEN NJ
828	49	1234 NO 21ST ST	RES	FAIR	occ	GOMEZ BADILIO	CAMDEN NJ
828	50	1228 NO 21ST ST	RES	FAIR	occ	SHAW CLEVELAND ET UX	CAMDEN N.J.
828	51	1226 NO 21ST ST	RES	FAIR	occ	NUNEZ LLC	CHERRY HILL NJ
828	52	1224 NO 21ST ST	RES	FAIR		STARTS HARRY II ET UX	CAMDEN N.J.
828	53	1220 NO 21ST ST	RES	FAIR	occ	UNEZ LINUNEZ LUIS & JACQUELINE	CAMDEN NJ
828	54	1218 NO 21ST ST	RES	FAIR	occ	CLINTRON REYNOLDO ETUX	CAMDEN NJ
828	55	1214 NO 21ST ST	RES	FAIR	occ	PLACENCIA JOSE	CAMDEN NJ
828	56	1212 NO 21ST ST	RES	FAIR	occ	NUNEZ LLC	CHERRY HILL NJ
828	57	1210 NO 21ST ST	RES	FAIR	occ	LEBRON MILAGRO A & JUANITA	CAMDEN NJ
828	58	1204 NO 21ST ST	RES	FAIR	occ	RIVERA ANTONIO 3RD ET ALS	CAMDEN NJ
828	59	1251 NO 22ND ST	RES	FAIR	occ	VAZQUEZ LEONILDA & RIVERA ZULMA G	CAMDEN NJ
828	60	1249 NO 22ND ST	RES	FAIR	occ	RAMINEZ PALMIRA	CAMDEN NJ
828	61	1247 NO 22ND ST	RES	FAIR	OCC	BERRIOS SONIA & RUIZ DAGMARIS	CAMDEN NJ
828	62	1245 NO 22ND ST	RES	POOR	VB	SNYDER E DANIEL	CAMDEN NJ
828	63	1241 NO 22ND ST	RES	FAIR	OCC	KEOUGHAN MARTIN	COLLINGSWOOD NJ

BLOCK	Lot	STREET	USE	COND	O/V	OWNER_NAME	OWNER_CITY
828	64	1239 NO 22ND ST	RES	FAIR	occ	ABED ABED	CAMDEN NJ
828	65	1237 NO 22ND ST	RES	FAIR	occ	SECY OF HUD	CAMDEN NJ
828	67	1231 NO 22ND ST	RES	FAIR	occ	DEJESUS ELIEZER	CAMDEN NJ
828	68	1229 NO 22ND ST	RES	FAIR	occ	HERNANDEZ RAMON A	OAKLYN NJ
828	69	1225 NO 22ND ST	RES	POOR	VB	CABAS MADELINE	PENNSAUKEN NJ
828	70	1223 NO 22ND ST	RES	POOR	occ	RUIZ AUDELIZ	PENNSAUKEN NJ
828	71	1219 NO 22ND ST	RES	FAIR	OCC	NUNEZ CELESTINO	LAKELAND, FL
828	72	1217 NO 22ND ST	RES	FAIR	occ	POLANCO LEONARDA	CAMDEN NJ
828	73	1213 NO 22ND ST	RES	FAIR	occ	NUNEZ ALEXANDER & MARIA	CAMDEN NJ
828	75	2117 PIERCE AVE	RES	POOR	VB	CONCEPTS IN FOAM INC	CAMDEN NJ
828	82	1202 NO 21ST ST	RES	FAIR	occ	SALCEDO CECILIO A	CAMDEN NJ
828	83	1206 NO 21ST ST	RES	FAIR	occ	CARDONA ZORIELIE A	CAMDEN NJ
828	84	1208 NO 21ST ST	RES	FAIR	occ	NUNEZ LLC	CHERRY HILL NJ
828	85	1216 NO 21ST ST	RES	POOR	VB	WILSON RANDOLPH	SWEDESBORO NJ
828	86	1222 NO 21ST ST	RES	FAIR	occ	ROSA LUIS ET AL	CAMDEN N.J.
828	87	1240 NO 21ST ST	RES	FAIR	occ	SOLIS LUIS A & SOCORRO	CAMDEN NJ
828	88	1246 NO 21ST ST	RES	FAIR	occ	NUNEZ LUIS	CAMDEN NJ
828	89	1252 NO 21ST ST	RES	FAIR	OCC	SERRANO ALBERTO	CAMDEN NJ
828	91	1215 NO 22ND ST	RES	FAIR	occ	DURAN CHRISTIAN	CHERRY HILL NJ
828	92	1221 NO 22ND ST	RES	FAIR	occ	BAILEY SHIRLEY K	CAMDEN NJ
828	93	1227 NO 22ND ST	RES	FAIR	occ	PAGAN JONATHAN JOHN SR	CAMDEN NJ
828	94	1235 NO 22ND ST	RES	FAIR	occ	PICHARDO ALBERTO A	CAMDEN NJ
828	95	1243 NO 22ND ST	RES	FAIR	OCC	LAGUAL ROBERTO	CAMDEN NJ
828	96	1253 NO 22ND ST	RES	FAIR	OCC	VEGA JORGE LUIS	CAMDEN NJ
829	1	SE 22ND & HARRISON AVE	PARK	X	OCC	CITY OF CAMDEN	CAMDEN N.J.
829	2	ES N 22ND 360 N PIERCE	PARK	X	occ	CITY OF CAMDEN	CAMDEN N.J.
829	3	ES N 22ND 340 N PIERCE	PARK	X	occ	CITY OF CAMDEN	CAMDEN N.J.

BLOCK	Lot	STREET	USE	COND	O/V	OWNER_NAME	OWNER_CITY
829	4	ES N 22ND 320 N PIERCE	PARK	Χ	OCC	CITY OF CAMDEN	CAMDEN N.J.
829	5	ES N 22ND 300 N PIERCE	PARK	X	occ	CITY OF CAMDEN	CAMDEN N.J.
829	6	ES N 22ND 280 N PIERCE	PARK	X	occ	CITY OF CAMDEN	CAMDEN N.J.
829	7	ES N 22ND 260 N PIERCE	PARK	X	occ	CITY OF CAMDEN	CAMDEN N.J.
829	8	ES N 22ND 240 N PIERCE	PARK	X	occ	CITY OF CAMDEN	CAMDEN N.J.
829	9	ES N 22ND 220 N PIERCE	PARK	X	occ	CITY OF CAMDEN	CAMDEN N.J.
829	10	ES N 22ND 200 N PIERCE	PARK	X	OCC	CITY OF CAMDEN	CAMDEN N.J.
829	11	ES N 22ND 180 N PIERCE	PARK	X	OCC	CITY OF CAMDEN	CAMDEN N.J.
829	12	ES N 22ND 160 N PIERCE	PARK	X	occ	CITY OF CAMDEN	CAMDEN N.J.
829	13	ES N 22ND 140 N PIERCE	PARK	X	occ	CITY OF CAMDEN	CAMDEN N.J.
829	14	ES N 22ND 120 N PIERCE	PARK	X	occ	CITY OF CAMDEN	CAMDEN N.J.
829	15	ES N 22ND 100 N PIERCE	PARK	X	occ	CITY OF CAMDEN	CAMDEN NJ
829	16	1212 NO 22ND ST	RES	GOOD	occ	MALDONADO ANGEL L & LUZ	CAMDEN NJ
829	19	1200 NO 22ND ST	RES	POOR	VB	JOSE WILLIAM	CAMDEN NJ
829	20	SW 23RD & HARRISON AVE	PARK	X	OCC	CITY OF CAMDEN	CAMDEN N.J.
829	21	WS N 23RD 360 N PIERCE	PARK	X	occ	CITY OF CAMDEN	CAMDEN N.J.
829	22	WS N 23RD 340 N PIERCE	PARK	X	occ	CITY OF CAMDEN	CAMDEN N.J.
829	23	WS N 23RD 320 N PIERCE	PARK	X	OCC	CITY OF CAMDEN	CAMDEN N.J.
829	24	WS N 23RD 300 N PIERCE	PARK	X	occ	CITY OF CAMDEN	CAMDEN N.J.
829	25	WS N 23RD 280 N PIERCE	PARK	X	OCC	CITY OF CAMDEN	CAMDEN N.J.
829	26	WS N 23RD 260 N PIERCE	PARK	X	occ	CITY OF CAMDEN	CAMDEN N.J.
829	27	WS N 23RD 240 N PIERCE	PARK	X	OCC	CITY OF CAMDEN	CAMDEN N.J.
829	28	WS N 23RD 220 N PIERCE	PARK	X	OCC	CITY OF CAMDEN	CAMDEN N.J.
829	29	WS N 23RD 200 N PIERCE	PARK	X	OCC	CITY OF CAMDEN	CAMDEN N.J.
829	30	WS N 23RD 180 N PIERCE	PARK	X	OCC	CITY OF CAMDEN	CAMDEN N.J.
829	31	WS N 23RD 160 N PIERCE	PARK	X	OCC	CITY OF CAMDEN	CAMDEN NJ
829	32	WS N 23RD 140 N PIERCE	PARK	X	occ	CITY OF CAMDEN	CAMDEN NJ

BLOCK	Lot	STREET	USE	COND	O/V	OWNER_NAME	OWNER_CITY
829	33	WS N 23RD 120 N PIERCE	PARK	Χ	occ	CITY OF CAMDEN	CAMDEN NJ
829	34	WS N 23RD 100 N PIERCE	PARK	Χ	occ	CITY OF CAMDEN	CAMDEN N.J.
829	35	WS N 23RD 80 N PIERCE	PARK	X	occ	CITY OF CAMDEN	CAMDEN NJ
829	36	WS N 23RD 60 N PIERCE	PARK	X	occ	CITY OF CAMDEN	CAMDEN NJ
829	37	WS N 23RD 40 N PIERCE	PARK	X	occ	CITY OF CAMDEN	CAMDEN NJ
829	38	WS N 23RD 20 N PIERCE	PARK	X	occ	CITY OF CAMDEN	CAMDEN NJ
829	39	NW 23RD & PIERCE AVE	PARK	X	OCC	CITY OF CAMDEN	CAMDEN NJ
829	82	2211 PIERCE AVE	RES	GOOD	occ	MARIN CARMEN & GONZALEZ SANTOS	CAMDEN NJ
830	40	SE 23RD & HARRISON AVE	PARK	X	occ	CITY OF CAMDEN	CAMDEN NJ
830	41	ES N 23RD 360 N PIERCE	PARK	X	occ	CITY OF CAMDEN	CAMDEN NJ
830	42	ES N 23RD 340 N PIERCE	PARK	X	occ	CITY OF CAMDEN	CAMDEN NJ
830	43	ES N 23RD 320 N PIERCE	PARK	X	occ	CITY OF CAMDEN	CAMDEN NJ
830	44	ES N 23RD 300 N PIERCE	PARK	X	occ	CITY OF CAMDEN	CAMDEN NJ
830	45	ES N 23RD 280 N PIERCE	PARK	X	occ	CITY OF CAMDEN	CAMDEN NJ
830	46	ES N 23RD 260 N PIERCE	PARK	X	occ	CITY OF CAMDEN	CAMDEN NJ
830	47	ES N 23RD 240 N PIERCE	PARK	X	occ	CITY OF CAMDEN	CAMDEN N.J.
830	48	ES N 23RD 220 N PIERCE	PARK	X	occ	CITY OF CAMDEN	CAMDEN N.J.
830	49	ES N 23RD 200 N PIERCE	PARK	X	occ	CITY OF CAMDEN	CAMDEN NJ
830	50	ES N 23RD 180 N PIERCE	PARK	X	occ	CITY OF CAMDEN	CAMDEN N.J.
830	51	ES N 23RD 160 N PIERCE	PARK	X	occ	CITY OF CAMDEN	CAMDEN N.J.
830	52	ES N 23RD 140 N PIERCE	PARK	X	occ	CITY OF CAMDEN	CAMDEN N.J.
830	53	ES N 23RD 120 N PIERCE	PARK	X	occ	CITY OF CAMDEN	CAMDEN N.J.
830	54	ES N 23RD 100 N PIERCE	PARK	X	occ	CITY OF CAMDEN	CAMDEN N.J.
830	55	ES N 23RD 80 N PIERCE	PARK	Χ	occ	CITY OF CAMDEN	CAMDEN N.J.
830	56	ES N 23RD 60 N PIERCE	PARK	X	occ	CITY OF CAMDEN	CAMDEN N.J.
830	57	ES N 23RD 40 N PIERCE	PARK	X	occ	CITY OF CAMDEN	CAMDEN N.J.
830	58	ES N 23RD 20 N PIERCE	PARK	X	occ	CITY OF CAMDEN	CAMDEN N.J.

BLOCK	Lot	STREET	USE	COND	O/V	OWNER_NAME	OWNER_CITY
830	59	NE 23RD & PIERCE AVE	PARK	X	occ	CITY OF CAMDEN	CAMDEN N.J.
830	60	SW 24TH & HARRISON AVE	PARK	X	occ	CITY OF CAMDEN	CAMDEN N.J.
830	61	WS N 24TH 360 N PIERCE	PARK	X	occ	CITY OF CAMDEN	CAMDEN N.J.
830	62	WS N 24TH 340 N PIERCE	PARK	X	occ	CITY OF CAMDEN	CAMDEN N.J.
830	63	WS N 24TH 320 N PIERCE	PARK	X	occ	CITY OF CAMDEN	CAMDEN N.J.
830	64	WS N 24TH 300 N PIERCE	PARK	X	occ	CITY OF CAMDEN	CAMDEN N.J.
830	65	WS N 24TH 280 N PIERCE	PARK	X	OCC	CITY OF CAMDEN	CAMDEN N.J.
830	66	WS N 24TH 260 N PIERCE	PARK	X	OCC	CITY OF CAMDEN	CAMDEN N.J.
830	67	WS N 24TH 240 N PIERCE	PARK	X	occ	CITY OF CAMDEN	CAMDEN N.J.
830	68	WS N 24TH 220 N PIERCE	PARK	X	occ	CITY OF CAMDEN	CAMDEN N.J.
830	69	WS N 24TH 200 N PIERCE	PARK	X	occ	CITY OF CAMDEN	CAMDEN N.J.
830	70	WS N 24TH 180 N PIERCE	PARK	X	occ	CITY OF CAMDEN	CAMDEN N.J.
830	71	WS N 24TH 160 N PIERCE	PARK	X	occ	CITY OF CAMDEN	CAMDEN N.J.
830	72	WS N 24TH 140 N PIERCE	PARK	X	occ	CITY OF CAMDEN	CAMDEN N.J.
830	73	WS N 24TH 120 N PIERCE	PARK	X	OCC	CITY OF CAMDEN	CAMDEN N.J.
830	74	WS N 24TH 100 N PIERCE	PARK	X	occ	CITY OF CAMDEN	CAMDEN N.J.
830	75	WS N 24TH 80 N PIERCE	PARK	X	occ	CITY OF CAMDEN	CAMDEN N.J.
830	76	WS N 24TH 60 N PIERCE AVE	PARK	X	OCC	CITY OF CAMDEN	CAMDEN N.J.
830	77	WS N 24TH 40 N PIERCE AVE	PARK	X	OCC	CITY OF CAMDEN	CAMDEN N.J.
830	78	WS N 24TH 20 N PIERCE AVE	PARK	X	occ	CITY OF CAMDEN	CAMDEN N.J.
830	79	NW 24TH & PIERCE AVE	PARK	X	occ	CITY OF CAMDEN	CAMDEN, N J
831	1	SE 24TH & HARRISON AVE	VL	X	VL	FELICIANO PEDRO & TROCHE JOSE A	CAMDEN NJ
831	2	1238 NO 24TH ST	VL	X	VL	FELICIANO PEDRO & TROCHE JOSE A	CAMDEN NJ
831	3	ES N 24TH 220 N PIERCE	VL	X	VL	CITY OF CAMDEN	CAMDEN N.J.
831	4	1220 NO 24TH ST	VL	X	VL	CITY OF CAMDEN	CAMDEN NJ
831	5	1214 NO 24TH ST	VL	X	VL	CITY OF CAMDEN	CAMDEN NJ
831	7	1206 NO 24TH ST	VL	X	VL	CITY OF CAMDEN	CAMDEN NJ

BLOCK	Lot	STREET	USE	COND	O/V	OWNER_NAME	OWNER_CITY
831	8	SW 25TH & HARRISON AVE	SY	X	OCC	SANDOVAL LUIS G	CAMDEN NJ
831	9	1245 NO 25TH ST	RES	POOR	occ	SANDOVAL LUIS G & NORMA	CAMDEN NJ
831	11	WS N 25TH 260 N PIERCE	VL	X	VL	CITY OF CAMDEN	CAMDEN N.J.
831	12	WS N 25TH 240 N PIERCE	VL	X	VL	CITY OF CAMDEN	CAMDEN N.J.
831	13	WS N 25TH 220 N PIERCE	VL	X	VL	CITY OF CAMDEN	CAMDEN N.J.
831	16	1219 NO 25TH ST	RES	POOR	occ	SERRANO JULIO	CAMDEN NJ
831	18	1211 NO 25TH ST	RES	POOR	OCC	SLATON CHARLES	CAMDEN NJ
831	19	1209 NO 25TH ST	RES	FAIR	OCC	LIVINGSTONE MILTON L	OAKLYN NJ
831	21	WS N 25TH 20 N PIERCE	VL	X	VL	CITY OF CAMDEN	CAMDEN NJ
831	22	NW 25TH & PIERCE AVE	VL	X	VL	CITY OF CAMDEN	CAMDEN NJ
831	53	WS N 25TH 300 N PIERCE	VL	X	VL	CITY OF CAMDEN	CAMDEN N.J.
831	54	WS N 25TH 280 N PIERCE	VL	X	VL	CITY OF CAMDEN	CAMDEN N.J.
831	58	WS N 25TH 100 N PIERCE	SY	X	occ	SLATON CHARLES	CAMDEN NJ
832	36	SE 21ST & PIERCE AVE	VL	X	VL	CITY OF CAMDEN	CAMDEN N.J.
832	37	1140 NO 21ST ST	VL	X	VL	CRUZ NOEL ET UX	CINNAMINSON NJ
832	38	ES N 21ST 340 N WAYNE AVE	VL	X	VL	CRUZ NOEL ET UX	CINNAMINSON NJ
832	39	1136 NO 21ST ST	RES	POOR	occ	TOPITA THERESA	CAMDEN NJ
832	40	1134 NO 21ST ST	RES	FAIR	OCC	COLLAZO JOHNNY	CAMDEN NJ
832	41	1132 NO 21ST ST	RES	FAIR	OCC	ROSARIO AIDA	CAMDEN NJ
832	42	1130 NO 21ST ST	RES	FAIR	occ	MATTHEWS ALISHA R & WASHINGTON JAME	CAMDEN NJ
832	43	1128 NO 21ST ST	RES	FAIR	occ	CINTRON LISANDRA	CAMDEN NJ
832	44	1126 NO 21ST ST	RES	FAIR	OCC	SAENZ OLGA M	CAMDEN NJ
832	45	1124 NO 21ST ST	RES	FAIR	OCC	MENDOZA FRANCISCA	CAMDEN NJ
832	46	1122 NO 21ST ST	RES	FAIR	occ	NEGRON MITCHELL & ZAMBRANA NORMA	BORDENTOWN NJ
832	47	1120 NO 21ST ST	RES	GOOD	occ	CRAMER HILL COMMUNITY DEVELOPMENT C	CAMDEN NJ
832	48	1118 NO 21ST ST	RES	GOOD	occ	CAMDEN REDEVELOPMENT AGENCY	CAMDEN NJ
832	48	1114 NO 21ST ST	VL	X	VL	CRAMER HILL COMMUNITY DEVELOPMENT C	CAMDEN NJ

BLOCK	Lot	STREET	USE	COND	O/V	OWNER_NAME	OWNER_CITY
832	49	1110 NO 21ST ST	VL	X	VL	JONES LEROY T SR	PENNSAUKEN NJ
832	50	1106 NO 21ST ST	VL	X	VL	CRAMER HILL COMMUNITY DEVELOPMENT C	CAMDEN NJ
832	52	1147 NO 22ND ST	RES	FAIR	occ	RUIZ DAGMARIS	CAMDEN NJ
832	53	WS N 22ND 260 N WAYNE AVE	SY	X	occ	COLLAZO JOHNNY	CAMDEN NJ
832	54	WS N 22ND 215 N WAYNE AVE	SY	X	occ	MENDOZA OLGA & MARY LOU	PENNSAUKEN NJ
832	55	WS N 22ND 180 N WAYNE AVE	SY	X	occ	ALVAREZ MARTIN & MARIA M	CAMDEN NJ
832	57	1105 NO 22ND ST	VL	X	VL	DAWSON JAMES R JR	CAMDEN NJ
832	58	1104 NO 21ST ST	RES	FAIR	occ	CRAMER HILL COMMUNITY DEVELOPMENT C	CAMDEN NJ
832	59	1102 NO 21ST ST	RES	GOOD	occ	CRAMER HILL COMMUNITY DEVELOPMENT C	CAMDEN NJ
832	60	1100 NO 21ST ST	VL	X	VL	DIXON, THEODORE	CAMDEN, N J
832	61	1149 NO 22ND ST	RES	POOR	occ	CARTER, M E	CAMDEN, N J
832	65	1123 NO 22ND ST	RES	FAIR	occ	ALVAREZ MARIA M & PLACENCIA RAMON	CAMDEN NJ
832	66	1121 NO 22ND ST	RES	FAIR	occ	ROSADO'S MORGAN MARKET, LLC	PENNSAUKEN NJ
832	67	REAR 1123 NO 22ND ST	GAR	FAIR	occ	ROSADO RAFAEL B	PENNSAUKEN NJ
832	68	1115 NO 22ND ST	RES	FAIR	occ	MCBRIDE CHARLES	CAMDEN NJ
832	69	1117 NO 22ND ST	RES	FAIR	occ	RIVERA AUSTRIA	CAMDEN NJ
832	71	WS N 22ND 140 N WAYNE AVE	VL	X	VL	CITY OF CAMDEN	CAMDEN N.J.
832	72	WS N 22ND 60 N WAYNE AVE	VL	X	VL	DAWSON JAMES R JR	CAMDEN NJ
833	1	SE 22ND & PIERCE AVE	VL	X	VL	CITY OF CAMDEN	CAMDEN N.J.
833	2	ES N 22ND 360 N WAYNE AVE	VL	X	VL	BATTEN A ET UX	LAUREL SPRINGS NJ
833	3	1134 NO 22ND ST	VL	X	VL	BATTEN A ET UX	LAUREL SPRINGS NJ
833	4	1132 NO 22ND ST	RES	POOR	VB	BATTEN ARTHUR C ET UX	LAUREL SPRINGS NJ
833	6	1128 NO 22ND ST	RES	GOOD	occ	LOPEZ JOSE	CAMDEN NJ
833	10	ES N 22ND 200 N WAYNE AVE	SY	X	occ	ROLON RAUL SR	CAMDEN NJ
833	11	ES N 22ND 180 N WAYNE AVE	SY	X	OCC	ROLON RAUL SR	CAMDEN NJ
833	12	1116 NO 22ND ST	RES	FAIR	OCC	ROLON RAUL SR	CAMDEN NJ
833	13	1114 NO 22ND ST	RES	FAIR	occ	LABOY RASALI & RODRIGUEZ ISABEL	CAMDEN NJ

BLOCK	Lot	STREET	USE	COND	O/V	OWNER_NAME	OWNER_CITY
833	14	1106 NO 22ND ST	RES	POOR	VB	MENDOZA NORGARIA	CAMDEN NJ
833	17	1104 NO 22ND ST	VL	X	VL	METTS WILLIAM A	CAMDEN NJ
833	18	SW 23RD & PIERCE AVE	VL	X	VL	CITY OF CAMDEN	CAMDEN N.J.
833	19	WS N 23RD 20 S PIERCE AVE	VL	X	VL	CITY OF CAMDEN	CAMDEN N.J.
833	20	1137 NO 23RD ST	RES	FAIR	occ	YATES WALTE J JR & GRACEMARIE	CAMDEN NJ
833	21	WS N 23RD 220 N WAYNE AVE	GAR	FAIR	occ	HARRIS LEONARD G & MARY E	CAMDEN NJ
833	22	WS N 23RD 200 N WAYNE AVE	GAR	FAIR	occ	HARRIS LEONARD G & MARY E	CAMDEN NJ
833	23	WS N 23RD 180 N WAYNE AVE	SY	X	occ	HARRIS LEONARD G	CAMDEN NJ
833	24	WS N 23RD 160 N WAYNE AVE	SY	X	occ	HARRIS LEONARD G	CAMDEN NJ
833	25	WS N 23RD 140 N WAYNE AVE	SY	X	occ	HARRIS LEONARD G	CAMDEN NJ
833	26	1115 NO 23RD ST	RES	GOOD	occ	GARCIA JUDITH	CAMDEN NJ
833	27	1111 NO 23RD ST	RES	GOOD	occ	HERNANDEZ ANGEL M & CASTRO CARMEN	CAMDEN NJ
833	28	WS N 23RD 60 N WAYNE AVE	SY	X	occ	HERNANDEZ ANGEL M	CAMDEN NJ
833	29	1107 NO 23RD ST	RES	FAIR	OCC	KAMARA FODAY M & PATRICIA	PENNSAUKEN NJ
833	30	1105 NO 23RD ST	RES	POOR	occ	KAMARA FODAY	PENNSAUKEN NJ
833	31	1103 NO 23RD ST	RES	FAIR	occ	HERNANDEZ ANGEL M JR	CAMDEN NJ
833	74	1101 NO 23RD ST	RES	POOR	VB	MARTINEZ FELIX	CAMDEN NJ
833	89	1124 NO 22ND ST	RES	FAIR	OCC	FALANA MARY JANE	CAMDEN NJ
834	32	SE 23RD & PIERCE AVE	VL	X	VL	IGLESIA DE DIOS PENTECOSTAL GETSEMA	CAMDEN NJ
834	35	1146 NO 23RD ST	IND	FAIR	OCC	J & C IRON INC	CAMDEN, NJ
834	39	1132 NO 23RD ST	RES	POOR	occ	GONZALEZ JUAN J	CAMDEN NJ
834	41	1120 NO 23RD ST	RES	GOOD	occ	BRITO JOSE M	CAMDEN NJ
834	45	ES N 23RD 120 N WAYNE AVE	SY	X	OCC	WASHINGTON JAMES ET UX	CAMDEN NJ
834	46	1112 NO 23RD ST	RES	FAIR	OCC	WASHINGTON J L JR ET UX	CAMDEN NJ
834	47	ES N 23RD 80 N WAYNE AVE	SY	X	occ	WASHINGTON JAMES ET UX	CAMDEN NJ
834	48	1106 NO 23RD ST	RES	POOR	OCC	WILLIAMS RICHAL & EMMA	RUSELLE PARK NJ
834	49	1104 NO 23RD ST	RES	FAIR	occ	HERNANDEZ ANGEL & CASTRO CARMEN	CAMDEN NJ

BLOCK	Lot	STREET	USE	COND	O/V	OWNER_NAME	OWNER_CITY
834	50	ES N 23RD 20 N WAYNE AVE	VL	X	VL	HERNANDEZ ANGEL & CASTRO CARMEN	CAMDEN NJ
834	51	NE 23RD & WAYNE AVE	VL	X	VL	HERNANDEZ ANGEL & CASTRO CARMEN	CAMDEN NJ
834	60	WS N 24TH 220 N WAYNE AVE	GAR	POOR	VB	BENITEZ NORMA IRIS	CAMDEN NJ
834	61	WS N 24TH 200 N WAYNE AVE	GAR	POOR	VB	BENITEZ EDWARD	CAMDEN NJ
834	62	WS N 24TH 180 N WAYNE AVE	SY	X	occ	JIMENEZ PEDRO & DODA	CAMDEN NJ
834	63	1123 NO 24TH ST	RES	FAIR	occ	JIMENEZ PEDRO & DODA	CAMDEN NJ
834	64	1121 NO 24TH ST	RES	POOR	VB	RIVERA DOMINGO	CAMDEN NJ
834	65	1117 NO 24TH ST	RES	FAIR	occ	BUSH TINA M	CAMDEN NJ
834	66	1115 NO 24TH ST	RES	FAIR	occ	RAMOS JESUS ET UX	CAMDEN NJ
834	67	1111 NO 24TH ST	RES	POOR	VB	COHEN SAMUEL	PENNSAUKEN NJ
834	68	1109 NO 24TH ST	SY	X	occ	JOHNSON KAREN	CAMDEN NJ
834	75	2315 WAYNE AVE	RES	FAIR	occ	RUIZ AUDELIZ	PENNSAUKEN NJ
834	76	2317 WAYNE AVE	RES	FAIR	occ	MAZAHREH BASEM	PENNSAUKEN NJ
834	77	2319 WAYNE AVE	RES	FAIR	occ	SANTIAGO IRIS	CAMDEN NJ
834	78	2321 WAYNE AVE	RES	FAIR	occ	BONIFACIO JOSE P	RIDGEWOOD NY
834	79	2323 WAYNE AVE	RES	POOR	VB	RUIZ ANGEL	CAMDEN NJ
834	80	2325 WAYNE AVE	RES	POOR	VB	R M Q INC	NEW YORK NY
834	81	2327 WAYNE AVE	RES	POOR	occ	SUAREZ DAVID N & RODRIGUEZ RUTH M	CAMDEN NJ
834	82	1119 NO 24TH ST	RES	FAIR	occ	LARACUENTE RAFAEL	PENNSAUKEN NJ
834	83	1113 NO 24TH ST	RES	FAIR	occ	FIGUERA LUIS & ROSA CARMEN	CAMDEN NJ
835	1	1140 NO 24TH ST	RES	FAIR	occ	SANTOS EMILIO & IRIS	CAMDEN NJ
835	4	1124 NO 24TH ST	RES	GOOD	occ	FELICIANO DIEGO JR	CAMDEN NJ
835	5	1120 NO 24TH ST	RES	POOR	VB	NIESSNER C W ET UX	ASHBURN VA
835	6	ES N 24TH 120 N WAYNE AVE	SY	X	occ	CITY OF CAMDEN	CAMDEN N.J.
835	7	1108 NO 24TH ST	RES	FAIR	occ	CAMACHO SANTANA JESUS	CAMDEN NJ
835	8	1106 NO 24TH ST	RES	FAIR	occ	ROBERTS RALPH A ET UX	CAMDEN NJ
835	9	1104 NO 24TH ST	RES	FAIR	occ	SUAREZ THERESA	CAMDEN NJ

BLOCK	Lot	STREET	USE	COND	O/V	OWNER_NAME	OWNER_CITY
835	10	1102 NO 24TH ST	RES	FAIR	occ	MIRAGLIA BONNIE R	CAMDEN NJ
835	11	SW 25TH & PIERCE AVE	VL	X	VL	CITY OF CAMDEN	CAMDEN N.J.
835	12	WS N 25TH 40 S PIERCE AVE	SY	X	occ	WELLS JOAN C	CAMDEN NJ
835	13	1137 NO 25TH ST	RES	FAIR	occ	MENDEZ ANGEL	CAMDEN NJ
835	14	1133 NO 25TH ST	RES	FAIR	occ	ALAMO JUAN & MARIA M	CAMDEN NJ
835	15	1129 NO 25TH ST	RES	FAIR	occ	MARTINEZ JOHN	CAMDEN NJ
835	17	WS N 25TH 160 N WAYNE AVE	SY	X	OCC	HOLSCHER CARL F ET UX	WESTMONT NJ
835	18	1119 NO 25TH ST	RES	FAIR	OCC	ABED ABED	CAMDEN NJ
835	19	1117 NO 25TH ST	RES	POOR	occ	MCCABE THOMAS J	PENNSAUKEN NJ
835	20	1115 NO 25TH ST	RES	POOR	VB	LEVERETT NEUMAN	BURLINGTON NJ
835	21	1113 NO 25TH ST	RES	FAIR	occ	REYES JOSE	PENNSAUKEN NJ
835	22	1111 NO 25TH ST	RES	POOR	VB	QUINTANA CARMEN JULIA	CAMDEN NJ
835	23	2411 WAYNE AVE	RES	FAIR	occ	QUINONES PEDRO & PATRICIA	CAMDEN NJ
835	24	2413 WAYNE AVE	RES	POOR	VB	JOHNSON SR J ET UX	CAMDEN, N.J.
835	25	1105 NO 25TH ST	RES	FAIR	occ	NICHOLSON CHARLES	CAMDEN NJ
835	26	1103 NO 25TH ST	RES	FAIR	occ	NICHOLSON CHARLES	CAMDEN NJ
835	27	1101 NO 25TH ST	RES	FAIR	occ	MORTIMER MARY J ET VIR	CAMDEN NJ
835	59	1144 NO 24TH ST	RES	FAIR	occ	BURNEY MILDRED ET AL	CAMDEN NJ
836	23	SE 25TH & HARRISON AVE	PKG	X	occ	RIVERA JUNEL	CAMDEN NJ
836	24	1244 NO 25TH ST	RES	FAIR	occ	RIVERA JUNEL	CAMDEN NJ
836	25	1242 NO 25TH ST	RES	FAIR	occ	RAMOS ANGEL & RIVERA MAYRA	CAMDEN NJ
836	26	1240 NO 25TH ST	RES	FAIR	occ	REA JAMES	CAMDEN NJ
836	27	ES N 25TH 300 N PIERCE	VL	X	VL	CITY OF CAMDEN	CAMDEN NJ
836	28	1234 NO 25TH ST	RES	POOR	occ	CATOE LEONARD N	CAMDEN NJ
836	29	1232 NO 25TH ST	VL	X	VL	SEEDES W C	CAMDEN, N J
836	30	ES N 25TH 240 N PIERCE	SY	X	OCC	RODRIGUEZ CLAUDIO & EVELYN	CAMDEN NJ
836	31	1228 NO 25TH ST	RES	FAIR	OCC	RODRIGUEZ CLAUDIO & EVELYN	CAMDEN NJ

BLOCK	Lot	STREET	USE	COND	O/V	OWNER_NAME	OWNER_CITY
836	32	ES N 25TH 180 N PIERCE	SY	X	occ	MENDEZ JOSE A & EDITH E	CAMDEN NJ
836	33	1220 NO 25TH ST	RES	GOOD	occ	MENDEZ JOSE A & EDITH E	CAMDEN NJ
836	34	1212 NO 25TH ST	RES	POOR	occ	MEDINA GRISEL	CAMDEN NJ
836	35	ES N 25TH 60 N PIERCE	SY	X	occ	MEDINA GRISEL	CAMDEN NJ
836	36	ES N 25TH 40 N PIERCE	VL	X	VL	CITY OF CAMDEN	CAMDEN N.J.
836	37	1200 NO 25TH ST	VL	X	VL	PADILLA CATALINA	CAMDEN NJ
836	38	1247 NO 26TH ST	PKG	X	OCC	RIVERA JUNEL	CAMDEN NJ
836	39	WS N 26TH 20 S HARRISON	PKG	X	OCC	RIVERA JUNEL	CAMDEN NJ
836	40	1243 NO 26TH ST	PKG	X	occ	RIVERA JUNEL	CAMDEN NJ
836	41	1241 NO 26TH ST	RES	POOR	VB	HALL FREDERICK ET UX	CAMDEN NJ
836	42	1239 NO 26TH ST	RES	POOR	VB	HALL FREDERICK ET UX	CAMDEN NJ
836	43	1231 NO 26TH ST	PKG	X	occ	RUNETTA JOHN	CAMDEN NJ
836	44	1229 NO 26TH ST	RES	POOR	occ	CORREA EDELFONSO GARCIA	CAMDEN NJ
836	45	1227 NO 26TH ST	RES	FAIR	occ	MORALES SAMUEL	CAMDEN NJ
836	46	WS N 26TH 180 N PIERCE	VL	X	VL	MORALES SAMUEL	CAMDEN NJ
836	47	WS N 26TH 160 N PIERCE	SY	X	occ	LEON MICHAEL A	CAMDEN NJ
836	48	1219 NO 26TH ST	RES	FAIR	occ	LEON MICHAEL A	CAMDEN NJ
836	49	WS N 26TH 80 N PIERCE	SY	X	occ	ROMAN FELIX J & CARMAN	CAMDEN NJ
836	50	WS N 26TH 60 N PIERCE	SY	X	occ	ROMAN FELIX J & CARMAN	CAMDEN NJ
836	51	1205 NO 26TH ST	RES	FAIR	occ	ROMAN FELIX J & CARMAN	CAMDEN NJ
836	52	NW 26TH & PIERCE AVE	SY	X	occ	ROMAN FELIX J & CARMAN	CAMDEN NJ
836	57	1216 NO 25TH ST	RES	FAIR	occ	PELLot NARCISO	PENNSAUKEN NJ
837	1	1244 NO 26TH ST	IND	FAIR	OCC	LARK PROJECTS INC	CAMDEN NJ
837	2	1240 NO 26TH ST	RES	POOR	VB	NJ HOUSING & MORTGAGE FINANCE AGENC	TRENTON NJ
837	3	1238 NO 26TH ST	RES	POOR	VB	ARVELO MARGARET & MERCADO WILMA	CAMDEN NJ
837	4	1236 NO 26TH ST	RES	GOOD	OCC	MERCADO WILMA	CAMDEN NJ
837	5	ES N 26TH 120 S HARRISON	IND	FAIR	occ	LARK PRODUCTS INC	CAMDEN NJ

BLOCK	Lot	STREET	USE	COND	O/V	OWNER_NAME	OWNER_CITY
837	6	ES N 26TH 140 S HARRISON	IND	FAIR	occ	HARGROVE WILLIAM ET UX	CAMDEN NJ
837	7	ES N 26TH 160 S HARRISON	IND	FAIR	occ	LARK PRODUCTS INC	CAMDEN NJ
837	8	ES N 26TH 180 S HARRISON	IND	FAIR	occ	HARGROVE WILLIAM ET UX	CAMDEN NJ
837	10	1214 NO 26TH ST	RES	GOOD	occ	RAMOS JOHANNE	CAMDEN NJ
837	14	1202 NO 26TH ST	RES	GOOD	occ	PACHECO REINALDO	CAMDEN NJ
837	16	1247 CAMBRIDGE ST	IND	FAIR	occ	LARK PROJECTS INC	CAMDEN NJ
837	17	1243 CAMBRIDGE ST	IND	FAIR	occ	HARGROVE WILLIAM ET UX	CAMDEN NJ
837	19	WS CAMBRIDGE 260 N PIERCE	IND	FAIR	occ	HARGROVE WILLIAM	CAMDEN NJ
837	20	1225 CAMBRIDGE ST	IND	FAIR	occ	HARGROVE WILLIAM	CAMDEN NJ
837	21	WS CAMBRIDGE 220 N PIERCE	IND	FAIR	occ	CITY OF CAMDEN	CAMDEN N.J.
837	22	WS CAMBRIDGE 180 N PIERCE	VL	X	VL	WILLIAMS IVORY	CAMDEN NJ
837	23	WS CAMBRIDGE 140 N PIERCE	IND	FAIR	occ	CITY OF CAMDEN	CAMDEN N.J.
837	24	WS CAMBRIDGE 120 N PIERCE	VL	X	VL	CITY OF CAMDEN	CAMDEN N.J.
837	25	1209 CAMBRIDGE ST	RES	FAIR	occ	HARGROVE WILLIAM	CAMDEN NJ
837	27	1205 CAMBRIDGE ST	RES	GOOD	occ	PIERCE, C A	CAMDEN, N J
837	55	1221 CAMBRIDGE ST	RES	POOR	occ	WILLIAMS IVORY	CAMDEN NJ
837	57	1220 NO 26TH ST	RES	GOOD	occ	MEDINA AIDA	CAMDEN NJ
837	58	1237-1239 CAMBRIDGE ST	IND	FAIR	OCC	HARGROVE WILLIAM ET UX	CAMDEN NJ
837	60	WS CAMBRIDGE 160 N PIERCE	VL	X	VL	CITY OF CAMDEN	CAMDEN N.J.
838	29	1238 CAMBRIDGE ST	RES	FAIR	occ	GIPE KELLY-JO	PITMAN NJ
838	30	ES CAMBRIDGE 100S HARRISN	SY	X	occ	GIPE KELLY-JO	PITMAN NJ
838	31	ES CAMBRIDGE 140S HARRISN	GDN	X	occ	CITY OF CAMDEN	CAMDEN N.J.
838	32	1224 CAMBRIDGE ST	RES	FAIR	occ	SOTO NILSA E	CAMDEN NJ
838	33	ES CAMBRIDGE 160 N PIERCE	SY	X	OCC	CORTEZ JOHANNA & DIAZ WALEK	CAMDEN NJ
838	34	1216 CAMBRIDGE ST	RES	POOR	OCC	CORTEZ JOHANNA & DIAZ WALEK	CAMDEN NJ
838	35	ES CAMBRIDGE 120 N PIERCE	VL	X	VL	HARGROVE WILLIAM	CAMDEN NJ
838	36	ES CAMBRIDGE 100 N PIERCE	VL	X	VL	HARGROVE WILLIAM	CAMDEN NJ

BLOCK	Lot	STREET	USE	COND	O/V	OWNER_NAME	OWNER_CITY
838	37	1208 CAMBRIDGE ST	VL	X	VL	HARGROVE WILLIAM	CAMDEN NJ
838	38	ES CAMBRIDGE 60 N PIERCE	VL	X	VL	HARGROVE WILLIAM	CAMDEN NJ
838	39	1200 CAMBRIDGE ST	RES	FAIR	occ	MONT BONNIE	CAMDEN NJ
838	40	SW DUPONT & HARRISON AVE	VL	X	VL	RIVER FRONT RECYCLING & AGGREGATE	MEDFORD NJ
838	41	1239 DUPONT ST	RES	FAIR	occ	ROLON ORLANDO ET UX	CAMDEN NJ
838	42	WS DUPONT 300 N PIERCE	SY	X	occ	ROLON ORLANDO ET UX	CAMDEN NJ
838	43	WS DUPONT 260 N PIERCE	VL	X	VL	CITY OF CAMDEN	CAMDEN NJ
838	44	1229 DUPONT ST	RES	POOR	VB	CUTLER MICHAEL	CAMDEN NJ
838	45	WS DUPONT 220 N PIERCE	SY	X	occ	DIAZ ANGEL M & GLADYS	PENNSAUKEN NJ
838	46	1225 DUPONT ST	RES	FAIR	occ	DIAZ ANGEL M & GLADYS	PENNSAUKEN NJ
838	47	1223 DUPONT ST	RES	POOR	occ	WILLAIMSBURGH SAVINGS	CAMDEN NJ
838	48	1217 DUPONT ST	RES	POOR	occ	PEREZ JOSE L SR & AMADELY	CAMDEN NJ
838	49	1213 DUPONT ST	RES	POOR	VB	DIEPPA JOSE L ET UX	CAMDEN NJ
838	50	1211 DUPONT ST	RES	POOR	occ	PARRALES CARLOS & SANDRA	CAMDEN NJ
838	51	1209 DUPONT ST	RES	FAIR	occ	AMERICAN HOUSING TRUST IV	COSTA MESA CA
838	52	1201 DUPONT ST	RES	GOOD	occ	WEDDERBURN DWAYNE & SIOMARA L	CAMDEN NJ
838	54	1244 CAMBRIDGE ST	R/C	POOR	VB	RIVER FRONT RECYCLING & AGGREGATE	MEDFORD NJ
839	1	1244 DUPONT ST	VL	X	VL	CITY OF CAMDEN	CAMDEN NJ
839	2	ES DUPONT 40 S HARRISON	VL	X	VL	CITY OF CAMDEN	CAMDEN NJ
839	3	1240 DUPONT ST	RES	FAIR	occ	GONZALEZ NERCIDO & GONZALEZ ERCILIA	CAMDEN NJ
839	5	1230 DUPONT ST	RES	FAIR	occ	LISBOA PEDRO J & MORALES ANNA C	CAMDEN NJ
839	6	1226 DUPONT ST	RES	FAIR	OCC	PAGAN DIONISIO	CAMDEN NJ
839	8	ES DUPONT 140 N PIERCE	SY	X	OCC	CITY OF CAMDEN	CAMDEN NJ
839	9	1211 NO 27TH ST	RES	GOOD	occ	ALFONSO AIMEE	CAMDEN NJ
839	10	1209 NO 27TH ST	RES	FAIR	occ	TORRES FELICITA	CAMDEN NJ
839	11	1207 NO 27TH ST	RES	FAIR	occ	FRANCISCAN VOLUNTEER MINISTRY	CAMDEN NJ
839	12	1205 NO 27TH ST	RES	FAIR	occ	CABAN CARMEN LUZ	CAMDEN NJ

BLOCK	Lot	STREET	USE	COND	O/V	OWNER_NAME	OWNER_CITY
839	13	1203 NO 27TH ST	RES	POOR	VB	ORTIZ WIDILIA	CAMDEN NJ
839	14	1201 NO 27TH ST	R/C	FAIR	occ	BRITO REGINO	CAMDEN NJ
839	18	1251 NO 27TH ST	VL	X	VL	CITY OF CAMDEN	CAMDEN NJ
839	19	WS N 27TH 322 N PIERCE	VL	X	VL	CITY OF CAMDEN	CAMDEN N.J.
839	20	WS N 27TH 301 N PIERCE	VL	X	VL	CITY OF CAMDEN	CAMDEN NJ
839	21	1235 NO 27TH ST	VL	X	VL	CITY OF CAMDEN	CAMDEN NJ
839	22	WS N 27TH 236 N PIERCE	VL	X	VL	CITY OF CAMDEN	CAMDEN NJ
839	23	WS N 27TH 215 N PIERCE	VL	X	VL	CITY OF CAMDEN	CAMDEN N.J.
839	25	WS N 27TH 150 N PIERCE	SY	X	occ	CITY OF CAMDEN	CAMDEN N.J.
839	27	1224 DUPONT ST	RES	FAIR	occ	MARTINEZ LUIS & SANTIAGO MARISOL	CAMDEN NJ
839	28	WS N 27TH 193 N PIERCE	SY	X	occ	MARTINEZ LUIS & SANTIAGO MARISOL	CAMDEN NJ
839	29	WS N 27TH 172 N PIERCE	SY	X	occ	MARTINEZ LUIS & SANTIAGO MARISOL	CAMDEN NJ
839	30	1237 NO 27TH ST	VL	X	VL	CITY OF CAMDEN	CAMDEN NJ
840	28	1146 NO 25TH ST	VL	X	VL	SHLAM LB ET AL	CAMDEN N.J.
840	29	1144 NO 25TH ST	RES	FAIR	occ	KLEIN JUDY	BROOKLYN NY
840	30	1142 NO 25TH ST	RES	POOR	occ	ALAMO JOSUE & NORMA	CAMDEN NJ
840	31	1134 NO 25TH ST	RES	POOR	VB	BENDER WILHEIM	ATCO NJ
840	32	1128 NO 25TH ST	RES	FAIR	OCC	ACEVEDO VIOLETTA	CAMDEN NJ
840	34	1122 NO 25TH ST	RES	FAIR	occ	ACEVEDO RUBEN	CAMDEN NJ
840	36	1116 NO 25TH ST	RES	FAIR	occ	PAGAN LUZ	CAMDEN NJ
840	37	ES N 25TH 80 N WAYNE AVE	VL	X	VL	LEVERETT NEUMAN	BURLINGTON NJ
840	38	1108 NO 25TH ST	VL	X	VL	LEVERETT NEUMAN	BURLINGTON NJ
840	39	ES N 25TH 20 N WAYNE AVE	VL	X	VL	LEVERETT NEUMAN	BURLINGTON NJ
840	40	NE 25TH & WAYNE AVE	VL	X	VL	LEVERETT NEUMAN	BURLINGTON NJ
840	41	1149 NO 26TH ST	SY	X	occ	REESE GEORGE A	CAMDEN NJ
840	42	WS N 26TH 40 S PIERCE AVE	SY	X	occ	REESE GEORGE A & EVELYN	CAMDEN NJ
840	43	1141 NO 26TH ST	RES	FAIR	occ	REESE GEORGE A & EVELYN	CAMDEN NJ

BLOCK	Lot	STREET	USE	COND	O/V	OWNER_NAME	OWNER_CITY
840	44	WS N 26TH 80 S PIERCE AVE	SY	X	occ	REESE GEORGE A & EVELYN	CAMDEN NJ
840	45	WS N 26TH 100 S PIERCE	SY	X	occ	REESE GEORGE A & EVELYN	CAMDEN NJ
840	46	1123 NO 26TH ST	RES	FAIR	occ	HISPANIC COUNSELING & FAMILY SERVIC	CAMDEN NJ
840	47	1121 NO 26TH ST	SY	X	occ	FELICIONE RICHARD	CAMDEN NJ
840	48	1119 NO 26TH ST	RES	FAIR	occ	NIEVES LINDA	PENNSAUKEN NJ
840	49	1117 NO 26TH ST	RES	FAIR	occ	FELICIONE RICHARD	CAMDEN NJ
840	50	1115 NO 26TH ST	RES	FAIR	OCC	FLUHARTY WW ET UX	CAMDEN NJ
840	51	1113 NO 26TH ST	RES	POOR	VB	MUSTAFA BASIL	CAMDEN NJ
840	52	1111 NO 26TH ST	RES	POOR	occ	GOODEN JANEAN	CAMDEN NJ
840	53	1109 NO 26TH ST	RES	POOR	occ	MACHORRO JAVIER	CINNAMINSON NJ
840	54	1107 NO 26TH ST	RES	FAIR	occ	CORTES RENALDO ET UX	CAMDEN NJ
840	55	1105 NO 26TH ST	RES	FAIR	occ	CEDANO MARGARITA & DE LOS SANTOS DO	CAMDEN NJ
840	56	1103 NO 26TH ST	RES	FAIR	occ	CEDANO MARGARITA & DEL LOS SANTOS D	CAMDEN NJ
840	57	1101 NO 26TH ST	RES	FAIR	occ	ZAYAS WILLIAM & VELAZQUEZ CINDY	CAMDEN NJ
840	58	1130 NO 25TH ST	RES	FAIR	occ	RICHARDS MARK L SR & MARK L JR	CAMDEN NJ
841	1	1148 NO 26TH ST	RES	FAIR	occ	CRUZ ARAMIS E & MARTA I	CAMDEN NJ
841	3	1144 NO 26TH ST	RES	FAIR	occ	MONSERRATE FREDESVINDA & DAVID	CINNAMINSON NJ
841	4	1142 NO 26TH ST	RES	FAIR	OCC	INGRAM STEVEN	CAMDEN NJ
841	5	1140 NO 26TH ST	RES	FAIR	OCC	ABREU FRANKLIN ANTONIO	PENNSAUKEN NJ
841	6	1138 NO 26TH ST	RES	FAIR	occ	CARABALLO VICTOR ET AL	CAMDEN NJ
841	7	1135 CAMBRIDGE ST	RES	POOR	occ	DURAN J ET UX	CAMDEN NJ
841	8	ES N 26TH 220 N WAYNE AVE	VL	X	VL	MFIG LLC	PENNSAUKEN NJ
841	9	ES N 26TH 200 N WAYNE AVE	VL	X	VL	MFIG LLC	PENNSAUKEN NJ
841	10	ES N 26TH 180 N WAYNE AVE	VL	X	VL	CITY OF CAMDEN	CAMDEN N.J.
841	11	ES N 26TH 160 N WAYNE AVE	VL	X	VL	CITY OF CAMDEN	CAMDEN N.J.
841	12	1116 NO 26TH ST	RES	FAIR	OCC	FROST RONALD	CAMDEN NJ
841	13	1114 NO 26TH ST	RES	FAIR	OCC	NIEVES JESSICA	CAMDEN NJ

BLOCK	Lot	STREET	USE	COND	O/V	OWNER_NAME	OWNER_CITY
841	14	1112 NO 26TH ST	RES	FAIR	occ	DUBININK ALBERTA ET VIR	CAMDEN NJ
841	15	1110 NO 26TH ST	RES	FAIR	occ	OFIG LLC	PENNSAUKEN NJ
841	16	1102 NO 26TH ST	RES	POOR	VB	ADM VET AFFAIRS	CAMDEN NJ
841	17	2614 PIERCE AVE	VL	X	VL	ARELLANO DEBORAH	ELIZABETH NJ
841	18	1147 CAMBRIDGE ST	RES	FAIR	occ	SANCHEZ CARMEN	CAMDEN NJ
841	19	WS CAMBRIDGE 300 N WAYNE	VL	X	VL	DURAN J ET UX	CAMDEN, N J
841	20	1117 CAMBRIDGE ST	RES	FAIR	OCC	MIRANDA FELIX & LUISA	CAMDEN NJ
841	21	1109 CAMBRIDGE ST	RES	GOOD	OCC	MIRANDA, FELIX ET UX	CAMDEN, N J
841	22	1103 CAMBRIDGE ST	RES	GOOD	occ	HERNANDEZ ARIEL & CARMEN D	CAMDEN NJ
841	46	1105 CAMBRIDGE ST	RES	GOOD	occ	MATIAS LUIS	CAMDEN NJ
841	47	1100 NO 26TH ST	RES	FAIR	occ	CONTRERAS ALVARO R	CAMDEN NJ
841	48	1143 CAMBRIDGE ST	RES	FAIR	occ	SANCHEZ CARMEN	CAMDEN NJ
841	49	1141 CAMBRIDGE ST	RES	FAIR	occ	HEREDIA JOAN S & HEREDIA CARMEN N	CAMDEN NJ
841	50	1139 CAMBRIDGE ST	RES	FAIR	occ	RUSHWORTH JOHN	PENNSAUKEN NJ
841	51	1145 CAMBRIDGE ST	RES	POOR	VB	CAMDEN PROPERTIES	TUCSON AZ
841	52	1149 CAMBRIDGE ST	RES	FAIR	occ	RODRIGUEZ IRENE	CAMDEN NJ
841	57	WS CAMBRIDGE 100 N WAYNE	GAR	FAIR	occ	MIRANDA FELIX & LUISA	CAMDEN NJ
841	58	1125 CAMBRIDGE ST	RES	FAIR	occ	PIERCE CHARLES JR	CAMDEN NJ
842	23	SE CAMBRIDGE & PIERCE AVE	VL	X	VL	CITY OF CAMDEN	CAMDEN NJ
842	26	1140 CAMBRIDGE ST	VL	X	VL	TORRES DANIEL C	CAMDEN NJ
842	27	1138 CAMBRIDGE ST	RES	GOOD	occ	MOJICA HECTOR L	CAMDEN NJ
842	28	1130 CAMBRIDGE ST	RES	FAIR	OCC	FLORES RAUL & ANA	CAMDEN NJ
842	29	1122 CAMBRIDGE ST	RES	POOR	occ	SALAS DIANA	CAMDEN NJ
842	30	1116 CAMBRIDGE ST	RES	FAIR	occ	MIRANDA LUIS FELIX	CAMDEN NJ
842	32	1145 DUPONT ST	RES	FAIR	occ	NUNEZ YOLANDA & MATEO DOMINGO	PENNSAUKEN NJ
842	33	1143 DUPONT ST	RES	FAIR	occ	CABAN ANGEL LUIS	PHILADELPHIA PA
842	34	1139 DUPONT ST	RES	GOOD	OCC	SANTIAGO JAMES & VELAZQUEZ ABIGAIL	CAMDEN NJ

BLOCK	Lot	STREET	USE	COND	O/V	OWNER_NAME	OWNER_CITY
842	35	1137 DUPONT ST	RES	GOOD	occ	DEFRANK ANTONIA BEATRIZ	CAMDEN NJ
842	36	1129 DUPONT ST	RES	GOOD	occ	GALARZA SAMUEL & DEJESUS JEANETTE	CAMDEN NJ
842	37	WS DUPONT 200 N WAYNE AVE	SY	X	occ	PANETO MATEO	CAMDEN NJ
842	38	WS DUPONT 180 N WAYNE AVE	VL	X	VL	CITY OF CAMDEN	CAMDEN N.J.
842	39	WS DUPONT 160 N WAYNE AVE	VL	X	VL	CITY OF CAMDEN	CAMDEN NJ
842	40	WS DUPONT 140 N WAYNE AVE	VL	X	VL	CITY OF CAMDEN	CAMDEN NJ
842	41	1115 DUPONT ST	VL	X	VL	CRUZ JUAN & MARITZA	CAMDEN NJ
842	42	1109 DUPONT ST	RES	POOR	VB	BRITO PEDRO	CAMDEN NJ
842	44	1103 DUPONT ST	RES	FAIR	occ	PENA EMELINDA	PENNSAUKEN NJ
842	45	1101 NO 27TH ST	VL	X	VL	CITY OF CAMDEN	CAMDEN NJ
842	53	1107 DUPONT ST	RES	POOR	VB	PATTON HILDA ET VIR	CAMDEN NJ
842	55	1100 CAMBRIDGE ST	RES	FAIR	occ	RUIZ PEDRO L ET UX	CAMDEN NJ
842	56	1110 CAMBRIDGE ST	RES	FAIR	occ	CARABALLO OMAYRA & MONT ZORANYELI	CAMDEN NJ
843	15	SW 27TH & PIERCE AVE	VL	X	VL	CITY OF CAMDEN	CAMDEN N.J.
843	16	WS N 27TH 64 S PIERCE AVE	VL	X	VL	CITY OF CAMDEN	CAMDEN N.J.
843	17	INTER 27TH & DUPONT ST	VL	X	VL	CITY OF CAMDEN	CAMDEN N.J.
843	26	WS N 27TH 43 S PIERCE AVE	VL	X	VL	CITY OF CAMDEN	CAMDEN N.J.
844	13	NW EAST STATE & RIVER AVE	VL	X	VL	CITY OF CAMDEN	CAMDEN NJ
845	1	SW 18TH & WAYNE AVE	SY	X	occ	ROBLES JOSE DANIEL	CAMDEN NJ
845	2	1039 NO 18TH ST	SY	X	occ	SPANN JAMES R & ADDLINE MADDREY	CAMDEN NJ
845	3	WS N 18TH 320 N RIVER AVE	SY	X	occ	GONZALEZ ARACELIS & ESPINAL EDWIN	CAMDEN NJ
845	4	1033 NO 18TH ST	RES	FAIR	occ	GONZALEZ ARACELIS & ESPINAL EDWIN	CAMDEN NJ
845	8	WS N 18TH 140 N RIVER AVE	SY	X	OCC	ROSADO FERSIDO A	PENNSAUKEN NJ
845	9	1799 RIVER AVE	СОМ	FAIR	occ	WILLIAMS LARRY	CAMDEN NJ
845	11	1791 RIVER AVE	СОМ	FAIR	OCC	WILLIAMS LARRY	CAMDEN NJ
845	12	ES N 17TH 220 N RIVER AVE	VL	X	VL	DZAMKO JOHN KYLE III	CHERRY HILL NJ
845	14	1023 NO 18TH ST	SY	X	OCC	SPANN ADDLINE	CAMDEN NJ

BLOCK	Lot	STREET	USE	COND	O/V	OWNER_NAME	OWNER_CITY
845	15	1021 NO 18TH ST	RES	FAIR	occ	BONILLA SANTOS ET ALS	CAMDEN NJ
845	19	1041 NO 18TH ST	RES	FAIR	occ	ROBLES JOSE DANIEL	CAMDEN NJ
845	20	1787 RIVER AVE	COM	POOR	VB	DZAMKO JOHN KYLE III	CAMDEN NJ
845	21	ES N 17TH 200 N RIVER AVE	VL	X	VL	DZAMKO JOHN KYLE III	CHERRY HILL NJ
845	23	1013 NO 18TH ST	RES	FAIR	occ	ROSADO FERSIDO	PENNSAUKEN NJ
845	24	1011 NO 18TH ST	RES	FAIR	occ	SANTANA JUAN	CAMDEN NJ
845	25	ES N 17TH 320 N RIVER AVE	VL	X	VL	SPANN JAMES R & ADDLINE MADDREY	CAMDEN NJ
845	26	ES N 17TH 280 N RIVER AVE	VL	X	VL	DZAMKO JOHN KYLE III	CHERRY HILL NJ
845	27	SE NO 17TH & WAYNE AVE	VL	X	VL	8137 PARTNERSHIP	CAMDEN NJ
845	65	1025 NO 18TH ST	RES	FAIR	occ	POTRZUSKI JEROME	THOROFARE NJ
846	1	1046 NO 18TH ST	RES	FAIR	occ	TORRADO GILBERT & TORRADO ELIZABETH	CAMDEN NJ
846	2	ES N 18TH 40 S WAYNE AVE	SY	X	occ	POLANCO JR FELIX A	PENNSAUKEN NJ
846	3	1038 NO 18TH ST	RES	GOOD	occ	VALDEZ LUIS	PENNSAUKEN NJ
846	4	ES N 18TH 300 N RIVER AVE	SY	X	occ	POLANCO JR FELIX A	PENNSAUKEN NJ
846	5	1034 NO 18TH ST	RES	FAIR	occ	APONTE JOSE A JR	CAMDEN NJ
846	6	1032 NO 18TH ST	RES	FAIR	occ	CORDERO FRANCISCA	CAMDEN NJ
846	7	1026 NO 18TH ST	RES	GOOD	occ	FEREYRA RODOLFO A & SENCION	CAMDEN NJ
846	8	ES N 18TH 180 N RIVER AVE	VL	X	VL	MENDEZ DIONISIO & RAMONITA	CAMDEN NJ
846	9	1016 NO 18TH ST	VL	X	VL	DELGADO JUAN	CAMDEN NJ
846	11	1049 NO 19TH ST	INST	FAIR	occ	IGLESIA PENTECOSTAL	BLENHEIM NJ
846	12	WS N 19TH 360 N RIVER AVE	VL	X	VL	SECY OF HUD	HATBORO PA
846	13	1043 NO 19TH ST	VL	X	VL	CITY OF CAMDEN	CAMDEN NJ
846	14	WS N 19TH 320 N RIVER AVE	VL	X	VL	SECY OF HUD	HATBORO PA
846	15	WS N 19TH 300 N RIVER AVE	VL	X	VL	SECY OF HUD	HATBORO PA
846	16	WS N 19TH 280 N RIVER AVE	VL	X	VL	APONTE JOSE A JR	CAMDEN NJ
846	18	1027 NO 19TH ST	RES	GOOD	OCC	ROSARIO ANIBAL D & JIMENEZ LUZ M	CAMDEN NJ
846	19	1025 NO 19TH ST	RES	GOOD	OCC	ROSARAO MIGUEL	CAMDEN NJ

BLOCK	Lot	STREET	USE	COND	O/V	OWNER_NAME	OWNER_CITY
846	20	WS N 19TH 200 N RIVER AVE	SY	X	occ	RIVERA THOMAS & MATILDE	CAMDEN NJ
846	21	WS N 19TH 180 N RIVER AVE	SY	X	occ	RIVERA THOMAS & MATILDE	CAMDEN NJ
846	22	1017 NO 19TH ST	RES	FAIR	occ	REYES MARITZA	CAMDEN NJ
846	23	1015 NO 19TH ST	RES	GOOD	occ	ARRAGA ROBERTO & BUENCOSTRO MARITZA	CAMDEN NJ
846	25	WS N 19TH 100 N RIVER AVE	SY	X	occ	WOLLICK W P	CAMDEN NJ
846	26	1809 RIVER AVE	RES	FAIR	occ	UNITED IN CHRIST MINISTRIES	PENNSAUKEN NJ
846	27	1811 RIVER AVE	RES	FAIR	OCC	LOPEZ JOSE A ET UX	PENNSAUKEN NJ
846	28	1817 RIVER AVE	PKG	X	OCC	RIVERA TOMAS	CAMDEN NJ
846	72	1009 NO 19TH ST	RES	FAIR	occ	ROSADO'S MORGAN MARKET, LLC	PENNSAUKEN NJ
846	73	1823 RIVER AVE	RES	FAIR	occ	RIVERA DAVID, TOMAS, BRUNILDA & MIL	BLACKWOOD NJ
846	74	1825 RIVER AVE	R/C	FAIR	occ	RIVERA THOMAS & MATILDA	CAMDEN NJ
846	75	1018 NO 18TH ST	VL	X	VL	PIERCE BLANCHE	CAMDEN N.J.
846	77	ES N 18TH 20 S WAYNE AVE	SY	X	occ	TORRADO GILBERT & RODRIGUEZ ESTHER	CAMDEN NJ
846	79	NS RIVER 140 E 18TH ST	PKG	X	occ	RIVERA THOMAS & MATILDE	CAMDEN NJ
847	2	NE RIVER & EAST STATE ST	IND	POOR	VB	CAMDEN PROPERTIES CORP	BALA CYNWYD PA
847	7	NE EAST STATE 875 E RIVER	ROW	X	occ	CONRAIL	CAMDEN NJ
847	8	NE EAST STATE 1010 E RIVE	ROW	X	occ	CONRAIL	CAMDEN NJ
847	17	1810 RIVER AVE	PKG	X	occ	1810 RIVER ROAD LLC	NEW HOPE PA
848	1	1890 RIVER AVE	RES	FAIR	OCC	CAMDEN CITY REDEVELOPMENT CORP	CAMDEN NJ
848	3	1892 RIVER AVE	RES	FAIR	occ	CAMDEN CITY REDEVELOPMENT CORP	CAMDEN NJ
848	4	1894 RIVER AVE	RES	FAIR	occ	CAMDEN CITY REDEVELOPMENT CORP	CAMDEN NJ
848	5	1896 RIVER AVE	RES	FAIR	OCC	CAMDEN CITY REDEVELOPMENT CORP	CAMDEN NJ
848	6	1898 RIVER AVE	RES	FAIR	OCC	CAMDEN CITY REDEVELOPMENT CORP	CAMDEN NJ
848	8	939 NO 19TH ST	RES	FAIR	occ	HERNANDEZ TOMAS	CAMDEN NJ
848	9	937 NO 19TH ST	RES	FAIR	OCC	HERNANDEZ THOMAS	CAMDEN NJ
848	10	935 NO 19TH ST	RES	FAIR	OCC	HARDMAN RG ET UX	CAMDEN NJ
848	11	933 NO 19TH ST	RES	FAIR	OCC	FLOWERS MALCOLM T	CAMDEN NJ

BLOCK	Lot	STREET	USE	COND	O/V	OWNER_NAME	OWNER_CITY
848	12	931 NO 19TH ST	RES	FAIR	occ	BRAGGS LYDIA M	CAMDEN NJ
848	13	929 NO 19TH ST	RES	POOR	occ	MUNIZ PABLO ET UX	CAMDEN NJ
848	14	927 NO 19TH ST	RES	FAIR	occ	RIVERA RAMON & PARRALES CARLOS	CAMDEN NJ
848	15	925 NO 19TH ST	RES	FAIR	occ	ABREU JOSE	CAMDEN NJ
848	16	923 NO 19TH ST	VL	X	VL	DAUBERT GEORGE ET UX	CAMDEN NJ
848	17	921 NO 19TH ST	RES	FAIR	occ	RIVERA BIANCA	PENNSAUKEN NJ
848	18	919 NO 19TH ST	RES	FAIR	OCC	ROSARIO SERGIO	CAMDEN NJ
848	19	917 NO 19TH ST	RES	FAIR	OCC	RIVAS ANA LUISA	CAMDEN NJ
848	20	915 NO 19TH ST	RES	POOR	VB	JONES R A	CAMDEN NJ
848	21	913 NO 19TH ST	RES	FAIR	occ	HERNANDEZ EDGAR	SANFORD FL
848	22	911 NO 19TH ST	RES	FAIR	OCC	REA JAMES	CAMDEN NJ
848	23	909 NO 19TH ST	RES	FAIR	OCC	HERNANDEZ MARIA L	CAMDEN NJ
848	24	907 NO 19TH ST	RES	FAIR	occ	ALAMEDA JORGE & SALAZAR ARMINDA	CAMDEN NJ
848	25	905 NO 19TH ST	RES	FAIR	OCC	REA JAMES	CAMDEN NJ
848	26	903 NO 19TH ST	RES	POOR	VB	CAPUTI HELEN	CAMDEN NJ
848	27	901 NO 19TH ST	RES	FAIR	OCC	MATHEWS RASHIKA	HAWTHORNE NJ
849	30	1048 NO 19TH ST	R/C	POOR	VB	ESTEVEZ BERNANDINO & ALVAREZ MARIA	CAMDEN NJ
849	31	1046 NO 19TH ST	RES	POOR	OCC	STILL MAURICE ET AL	CAMDEN NJ
849	32	1042 NO 19TH ST	RES	POOR	VB	CLARK CYNTHIA D	CAMDEN NJ
849	33	1040 NO 19TH ST	VL	X	VL	HAMILTON ALAN	NEW YORK NY
849	34	1038 NO 19TH ST	RES	FAIR	occ	KLEIN NECHAMA	CAMDEN NJ
849	35	1036 NO 19TH ST	RES	POOR	VB	SANTANA CARLOS	CAMDEN NJ
849	36	1034 NO 19TH ST	RES	FAIR	OCC	MAZAHREH HALA & BASEM	PENNSAUKEN NJ
849	37	1032 NO 19TH ST	RES	FAIR	OCC	ARRIAGA FELIX	PENNSAUKEN NJ
849	38	1030 NO 19TH ST	RES	FAIR	OCC	VILLA JEFFREY	CAMDEN NJ
849	39	1024 NO 19TH ST	RES	POOR	OCC	PIMENTEL HECTOR & DAMIANA	CAMDEN NJ
849	40	1020 NO 19TH ST	RES	FAIR	occ	ARMOND MANUELA	CAMDEN NJ

BLOCK	Lot	STREET	USE	COND	O/V	OWNER_NAME	OWNER_CITY
849	41	1018 NO 19TH ST	RES	FAIR	occ	RIVERA MILDRED M	PENNSAUKEN NJ
849	42	ES N 19TH 140 N RIVER AVE	SY	X	occ	RIVERA TOMAS & MATILDE	PENNSAUKEN NJ
849	43	ES N 19TH 120 N RIVER AVE	SY	X	occ	RIVERA, THOMAS ET UX	CAMDEN NJ
849	44	ES N 19TH 100 N RIVER AVE	SY	X	occ	RIVERA, THOMAS ET UX	CAMDEN, N.J.
849	45	1049 NO 20TH ST	VL	X	VL	CITY OF CAMDEN	CAMDEN NJ
849	46	1047 NO 20TH ST	VL	X	VL	ACEVEDO OLGA I ET AL	CAMDEN NJ
849	47	1045 NO 20TH ST	RES	FAIR	OCC	NUNEZ JOSE L	CAMDEN NJ
849	48	1043 NO 20TH ST	RES	FAIR	OCC	ABED ZAYED S	BORDENTOWN NJ
849	49	1041 NO 20TH ST	VL	X	VL	JAIGIRDER MOHAMMAD R	RICHMOND HILL NY
849	50	WS N 20TH 280 N RIVER AVE	VL	X	VL	ARELLANO DEBORAH & OLIVARES XIOMARA	ELIZABETH NJ
849	51	WS N 20TH 260 N RIVER AVE	VL	X	VL	ARELLANO DEBORAH & OLIVARES XIOMARA	ELIZABETH NJ
849	52	WS N 20TH 240 N RIVER AVE	VL	X	VL	ARELLANO DEBORAH & OLIVARES XIOMARA	ELIZABETH NJ
849	53	WS N 20TH 220 N RIVER AVE	VL	X	VL	ARELLANO DEBORAH & OLIVARES XIOMARA	ELIZABETH NJ
849	54	1025 NO 20TH ST	RES	FAIR	occ	PLACENCIA ELVIS	CAMDEN NJ
849	56	WS N 20TH 160 N RIVER AVE	VL	X	VL	CITY OF CAMDEN	CAMDEN N.J.
849	57	WS N 20TH 120 N RIVER AVE	VL	X	VL	CITY OF CAMDEN	CAMDEN N.J.
849	59	WS N 20TH 100 N RIVER AVE	VL	X	VL	DURAN DIANA & ALBERT	CAMDEN NJ
849	60	NE RIVER & 19TH ST	R/C	FAIR	OCC	RIVERA, T ET UX	CAMDEN NJ
849	61	1903 RIVER AVE	R/C	FAIR	OCC	RIVERA, T ET UX	CAMDEN NJ
849	62	1907 RIVER AVE	IND	FAIR	occ	FEBO EDGARDO	PENNSAUKEN NJ
849	64	NS RIVER 80 E 19TH ST	SY	X	occ	FEBO EDGARDO	PENNSAUKEN NJ
849	65	1911 RIVER AVE	SY	X	OCC	DUFFIELD DONALD B	CAMDEN NJ
849	66	1913 RIVER AVE	RES	POOR	OCC	STATE ST HOUSING CORP	CAMDEN NJ
849	67	1915 RIVER AVE	RES	FAIR	occ	AZCONA MARTIN & ESTEVEZ YBELKA	CAMDEN NJ
849	68	1919 RIVER AVE	RES	POOR	occ	SOSTRE EDWIN E	CAMDEN NJ
849	69	1028 NO 19TH ST	RES	FAIR	occ	GONZALEZ TOMAS	CAMDEN NJ
849	70	1026 NO 19TH ST	RES	POOR	VB	SECY OF HUD	BORDENTOWN NJ

BLOCK	Lot	STREET	USE	COND	O/V	OWNER_NAME	OWNER_CITY
849	71	1921 RIVER AVE	RES	FAIR	occ	DURAN DIANA & ALBERT	CHERRYHILL NJ
849	76	1044 NO 19TH ST	RES	FAIR	occ	GOMEZ BRAILYN	CAMDEN NJ
850	1	1048 NO 20TH ST	RES	FAIR	occ	JAVIER RAFAEL & ANNA M	CAMDEN NJ
850	3	ES N 20TH 340 N RIVER AVE	SY	X	occ	BUTLER MELVIN & DEBORAH	CAMDEN NJ
850	4	ES N 20TH 320 N RIVER AVE	SY	X	occ	BUTLER MELVIN & DEBORAH	CAMDEN NJ
850	5	ES N 20TH 300 N RIVER AVE	SY	X	occ	PEREZ EVELYN	CAMDEN NJ
850	6	1038 NO 20TH ST	RES	FAIR	OCC	PEREZ EVELYN	CAMDEN NJ
850	8	1022 NO 20TH ST	RES	FAIR	occ	BROOME T S	CAMDEN NJ
850	9	1020 NO 20TH ST	RES	FAIR	occ	MIAH SHUGARIAH	CAMDEN NJ
850	10	1018 NO 20TH ST	RES	FAIR	occ	RODRIGUEZ JOSE A	PENNSAUKEN NJ
850	11	1010 NO 20TH ST	VL	X	VL	YARNITSKY S ET UX	CAMDEN, N J
850	12	SW 21ST & WAYNE AVE	VL	X	VL	BROOKS RONALD & CARTER BARBARA	PHILADELPHIA PA
850	13	WS N 21ST 360 N RIVER AVE	VL	X	VL	BROOKS RONALD & CARTER BARBARA	PHILADELPHIA PA
850	14	WS N 21ST 320 N RIVER AVE	PKG	X	occ	FECUSA EXPORT INC	CAMDEN NJ
850	15	1016 NO 20TH ST	RES	FAIR	occ	HERNANDEZ ANGEL M	CAMDEN NJ
850	16	1031 NO 21ST ST	RES	FAIR	occ	BONANO CARMEN L & RIVERA CARMEN	CAMDEN NJ
850	17	1027 NO 21ST ST	SY	X	occ	BONANO CARMEN L & RIVERA CARMEN	CAMDEN NJ
850	18	1023 NO 21ST ST	RES	FAIR	occ	DIAZ MARTA M	CAMDEN NJ
850	19	1019 NO 21ST ST	RES	FAIR	OCC	CABA ANA C	CAMDEN NJ
850	20	1014 NO 20TH ST	RES	FAIR	occ	FRAZIER G	CAMDEN NJ
850	21	1013 NO 21ST ST	RES	FAIR	occ	RIVERA ARMANDO	CAMDEN NJ
850	22	2001 RIVER AVE	R/C	FAIR	OCC	MALDONADO ANGEL L	CAMDEN NJ
850	23	2011 RIVER AVE	R/C	FAIR	OCC	ALCANTARA ELPIDIO	CAMDEN NJ
850	24	2013 RIVER AVE	RES	POOR	VB	YARNITSKY STEVE	CAMDEN NJ
850	25	2021 RIVER AVE	RES	FAIR	OCC	RIVERA ENRIQUE	CAMDEN NJ
850	26	2023 RIVER AVE	RES	POOR	VB	RIVERA ZORAIDA	CAMDEN NJ
850	49	2015 RIVER AVE	RES	FAIR	OCC	RODIGUEZ A ET UX	CAMDEN NJ

BLOCK	Lot	STREET	USE	COND	O/V	OWNER_NAME	OWNER_CITY
850	50	1017 NO 21ST ST	RES	POOR	OCC	HERNANDEZ DALIA CAROLINA	CAMDEN NJ
850	51	WS N 21ST 145 N RIVER AVE	SY	X	occ	HERNANDEZ DALIA CAROLINA	CAMDEN NJ
850	52	2017 RIVER AVE	RES	POOR	occ	JAPA MIOSOOTYS	CAMDEN NJ
850	53	2019 RIVER AVE	RES	FAIR	occ	3P MANAGEMENT PARTNERS LLP	CHERRY HILL NJ
850	57	1021 NO 21ST ST	RES	POOR	VB	RYAN JAMES	CAMDEN NJ
850	60	2012 WAYNE AVE	RES	FAIR	occ	DELGADO LUIS	LAKEWOOD NJ
851	27	SE 21ST & WAYNE AVE	SY	X	OCC	ALASKA SEABOARD PARTNERS	CAMDEN NJ
851	28	1040 NO 21ST ST	RES	GOOD	occ	JAVIER RAFAEL & ANNA	CAMDEN NJ
851	29	1032 NO 21ST ST	RES	POOR	VB	ORTIZ JOSE	CAMDEN NJ
851	31.01	1022 NO 21ST ST	RES	GOOD	occ	CRAMER HILL COMMUNITY DEVELOPMENT C	CAMDEN NJ
851	31.02	1024 NO 21ST ST	RES	GOOD	occ	CAMDEN REDEVELOPMENT AGENCY	CAMDEN NJ
851	31.03	1026 NO 21ST ST	RES	GOOD	occ	PLACENCIA ELVIS	CAMDEN NJ
851	35	1014 NO 21ST ST	RES	FAIR	occ	DIAZ LEONCIO	CAMDEN NJ
851	36	1012 NO 21ST ST	RES	FAIR	occ	NUNEZ RAMON E & ABDIA I	CAMDEN NJ
851	37	1045 NO 22ND ST	RES	FAIR	occ	MORALES MIGUEL	CHERRY HILL NJ
851	38	WS N 22ND 300 N RIVER AVE	SY	X	occ	CONTRERAS ALVARO R	CAMDEN NJ
851	39	1033 NO 22ND ST	RES	FAIR	occ	NUNEZ SONIA	CAMDEN NJ
851	40	1029 NO 22ND ST	RES	POOR	occ	WOLLECK E J ET UX	CAMDEN N.J.
851	41	WS N 22ND 180 N RIVER AVE	SY	X	occ	MONT BONNIE	CAMDEN NJ
851	42	1019 NO 22ND ST	RES	FAIR	occ	MONT BONNIE	CAMDEN NJ
851	43	2103 RIVER AVE	COM	FAIR	occ	2101 INC	MARLTON NJ
851	44	2111 RIVER AVE	RES	POOR	OCC	DIAZ EVELYN	CAMDEN NJ
851	45	2115 RIVER AVE	RES	FAIR	occ	WOLLICK ANNA M & JOHN P	CAMDEN NJ
851	46	2117 RIVER AVE	RES	FAIR	OCC	MORALES MINERVA	CAMDEN NJ
851	47	2119 RIVER AVE	RES	POOR	VB	RICCARDO PETER ET-UX	CAMDEN NJ
851	48	2123 RIVER AVE	VL	X	VL	DANIELS PHILLIP T	CAMDEN NJ
851	54	2121 RIVER AVE	RES	POOR	OCC	DANIELS PHILLIP	CAMDEN NJ

BLOCK	Lot	STREET	USE	COND	O/V	OWNER_NAME	OWNER_CITY
851	55	1018 NO 21ST ST	RES	FAIR	occ	KLEIN YITZCHOK	CAMDEN NJ
851	56	1016 NO 21ST ST	RES	POOR	occ	DELGADO ESTHER	CAMDEN NJ
851	58	1030 NO 21ST ST	RES	FAIR	occ	GARCIA LOURDES	LAKELAND FL
851	59	WS N 22ND 40 S WAYNE AVE	SY	X	occ	MORALES MIGUEL	CHERRY HILL NJ
851	61	1027 NO 22ND ST	RES	FAIR	occ	EDWARDS PATRICIA	CAMDEN NJ
851	62	WS N 22ND 100 N RIVER AVE	GDN	X	occ	MONT BONNIE LEE	CAMDEN NJ
852	2	1034 NO 22ND ST	RES	FAIR	occ	JACKSON RICHARD JR ET UX	CAMDEN NJ
852	3	1032 NO 22ND ST	RES	GOOD	occ	LAWYER C H ET UX	CAMDEN NJ
852	5	1028 NO 22ND ST	RES	FAIR	occ	FAMILY COUNSELLING SERVICE INC	CAMDEN NJ
852	7	ES N 22ND 120 N RIVER AVE	PKG	X	occ	FAMILY COUNSELLING SERVICE INC	CAMDEN NJ
852	8	ES N 22ND 100 N RIVER AVE	PKG	X	occ	FAMILY COUNSELLING SERVICE INC	CAMDEN NJ
852	9	1047 NO 23RD ST	R/C	POOR	VB	LARACUENTE RAFAEL & SONIA	CAMDEN NJ
852	10	1045 NO 23RD ST	RES	FAIR	occ	LARACUENTE RAFAEL & SONIA	PENNSAUKEN NJ
852	11	WS N 23RD 340 N RIVER AVE	SY	X	occ	LARACUENTE RAFAEL & SONIA	CAMDEN NJ
852	13	WS N 23RD 300 N RIVER AVE	SY	X	occ	LEON ANGEL M	CAMDEN NJ
852	14	1033 NO 23RD ST	RES	FAIR	occ	LEON ANGEL M ET UX	CAMDEN NJ
852	15	WS N 23RD 260 N RIVER AVE	SY	X	occ	HERNANDEZ ISIDRO & HERNANDEZ LAURA	WILLIAMSTOWN NJ
852	16	1029 NO 23RD ST	RES	FAIR	OCC	HERNANDEZ ISIDRO & HERNANDEZ LAURA	WILLIAMSTOWN NJ
852	17	1027 NO 23RD ST	RES	FAIR	OCC	DEMBY TERRELLE N	CAMDEN NJ
852	19	1021 NO 23RD ST	RES	FAIR	occ	HENRIQUEZ NARCISA	CAMDEN NJ
852	20	1015 NO 23RD ST	RES	FAIR	occ	RODRIGUEZ ROBERTO	CAMDEN NJ
852	21	1013 NO 23RD ST	RES	FAIR	OCC	BATISTA MARIA & JOANNA	CAMDEN NJ
852	22	1009 NO 23RD ST	RES	FAIR	OCC	MORALES LUIS & VALERIE	CAMDEN NJ
852	23	2209 RIVER AVE	RES	FAIR	occ	MINIER JOVANNY	BRONX NY
852	24	2213 RIVER AVE	COM	FAIR	OCC	DALAL SHRIDATT	CAMDEN NJ
852	25	2215 RIVER AVE	R/C	POOR	VB	SANCHEZ MARCOS & ISABEL ORTIZ	CAMDEN NJ
852	26	2217 RIVER AVE	RES	POOR	VB	FLETCHER EDWARD D	CAMDEN NJ

BLOCK	Lot	STREET	USE	COND	O/V	OWNER_NAME	OWNER_CITY
852	27	2219 RIVER AVE	RES	FAIR	occ	ABED ZAYED S	BORDENTOWN NJ
852	28	2223 RIVER AVE	RES	FAIR	occ	RUIZ, E ET UX	CAMDEN NJ
852	29	2225 RIVER AVE	PKG	X	occ	TORRES NORMA I	CAMDEN NJ
852	59.01	1042 NO 22ND ST	RES	GOOD	occ	CAMDEN REDEVELOPMENT AGENCY	CAMDEN NJ
852	60	ES N 22ND 160 N RIVER AVE	RES	FAIR	occ	FAMILY COUNSELLING SERVICE INC	CAMDEN NJ
852	62	1038 NO 22ND ST	RES	FAIR	occ	VILLAFANE SERAFINA	CAMDEN NJ
852	63	1040 NO 22ND ST	RES	FAIR	occ	ALDEBOL JAIME ET UX	CAMDEN NJ
852	65	1011 NO 23RD ST	RES	POOR	VB	NJ HOUSING & MORTGAGE FINANCE AGENC	TRENTON NJ
852	66	2221 RIVER AVE	RES	FAIR	occ	NUNEZ LLC	CHERRY HILL NJ
852	80	2203 RIVER AVE	COM	FAIR	occ	DIAZ JOSE	CAMDEN NJ
853	2	938 NO 19TH ST	RES	FAIR	OCC	SKINNER ROBERT	TABERNACLE NJ
853	7	939 NO 20TH ST	RES	POOR	VB	LEVERETT NEUMAN	BURLINGTON NJ
853	28	936 NO 19TH ST	RES	POOR	VB	RUIZ NORMA	CAMDEN NJ
853	29	934 NO 19TH ST	RES	FAIR	OCC	CARTER, WAYNE ET UX	CAMDEN NJ
853	30	932 NO 19TH ST	RES	FAIR	OCC	ACEVEDO MIRIAM M	CAMDEN NJ
853	31	930 NO 19TH ST	RES	POOR	VB	CITY OF CAMDEN	CAMDEN NJ
853	32	928 NO 19TH ST	RES	FAIR	occ	LUCAS RENA ET VIR	CAMDEN NJ
853	33	926 NO 19TH ST	RES	POOR	VB	MONEY B (TR)	ORLANDO FLA
853	34	924 NO 19TH ST	RES	FAIR	OCC	CALDERON DESIDERO & CRUZ	CAMDEN NJ
853	35	922 NO 19TH ST	RES	FAIR	occ	GARCIA YOHAIRIS	CAMDEN NJ
853	36	920 NO 19TH ST	RES	FAIR	occ	RODRIGUEZ JOSE ET UX	CAMDEN NJ
853	37	918 NO 19TH ST	RES	FAIR	OCC	GARCIA YOHAIRSIS & DE LA ROSA DIONI	CAMDEN NJ
853	38	916 NO 19TH ST	RES	FAIR	occ	RODRIGUEZ ISRAEL & MIGDALIA	CAMDEN NJ
853	39	914 NO 19TH ST	RES	FAIR	occ	HERNANDEZ ROBERTO	CAMDEN NJ
853	40	912 NO 19TH ST	RES	FAIR	occ	MIRANDA NUBIA	CAMDEN NJ
853	41	910 NO 19TH ST	RES	FAIR	OCC	FIGUEROA FELIX	CAMDEN NJ
853	42	908 NO 19TH ST	RES	POOR	VB	RUIZ TEODOSIO ET UX	CAMDEN NJ

BLOCK	Lot	STREET	USE	COND	O/V	OWNER_NAME	OWNER_CITY
853	43	906 NO 19TH ST	RES	POOR	VB	WEXLER HOWARD & BARBARA	BROOKLYN NY
853	44	904 NO 19TH ST	RES	FAIR	occ	HERNANDEZ EDGAR	SANFORD FL
853	45	902 NO 19TH ST	RES	FAIR	occ	ESPINAL HILCE	CAMDEN NJ
853	46	900 NO 19TH ST	RES	FAIR	occ	CARRION ANGEL L	NEW CASTLE DE
853	47	937 NO 20TH ST	RES	FAIR	occ	DEFINITIVE PROPERTIES	OAKLYN NJ
853	48	935 NO 20TH ST	RES	FAIR	occ	MARTINEZ CARLOS R	CAMDEN NJ
853	49	933 NO 20TH ST	RES	POOR	VB	LEVERETT NEUMAN	CAMDEN NJ
853	50	931 NO 20TH ST	RES	FAIR	OCC	MELVINS PEARL, LARRY & GORDON	CAMDEN NJ
853	51	929 NO 20TH ST	RES	FAIR	occ	HERNANDEZ GLORIA	CAMDEN NJ
853	52	927 NO 20TH ST	RES	FAIR	occ	DURAN ANTONIO	CAMDEN NJ
853	53	925 NO 20TH ST	RES	FAIR	OCC	DURAN DANIEL	CAMDEN NJ
853	54	923 NO 20TH ST	RES	FAIR	OCC	OQUENDO VINCENTE ET UX	CAMDEN NJ
853	55	921 NO 20TH ST	RES	FAIR	occ	CARUSO JOSEPH S	CAMDEN NJ
853	56	919 NO 20TH ST	RES	POOR	VB	LEVERETT NEUMAN	CAMDEN NJ
853	57	917 NO 20TH ST	RES	FAIR	OCC	LABOY, CANDIDA	CAMDEN NJ
853	58	915 NO 20TH ST	RES	GOOD	OCC	ALVAREZ MERCEDES	PENNSAUKEN NJ
853	59	913 NO 20TH ST	RES	FAIR	occ	IRIZARRY M ET UX	CAMDEN N.J.
853	60	911 NO 20TH ST	RES	FAIR	OCC	GARCIA LOURDES	LAKELAND FL
853	61	909 NO 20TH ST	RES	FAIR	OCC	BETANCOURT, R ETUX	CAMDEN NJ
853	62	907 NO 20TH ST	RES	FAIR	occ	PAZ JOSE HORACIO ETUX	CAMDEN NJ
853	63	905 NO 20TH ST	RES	FAIR	occ	GARCIA LOURDES	LAKELAND FL
853	64	903 NO 20TH ST	RES	POOR	OCC	SOSA REJINO TR	CAMDEN NJ
853	65	901 NO 20TH ST	RES	GOOD	OCC	SOSA REJINO TR	CAMDEN NJ
853	66	1906 RIVER AVE	RES	GOOD	occ	CAMDEN CITY REDEVELOPMENT CORP	CAMDEN NJ
854	2	REAR 2006-2010 RIVER AVE	RES	GOOD	OCC	GOOSEBERRY N	CAMDEN NJ
854	9	2022 RIVER AVE	R/C	POOR	OCC	LI TAN HUNG	CAMDEN NJ
854	10	2010 RIVER AVE	RES	POOR	OCC	BAUTISTA BELEN	CAMDEN NJ

BLOCK	Lot	STREET	USE	COND	O/V	OWNER_NAME	OWNER_CITY
854	11	2008 RIVER AVE	RES	FAIR	occ	FIGUEROA DARLENE R & GOOSEBERRY JER	CAMDEN NJ
854	12	2020 RIVER AVE	RES	POOR	VB	CULLER NEAL	CAMDEN NJ
854	13	2018 RIVER AVE	RES	FAIR	occ	CARTAGENA SARA	TAMPA FLA
854	14	2016 RIVER AVE	RES	FAIR	occ	GONZALEZ ROBERTO ET UX	CAMDEN, NJ
854	15	2000 RIVER AVE	R/C	FAIR	occ	ABREU JOSE & NUNEZ JUAN	CAMDEN NJ
854	16	2002 RIVER AVE	RES	FAIR	occ	LEBRON, F	CAMDEN NJ
854	26	NE 20TH & HAYES AVE	RES	GOOD	occ	CAMDEN CITY REDEVELOPMENT CORP	CAMDEN NJ
854	39	NW 21ST & HAYES AVE	RES	GOOD	occ	CAMDEN CITY REDEVELOPMENT CORP	CAMDEN NJ
854	49	SS RIVER 60 W OF 21ST ST	VL	X	VL	BAUTISTA BELEN	CAMDEN NJ
854	51	WS N 21ST 260 N HAYES AVE	MUL	GOOD	occ	CAMDEN CITY REDEVELOPMENT CORP	CAMDEN NJ
854	52	WS N 21ST 280 N HAYES AVE	MUL	GOOD	occ	CAMDEN CITY REDEVELOPMENT CORP	CAMDEN NJ
854	74	2004 RIVER AVE	RES	FAIR	occ	DO DUNG	CHERRY HILL NJ
854	75	2006 RIVER AVE	RES	POOR	occ	JAVIER ELINO	CAMDEN NJ
854	77	REAR 2002 RIVER AVE	RES	POOR	occ	LEBRON, F	CAMDEN NJ
854	78	REAR 2002-2004 RIVER AVE	GAR	POOR	VB	DO DUNG	CHERRY HILL NJ
854	79	REAR 2004-2006 RIVER AVE	GAR	POOR	VB	DOUGHTEN ET UX	CAMDEN NJ
855	1	2112 RIVER AVE	RES	FAIR	occ	NUNEZ LUIS F	PENNSAUKEN NJ
855	3	2118 RIVER AVE	IND	POOR	occ	RIVER ROAD INVESTORS CORP	CAMDEN NJ
855	4	921 NO 22ND ST	RES	POOR	VB	MENDEZ JORGE L	CAMDEN NJ
855	6	919 NO 22ND ST	RES	FAIR	occ	NJ HOUSING & MORTGAGE FINANCE AGENC	TRENTON NJ
855	7	2106 RIVER AVE	IND	FAIR	occ	SANCHEZ HELEN MARIE	CAMDEN NJ
855	8	2124 RIVER AVE	IND	POOR	occ	RIVER ROAD INVESTORS CORP	CAMDEN NJ
855	17	936 NO 21ST ST	VL	Χ	VL	TROCHE JOSE & FELICIANO PEDRO	CAMDEN NJ
855	18	934 NO 21ST ST	VL	X	VL	TROCHE JOSE & FELICIANO PEDRO	CAMDEN NJ
855	20	931 NO 22ND ST	RES	POOR	VB	MADARANG VA	CAMDEN N.J.
855	21	911 NO 22ND ST	RES	FAIR	occ	KEOUGHAN MARTIN	COLLINGSWOOD NJ
855	22	918 NO 21ST ST	RES	FAIR	occ	HENRIQUEZ JOSE	CAMDEN NJ

BLOCK	Lot	STREET	USE	COND	O/V	OWNER_NAME	OWNER_CITY
855	64	901 NO 22ND ST	RES	FAIR	occ	RODRIQUEZ JENNIFER	CAMDEN NJ
855	65	903 NO 22ND ST	RES	FAIR	occ	LOPEZ MARLON	CAMDEN NJ
855	66	905 NO 22ND ST	RES	POOR	VB	KROPILAK GLENN	CAMDEN NJ
855	67	907 NO 22ND ST	RES	POOR	VB	TROCHE JOSE S SR	CAMDEN NJ
855	68	909 NO 22ND ST	RES	FAIR	occ	FELIU MAGDALENA	CAMDEN NJ
855	69	913 NO 22ND ST	RES	FAIR	occ	BRYAN BRENTON K	CAMDEN NJ
855	70	915 NO 22ND ST	RES	POOR	OCC	MENDEZ JORGE L	CAMDEN NJ
855	71	917 NO 22ND ST	RES	FAIR	OCC	RAMOS ALBERTO & MOJICA DEBORAH	CAMDEN NJ
855	72	923 NO 22ND ST	RES	POOR	VB	DENT, T C	CAMDEN, N J
855	73	941 NO 22ND ST	IND	POOR	occ	RUSHWORTH JOHN	PENNSAUKEN NJ
855	80	900 NO 21ST ST	RES	FAIR	OCC	MADERA JUAN	CAMDEN NJ
855	81	902 NO 21ST ST	RES	FAIR	OCC	NEGRI BARBARA E	WOODLYNNE NJ
855	82	904 NO 21ST ST	RES	FAIR	occ	RODRIGUEZ ANABELLE	CAMDEN NJ
855	83	906 NO 21ST ST	RES	FAIR	OCC	ALLEGRINO ALDO & RAQUEL	PENNSAUKEN NJ
855	84	908 NO 21ST ST	RES	FAIR	OCC	ALLEGRINI ALDO J & RAQUEL	PENNSAUKEN NJ
855	85	910 NO 21ST ST	RES	FAIR	OCC	RIVERA JOSE	WILLIAMSTOWN NJ
855	86	912 NO 21ST ST	RES	POOR	VB	CITY OF CAMDEN	CAMDEN NJ
855	87	914 NO 21ST ST	RES	FAIR	OCC	ARLINE BRIAN & JOHNSON-ARLINE J	VOORHEES NJ
855	88	916 NO 21ST ST	RES	FAIR	OCC	IZQUIERDO RENE & GONZALEZ ISAMAR	CAMDEN NJ
855	89	920 NO 21ST ST	RES	FAIR	OCC	HERNANDEZ MARIA	CAMDEN NJ
855	90	922 NO 21ST ST	RES	FAIR	occ	RUSHWORTH JOHN	PENNSAUKEN NJ
855	91	924 NO 21ST ST	RES	FAIR	OCC	FLADGER JADE	PENNSAUKEN NJ
855	92	926 NO 21ST ST	RES	FAIR	OCC	COSME ANGEL LUIZ	CAMDEN NJ
855	93	928 NO 21ST ST	RES	FAIR	OCC	LEBRON MILDRED	CAMDEN NJ
855	94	930 NO 21ST ST	RES	FAIR	OCC	RUSHWORTH JOHN H	PENNSAUKEN NJ
855	95	932 NO 21ST ST	RES	POOR	VB	RAMOS CARMELO	CAMDEN NJ
855	96	925 NO 22ND ST	RES	FAIR	OCC	CANDELERIO ISRAEL	CAMDEN NJ

BLOCK	Lot	STREET	USE	COND	O/V	OWNER_NAME	OWNER_CITY
855	97	927 NO 22ND ST	RES	FAIR	occ	ROMAN ISABEL	CAMDEN NJ
855	98	929 NO 22ND ST	RES	FAIR	occ	FLORES RICARDO	CAMDEN NJ
855	99	933 NO 22ND ST	RES	FAIR	occ	RUIZ DAGMARIS	CAMDEN NJ
855	100	935 NO 22ND ST	RES	FAIR	occ	BERRIOS SONIA	CAMDEN NJ
856	5	922 NO 22ND ST	RES	FAIR	occ	FERNANDEZ MARCO D & ROSEMARY E	CAMDEN NJ
856	8	2204 RIVER AVE	RES	POOR	occ	METOYER YOLANDA	CAMDEN NJ
856	9	2208 RIVER AVE	VL	X	VL	RIVERA JOSE L	CHERRY HILL NJ
856	11	WS N 23RD 100 S RIVER AVE	R/C	POOR	occ	RUSHWORTH JOHN	PENNSAUKEN NJ
856	12	2198 RIVER AVE	R/C	FAIR	occ	NUNEZ LLC	CHERRY HILL NJ
856	13	2200 RIVER AVE	RES	FAIR	occ	MASSARWEH SAMI	PENNSAUKEN NJ
856	20	2210 RIVER AVE	RES	POOR	VB	MORALES TOMICA SHERRELL	VOORHEES NJ
856	21	2212 RIVER AVE	RES	POOR	VB	MORALES TOMICA SHERRELL	VOORHEES NJ
856	22	2214 RIVER AVE	RES	FAIR	occ	NUNEZ LLC	CHERRY HILL NJ
856	23	2216 RIVER AVE	RES	FAIR	occ	NUNEZ LLC	CHERRY HILL NJ
856	24	2218 RIVER AVE	R/C	FAIR	OCC	NUNEZ LLC	CHERRY HILL NJ
856	25	2220 RIVER AVE	R/C	FAIR	occ	NUNEZ LLC	CHERRY HILL NJ
856	26	SS RIVER 60 E 22ND ST	VL	X	VL	RUSHWORTH JOHN	PENNSAUKEN NJ
856	27	989 NO 23RD ST	RES	FAIR	OCC	NUNEZ RAMON	CAMDEN NJ
856	28	991 NO 23RD ST	RES	FAIR	OCC	CABA MARILIN	CAMDEN NJ
856	29	993 NO 23RD ST	RES	FAIR	occ	NUNEZ LLC	CHERRY HILL NJ
856	30	995 NO 23RD ST	RES	FAIR	occ	ADM OF VET AFFAIRS	CHERRYHILL NJ
856	36	2202 RIVER AVE	RES	FAIR	OCC	ROCCO LOUIS N & ROCCO MARK	PHILADELPHIA PA
856	38	930 NO 22ND ST	R/C	POOR	OCC	RUSHWORTH JOHN ET UX	PENNSAUKEN NJ
856	39	ES N 22ND 200 N HAYES AVE	R/C	POOR	occ	RUSHWORTH JOHN ET UX	PENNSAUKEN NJ
856	40	914 NO 22ND ST	VL	X	VL	MAGNETIC METALS CO	CAMDEN NJ
856	41	932 NO 22ND ST	R/C	POOR	occ	RUSHWORTH JOHN ET UX	PENNSAUKEN NJ
856	42	987 NO 23RD ST	RES	FAIR	OCC	NUNEZ JOSE LUIS & MARIA L	CAMDEN NJ

BLOCK	Lot	STREET	USE	COND	O/V	OWNER_NAME	OWNER_CITY
856	43	985 NO 23RD ST	RES	FAIR	occ	JOHNSON KIA S	ERIAL NJ
856	44	983 NO 23RD ST	RES	FAIR	occ	NUNEZ LLC	CHERRYHILL NJ
856	45	981 NO 23RD ST	VL	X	VL	CEJAS ARTEMIO	CAMDEN NJ
856	46	975 NO 23RD ST	RES	FAIR	occ	NUNEZ JOSE F & MARIA	CAMDEN NJ
856	48	924 NO 22ND ST	RES	FAIR	occ	RODRIGUEZ MARINO & ISIDRA	CAMDEN NJ
856	51	916 NO 22ND ST	VL	X	VL	MAGNETIC METALS CO	CAMDEN NJ
856	52	ES N 22ND 180 N HAYES AVE	SY	X	OCC	RODRIGUEZ MARINO & ISIDRA	CAMDEN NJ
856	53	ES N 22ND 120 N HAYES AVE	VL	X	VL	FERNANDEZ MARCO D & ROSEMARY E	CAMDEN NJ
856	54	ES N 22ND 100 N HAYES AVE	VL	X	VL	MAGNETIC METALS CO	CAMDEN NJ
856	60	NW 23RD & HAYES AVE	VL	X	VL	MAGNETIC METALS CO	CAMDEN NJ
856	61	NE 22ND & HAYES AVE	VL	X	VL	MAGNETIC METALS CO	CAMDEN NJ
856	62	977 NO 23RD ST	RES	FAIR	occ	SERFASS DAVID A ET UX	CAMDEN NJ
856	63	973 NO 23RD ST	RES	FAIR	occ	TORRES MARIO ET UX	PENNSAUKEN NJ
856	75	ES N 22ND 265 N HAYES AVE	R/C	POOR	occ	RUSHWORTH JOHN	PENNSAUKEN NJ
857	31	ES N 23RD 260 N RIVER AVE	PKG	X	occ	FEDERATION OF PENTECOSTAL CHURCHES	CAMDEN NJ
857	32	ES N 23RD 220 N RIVER AVE	PKG	X	occ	FEDERATION OF PENTECOSTAL CHURCHES	CAMDEN NJ
857	33	1026 NO 23RD ST	PKG	X	occ	FEDERATION OF PENTECOSTAL CHURCHES	CAMDEN NJ
857	34	1020 NO 23RD ST	PKG	X	OCC	FEDERATION OF PENTECOSTAL CHURCHES	CAMDEN NJ
857	36	2318 WAYNE AVE	RES	FAIR	OCC	RIVERA MARIA & AVILES CARLOS	CAMDEN NJ
857	41	REAR 2302-2326 WAYNE AVE	VL	X	VL	CITY OF CAMDEN	CAMDEN N.J.
857	42	1029 NO 24TH ST	RES	FAIR	occ	SMITH RICHARD C JR	CAMDEN NJ
857	43	WS N 24TH 240 N RIVER AVE	SY	X	OCC	SMITH RICHARD C JR	CAMDEN NJ
857	44	WS N 24TH 220 N RIVER AVE	SY	X	OCC	SMITH RICHARD C	CAMDEN NJ
857	45	WS N 24TH 200 N RIVER AVE	SY	X	occ	SMITH RICHARD C	CAMDEN NJ
857	46	WS N 24TH 180 N RIVER AVE	SY	X	occ	ORDENANA-BENAVIDEN IVANIA D	CAMDEN NJ
857	47	WS N 24TH 160 N RIVER AVE	SY	X	occ	ORDENANA-BENAVIDEZ IVANIA D	CAMDEN NJ
857	48	1015 NO 24TH ST	RES	FAIR	OCC	RODRIGUEZ GUILLERMO A	CAMDEN NJ

BLOCK	Lot	STREET	USE	COND	O/V	OWNER_NAME	OWNER_CITY
857	49	WS N 24TH 100 N RIVER AVE	SY	X	occ	RODRIGUEZ GUILLERMO A	CAMDEN NJ
857	50	2305 RIVER AVE	INST	FAIR	occ	FEDERATION OF PENTECOSTAL CHURCHES	CAMDEN NJ
857	51	NS RIVER 80 E 23RD ST	INST	FAIR	occ	FEDERATION OF PENTECOSTAL CHURCHES	CAMDEN NJ
857	53	2313 RIVER AVE	VL	X	VL	ECHEVARRIA ORLANDO	PENNSAUKEN NJ
857	54	2315 RIVER AVE	RES	FAIR	occ	ECHEVARRIA ORLANDO	PENNSAUKEN NJ
857	55	2317 RIVER AVE	IND	FAIR	occ	HOLSCHER E H ET UX	CAMDEN NJ
857	56	2319 RIVER AVE	R/C	FAIR	occ	CRESCENT BOTTLING COMPANY INC	CAMDEN NJ
857	64	2302 WAYNE AVE	RES	FAIR	occ	LAZUSKY LINDA M	CAMDEN NJ
857	69	2304 WAYNE AVE	RES	FAIR	occ	PALERMO JOHN J	PENNSAUKEN NJ
857	70	2306 WAYNE AVE	RES	FAIR	occ	SEGUINOT JUAN P	CAMDEN NJ
857	71	2308 WAYNE AVE	RES	FAIR	occ	HERNANDEZ ANGEL M	CAMDEN NJ
857	72	2310 WAYNE AVE	RES	FAIR	occ	BURGOS JACQUELINE	MAPLE SHADE NJ
857	73	2312 WAYNE AVE	RES	FAIR	occ	HERNANDEZ RAMON A	OAKLYN NJ
857	74	2314 WAYNE AVE	RES	FAIR	occ	LAGUAL REYNA Y	CAMDEN NJ
857	75	2316 WAYNE AVE	RES	FAIR	occ	CURTIS ANDRE L	MERCHANTVILLE NJ
857	76	2320 WAYNE AVE	RES	FAIR	occ	COHEN SAMUEL P	PENNSAUKEN NJ
857	77	2322 WAYNE AVE	RES	FAIR	occ	CABAN LUZ MARIA	CAMDEN NJ
857	78	2324 WAYNE AVE	RES	FAIR	occ	AMERICAN HOUSING TRUST VI	CAMDEN NJ
857	79	2326 WAYNE AVE	RES	FAIR	occ	RIVERA JOSE	CHERRYHILL NJ
858	1	1046 NO 24TH ST	RES	FAIR	occ	LUU KIET VAN	CAMDEN NJ
858	2	1044 NO 24TH ST	VL	X	VL	CITY OF CAMDEN	CAMDEN NJ
858	3	ES N 24TH 40 S OF WAYNE	SY	X	occ	VARGAS NEREIDA	CAMDEN NJ
858	4	1040 NO 24TH ST	RES	POOR	occ	VARGAS NEREIDA	CAMDEN NJ
858	5	1038 NO 24TH ST	SY	X	occ	MORALES LYDIA E	CAMDEN NJ
858	7	1032 NO 24TH ST	RES	FAIR	OCC	MORALES LYDIA E ET AL	CAMDEN NJ
858	8	1030 NO 24TH ST	RES	FAIR	OCC	SANTOS JORGE ET AL	CAMDEN NJ
858	9	1028 NO 24TH ST	RES	FAIR	occ	TAVERA RAMON & FORTUNA MELIDO	CAMDEN NJ

BLOCK	Lot	STREET	USE	COND	O/V	OWNER_NAME	OWNER_CITY
858	10	1022 NO 24TH ST	RES	FAIR	occ	SOTO ANNETTE	CAMDEN NJ
858	17	1000 NO 24TH ST	R/C	FAIR	occ	CRESCENT BOTTLING COMPANY INC	CAMDEN NJ
858	20	1041 NO 25TH ST	VL	X	VL	DERECH EMUNAH ASSOCS	LAKEWOOD NJ
858	21	1039 NO 25TH ST	VL	X	VL	BEIDEMAN BERTHA	CAMDEN NJ
858	22	1037 NO 25TH ST	RES	FAIR	occ	RIOS PEDRO D	CAMDEN NJ
858	23	1033 NO 25TH ST	RES	FAIR	occ	PIERCE GUY	CAMDEN NJ
858	24	1031 NO 25TH ST	RES	GOOD	occ	LANTIGUA-RODRIGUEZ EDWIN	CAMDEN NJ
858	25	WS N 25TH 200 N RIVER AVE	RES	POOR	VB	FITZPATRICK GAIL	CAMDEN NJ
858	26	1023 NO 25TH ST	RES	FAIR	occ	FITZPATRICK GAIL	CAMDEN NJ
858	27	WS N 25TH 160 N RIVER AVE	SY	X	occ	FITZPATRICK GAIL	CAMDEN NJ
858	28	1017 NO 25TH ST	RES	POOR	occ	MIRANDA JULIO	CAMDEN NJ
858	30	1015 NO 25TH ST	RES	POOR	occ	PHILLIPS ANTHONY R	CAMDEN NJ
858	31	1013 NO 25TH ST	IND	FAIR	occ	SCHIMPF L E	CAMDEN NJ
858	32	1001 NO 25TH ST	IND	FAIR	occ	HOLSCHER, K F ETUX	CAMDEN, N J
858	62	1012 NO 24TH ST	СОМ	POOR	VB	VITAGLIANO GREGORY ET UX	CAMDEN NJ
858	63	1010 NO 24TH ST	IND	FAIR	occ	CRESCENT BOTTLING CO	CAMDEN, NJ
858	64	1016 NO 24TH ST	RES	FAIR	occ	FRANCIS ALBINO	CAMDEN NJ
858	65	1014 NO 24TH ST	RES	FAIR	OCC	MARTINEZ JOSE R	CAMDEN NJ
858	72	REAR SW 25TH & WAYNE AVE	VL	X	VL	DERECH EMUNAH ASSOCS	LAKEWOOD NJ
859	33	1046 NO 25TH ST	RES	FAIR	occ	ORTIZ CALIXTO	CAMDEN NJ
859	34	1044 NO 25TH ST	RES	FAIR	occ	VIDAL HEIDY K	CAMDEN NJ
859	35	1042 NO 25TH ST	RES	FAIR	occ	DO DUNG	CHERRY HILL NJ
859	36	1036 NO 25TH ST	RES	FAIR	occ	TAPPER CHRISTOPHER	CAMDEN NJ
859	37	1032 NO 25TH ST	VL	X	VL	LOUIS E SCHIMPF INC	CAMDEN NJ
859	38	1030 NO 25TH ST	VL	X	VL	SCHIMPF LOUIS E INC	CAMDEN NJ
859	39	1028 NO 25TH ST	VL	X	VL	SCHIMPF, JOHN A	CAMDEN NJ
859	41	1012 NO 25TH ST	IND	FAIR	OCC	SCHIMPF L E	CAMDEN NJ

BLOCK	Lot	STREET	USE	COND	O/V	OWNER_NAME	OWNER_CITY
859	43	1008 NO 25TH ST	RES	POOR	VB	EGASSEM DEVELOPMENT	CAMDEN NJ
859	44	1006 NO 25TH ST	RES	POOR	occ	MENDOZA JUSTA	CAMDEN NJ
859	45	1004 NO 25TH ST	RES	FAIR	occ	MELENDEZ MIGUEL A JR	PENNSAUKEN NJ
859	46	1002 NO 25TH ST	RES	FAIR	occ	ABED ABED	CAMDEN NJ
859	47	1000 NO 25TH ST	R/C	FAIR	occ	HOPE AND SUCCESS INVESTMENTS LLC	WEST BERLIN NJ
859	48	1043 NO 26TH ST	RES	GOOD	occ	RODRIGUEZ ALICIA & MILAGROS	CAMDEN NJ
859	49	1039 NO 26TH ST	RES	FAIR	OCC	ABED ZAYED S	BORDENTOWN NJ
859	50	1037 NO 26TH ST	RES	GOOD	OCC	LOPEZ ANGEL	CAMDEN NJ
859	52	1029 NO 26TH ST	RES	GOOD	occ	NJ HOUSING & MORTGAGE FINANCE AGENC	TRENTON NJ
859	53	1027 NO 26TH ST	RES	FAIR	occ	KLEIN YITZCHOK	CAMDEN NJ
859	54	1021 NO 26TH ST	SY	X	occ	SALINAS JUAN & FRANCES	CAMDEN NJ
859	55	1019 NO 26TH ST	SY	X	occ	DO DUNG	CAMDEN NJ
859	56	1013 NO 26TH ST	RES	FAIR	occ	DO DUNG	CHERRY HILL NJ
859	57	1011 NO 26TH ST	RES	FAIR	occ	TAVERA RAMON	PASADENA, CA
859	58	WS N 26TH 80 N RIVER AVE	VL	X	VL	TAVERA RAMON	PASADENA CA
859	59	1007 NO 26TH ST	RES	FAIR	occ	PERALES IRMA	CAMDEN NJ
859	60	1003 NO 26TH ST	R/C	POOR	occ	MORALES MIGUEL	CHERRY HILL NJ
859	61	1001 NO 26TH ST	R/C	FAIR	OCC	MORALES MIGUEL	CHERRY HILL NJ
859	70	1040 NO 25TH ST	RES	FAIR	OCC	GONZALEZ MARILYN	CAMDEN NJ
860	1	SE 26TH & WAYNE AVE	SY	X	occ	CITY OF CAMDEN	CAMDEN NJ
860	2	ES N 26TH 20 S WAYNE AVE	SY	X	occ	CITY OF CAMDEN	CAMDEN N.J.
860	3	ES N 26TH 40 S WAYNE AVE	SY	X	OCC	FAJARDO ALICIA P	CAMDEN NJ
860	4	1036 NO 26TH ST	RES	FAIR	OCC	FAJARDO ALICIA P	CAMDEN NJ
860	5	ES N 26TH 90 S WAYNE AVE	SY	X	occ	SECY OF HUD	HATBORO PA
860	6	1030 NO 26TH ST	RES	FAIR	OCC	TROCHE JOSE S SR	CAMDEN NJ
860	7	1026 NO 26TH ST	RES	FAIR	OCC	MASSARWEH SAMI	PENNSAUKEN NJ
860	9	1022-1024 NO 26TH ST	VL	X	VL	MASSARWEH SAMI	PENNSAUKEN NJ

BLOCK	Lot	STREET	USE	COND	O/V	OWNER_NAME	OWNER_CITY
860	10	ES N 26TH 180 N RIVER AVE	VL	X	VL	REESE ERNEST C	CAMDEN NJ
860	11	1018 NO 26TH ST	VL	X	VL	REESE ERNEST C	CAMDEN NJ
860	12	1016 NO 26TH ST	RES	FAIR	occ	MORALES SAUL E	CAMDEN NJ
860	13	1014 NO 26TH ST	RES	POOR	VB	CARUSO JOSEPH S	OAKLYN NJ
860	16	ES N 26TH 60 N RIVER AVE	IND	FAIR	occ	NGUY MINH & LETHI	PENNSAUKEN NJ
860	17	1004 NO 26TH ST	IND	FAIR	occ	DESHIELDS JAMES L & LILLIAN L	CAMDEN NJ
860	18	1000 NO 26TH ST	R/C	FAIR	OCC	MORALES SAUL	CAMDEN NJ
860	20	1041-1045 CAMBRIDGE ST	IND	FAIR	OCC	KOFOET BERNARD H	PENNSAUKEN NJ
860	23	1037 CAMBRIDGE ST	INST	FAIR	occ	CAMDEN BOARD OF EDUCATION	CAMDEN NJ
860	24	1033 CAMBRIDGE ST	INST	FAIR	occ	CAMDEN BOARD OF EDUCATION	CAMDEN NJ
860	25	WS CAMBRIDGE 60 N RIVER	INST	FAIR	occ	CAMDEN BOARD OF EDUCATION	CAMDEN N.J.
860	31	1001-1005 CAMBRIDGE ST	IND	FAIR	occ	DESHIELDS JAMES & LILLIAN	CAMDEN NJ
860	44	1028 NO 26TH ST	RES	FAIR	occ	RAMIREZ JOHN	CAMDEN NJ
861	32	SW 27TH & WAYNE AVE	VL	X	VL	CAMDEN BOARD OF EDUCATION	CAMDEN N.J.
861	33	WS N 27TH 21 S WAYNE AVE	VL	X	VL	CAMDEN BOARD OF EDUCATION	CAMDEN N.J.
861	34	WS N 27TH 43 S WAYNE AVE	SY	X	occ	CITY OF CAMDEN	CAMDEN NJ
861	35	1039 NO 27TH ST	RES	GOOD	occ	DEJESUS LUIS	CAMDEN NJ
861	36	1033 NO 27TH ST	INST	GOOD	OCC	SPANISH MENNONITE COUNCIL OF CHURCH	CAMDEN NJ
861	37	1028 CAMBRIDGE ST	RES	POOR	OCC	IZQUIERDO ESMERALDO	CAMDEN NJ
861	38	1027 NO 27TH ST	RES	FAIR	occ	SALAS ORLANDO & MAGALLY	CAMDEN NJ
861	39	1021 NO 27TH ST	RES	FAIR	occ	RUSHWORTH JOHN & EVELYN	PENNSAUKEN NJ
861	40	1019 NO 27TH ST	RES	POOR	OCC	CARCAMO JORAN	CAMDEN NJ
861	41	1017 NO 27TH ST	VL	X	VL	CARCAMO JORAN	CAMDEN NJ
861	42	1001 NO 27TH ST	R/C	POOR	VB	SANCHEZ PEDRO JAIME & CARMEN J	CAMDEN NJ
861	43	1029 NO 27TH ST	RES	FAIR	OCC	ROMERO ALFRED & HILDA GLORIA	CAMDEN NJ
861	45	1011 NO 27TH ST	VL	X	VL	ARZILLO CHARLES	CAMDEN NJ
862	1	SS RIVER 43 W OF 24TH ST	VL	X	VL	REICHMAN MAX	MARLTON NJ

BLOCK	Lot	STREET	USE	COND	O/V	OWNER_NAME	OWNER_CITY
862	2	981 NO 24TH ST	RES	GOOD	occ	CAMDEN REDEVELOPMENT AGENCY	CAMDEN NJ
862	2	979 NO 24TH ST	RES	GOOD	occ	CAMDEN REDEVELOPMENT AGENCY	CAMDEN NJ
862	2	977 NO 24TH ST	RES	GOOD	occ	CAMDEN REDEVELOPMENT AGENCY	CAMDEN NJ
862	2	983 NO 24TH ST	RES	GOOD	occ	CRAMER HILL COMMUNITY DEVELOPMENT C	CAMDEN NJ
862	2	985 NO 24TH ST	RES	GOOD	occ	PLACENCIA JOSE	CAMDEN NJ
862	3	911 NO 24TH ST	VL	X	VL	ACOSTA ANDRES QUINONES	CAMDEN NJ
862	4	909 NO 24TH ST	RES	POOR	OCC	BEY CLAUDIUS ET UX	CAMDEN NJ
862	10	2308 RIVER AVE	RES	FAIR	OCC	COLON FRANK ET UX	CAMDEN N.J.
862	15	REAR 980-986 NO 23RD ST	VL	X	VL	MC KINNEY G ET UX	CINNAMINSON NJ
862	16	2300 RIVER AVE	RES	FAIR	occ	FERNANDEZ GENARO MARCELINO	CAMDEN NJ
862	17	2302 RIVER AVE	RES	FAIR	OCC	RODRIGUEZ JULIO	CAMDEN NJ
862	18	2304 RIVER AVE	RES	FAIR	OCC	MARTINEZ SANTOS C & MORALES ALICIA	CAMDEN NJ
862	19	2306 RIVER AVE	RES	FAIR	occ	GONZALEZ ALBERTO	WOODLYNNE NJ
862	31	2310 RIVER AVE	RES	FAIR	OCC	ROLDAN ANGEL ET UX	CAMDEN NJ
862	32	980 NO 23RD ST	RES	POOR	OCC	FRAZIER DERRICK J	CAMDEN NJ
862	33	982 NO 23RD ST	RES	FAIR	OCC	NUNEZ LLC	CHERRY HILL NJ
862	34	984 NO 23RD ST	RES	POOR	VB	HANSEN, THEODORE E ET UX	CAMDEN, N J
862	35	986 NO 23RD ST	RES	GOOD	OCC	BERNARD PEDRO F	CAMDEN NJ
862	37	ES N 23RD 220 N HAYES AVE	SY	X	OCC	FRAZIER DERRICK J	CAMDEN NJ
862	47	976 NO 23RD ST	SY	X	occ	MENDEZ PEDRO A	CAMDEN NJ
862	49	974 NO 23RD ST	RES	FAIR	occ	MENDEZ PEDRO A	CAMDEN NJ
862	50	914 NO 23RD ST	RES	FAIR	OCC	MCCABE THOMAS J	PENNSAUKEN NJ
862	64	968 NO 23RD ST	RES	GOOD	occ	FERNANDEZ JOSE C & MARIBEL	CAMDEN NJ
862	67	912 NO 23RD ST	RES	FAIR	OCC	BARRALES ALICIA	CAMDEN NJ
862	68	910 NO 23RD ST	RES	FAIR	OCC	ZAPPATA ELOY	CAMDEN NJ
862	69	908 NO 23RD ST	RES	FAIR	OCC	RAMIREZ JOHN J	MARLTON NJ
862	70	906 NO 23RD ST	RES	FAIR	OCC	BURGOS MARYNEZ	CAMDEN NJ

BLOCK	Lot	STREET	USE	COND	O/V	OWNER_NAME	OWNER_CITY
862	71	904 NO 23RD ST	RES	FAIR	occ	MORALES ANDRES ET UX	CAMDEN NJ
862	72	902 NO 23RD ST	RES	FAIR	occ	ALBARRACIN HUGO & CYNTHIA	CAMDEN NJ
862	73	900 NO 23RD ST	RES	FAIR	occ	ALBARRACIN HUGH & CYNTHIA	CAMDEN NJ
862	74	ES N 23RD 160 N HAYES AVE	VL	X	VL	MENDEZ PEDRO A	CAMDEN NJ
862	75	2318 RIVER AVE	R/C	FAIR	occ	RIVERA DANIEL	CHERRYHILL NJ
863	2	946 NO 24TH ST	R/C	FAIR	occ	RIVERA DANIEL	CHERRYHILL NJ
863	5	928 NO 24TH ST	RES	FAIR	OCC	ESTRELLA DANIEL & JOAQUINA	CAMDEN NJ
863	6	926 NO 24TH ST	RES	FAIR	OCC	ALEQUIN FRANCISCO ET AL	CAMDEN NJ
863	7	ES N 24TH 180 N HAYES AVE	SY	X	occ	CITY OF CAMDEN	CAMDEN NJ
863	8	918 NO 24TH ST	RES	FAIR	occ	MORENO IRIS M	CAMDEN NJ
863	11	910 NO 24TH ST	VL	X	VL	LINCOLN LATIANA	CAMDEN NJ
863	12	908 NO 24TH ST	RES	POOR	VB	BELLO JOSE M & LUCINA	CAMDEN NJ
863	13	ES N 24TH 60 N HAYES AVE	SY	X	occ	RODRIGUEZ FREDDY & MILAGROS	CAMDEN NJ
863	16	949 NO 25TH ST	R/C	FAIR	occ	JAPA MIOOSOTTY	CAMDEN NJ
863	17	947 NO 25TH ST	RES	FAIR	occ	VALE HECTOR ET UX	CAMDEN NJ
863	18	945 NO 25TH ST	RES	FAIR	occ	VALE HECTOR ET UX	CAMDEN NJ
863	19	943 NO 25TH ST	RES	FAIR	occ	KIM CHANTHA T	CAMDEN NJ
863	20	941 NO 25TH ST	RES	FAIR	OCC	CEDANO ZENOVIA A	CAMDEN NJ
863	21	939 NO 25TH ST	RES	GOOD	OCC	LOPEZ MARIA M, MARIA F, NEREIDA & A	CAMDEN NJ
863	22	937 NO 25TH ST	RES	GOOD	occ	HERNANDEZ JOSELYN	CAMDEN NJ
863	24	WS N 25TH 240 N HAYES AVE	VL	X	VL	ROBINSON JOHN	PENNSAUKEN NJ
863	25	929 NO 25TH ST	RES	POOR	VB	ROBINSON JOHN	WILLINGBORO NJ
863	26	WS N 25TH 200 N HAYES AVE	VL	X	VL	ROBINSON JOHN	PENNSAUKEN NJ
863	27	923 NO 25TH ST	RES	FAIR	occ	EDWARDS KEVIN	ERIAL NJ
863	29	917 NO 25TH ST	RES	FAIR	occ	LISBOA RAMON	MAGNOLIA NJ
863	30	913 NO 25TH ST	SY	X	occ	COLON ANGEL & LEBRON LISA	CAMDEN NJ
863	31	907 NO 25TH ST	RES	FAIR	OCC	NUNEZ ROMERY	CAMDEN NJ

BLOCK	Lot	STREET	USE	COND	O/V	OWNER_NAME	OWNER_CITY
863	63	921 NO 25TH ST	RES	FAIR	occ	MURPHY DANNY ET UX	CAMDEN NJ
863	64	WS N 25TH 140 N HAYES AVE	SY	X	occ	LISBOA RAMON	MAGNOLIA NJ
863	66	902 NO 24TH ST	RES	FAIR	occ	RODRIGUEZ FREDDY & MILAGROS	CAMDEN NJ
863	67	936 NO 24TH ST	RES	FAIR	occ	BUTHUSIEM THOMAS S ET UX	DELRAN NJ
863	68	930 NO 24TH ST	RES	FAIR	occ	PEREZ FRANCISCO JR	CAMDEN NJ
863	69	944 NO 24TH ST	RES	FAIR	occ	VELEZ ANGEL LUIS	CAMDEN NJ
863	70	ES N 24TH 320 N HAYES AVE	VL	X	VL	VELEZ ANGEL LUIS	CAMDEN NJ
863	71	ES N 24TH 80 S RIVER AVE	SY	X	OCC	BUTHUSIEM THOMAS S ET UX	DELRAN NJ
864	34	2508 RIVER AVE	СОМ	POOR	occ	LAM MUOI	CAMDEN NJ
864	37	ES N 25TH 280 N HAYES AVE	VL	X	VL	JAPA MIOOSOTTY	CAMDEN NJ
864	38	ES N 25TH 260 N HAYES AVE	VL	X	VL	JAPA MIOOSOTTY	CAMDEN NJ
864	39	930 NO 25TH ST	RES	POOR	VB	NATIONAL STATE BANK (THE)	PERTH AMBOY NJ
864	40	928 NO 25TH ST	RES	FAIR	occ	MARSHALL KATHERINE	CAMDEN NJ
864	41	920 NO 25TH ST	RES	GOOD	occ	RODRIQUEZ JOSE & DIAZ ENEIDA	CAMDEN NJ
864	42	918 NO 25TH ST	RES	GOOD	occ	LOPEZ NELSON	CAMDEN NJ
864	43	ES N 25TH 100 N HAYES AVE	SY	X	occ	LOPEZ NELSON ET UX	CAMDEN NJ
864	44	ES N 25TH 80 N HAYES AVE	SY	X	occ	CHRISTUS EVANGELICAL LUTHERAN CH	CAMDEN NJ
864	45	908 NO 25TH ST	RES	FAIR	occ	CHRISTUS EVANGELICAL LUTHERAN CH	CAMDEN NJ
864	46	NE 25TH & HAYES AVE	INST	GOOD	occ	CHRISTUS EVANGELICAL LUTHERAN CH	CAMDEN NJ
864	48	2512 RIVER AVE	СОМ	FAIR	occ	CUSUMANO ROSA & CRAM PROPERTIES INC	CINNAMINSON NJ
864	53	931 NO 26TH ST	RES	FAIR	occ	RAMOS NILDA M	CAMDEN NJ
864	54	WS N 26TH 220 N HAYES AVE	SY	X	occ	ROMAN FERNANDO	CAMDEN NJ
864	55	WS N 26TH 200 N HAYES AVE	SY	X	OCC	ROMAN FERNANDO	CAMDEN NJ
864	56	925 NO 26TH ST	R/C	FAIR	OCC	ROMAN FERNANDO	CAMDEN NJ
864	57	WS N 26TH 160 N HAYES AVE	SY	X	occ	ORDENANABENAVIDEZ IVANIA	CAMDEN NJ
864	58	WS N 26TH 140 N HAYES AVE	SY	X	occ	ORDENANABENAVIDEZ IVANIA	CAMDEN NJ
864	59	917 NO 26TH ST	RES	FAIR	occ	ORDENANABENAVIDEZ IVANIA	CAMDEN NJ

BLOCK	Lot	STREET	USE	COND	O/V	OWNER_NAME	OWNER_CITY
864	60	WS N 26TH 100 N HAYES AVE	SY	X	occ	ORDENANABENAVIDEZ IVANIA	CAMDEN NJ
864	61	NW 26TH & HAYES AVE	INST	GOOD	occ	CHRISTUS EVANGELICAL LUTHERAN CH	CAMDEN NJ
864	72	NS HAYES 80 E 25TH ST	INST	GOOD	occ	CHRISTUS EVANGELICAL LUTHERAN CH	CAMDEN NJ
865	1	948 NO 26TH ST	VL	X	VL	CITY OF CAMDEN	CAMDEN NJ
865	3	934 NO 26TH ST	VL	X	VL	CITY OF CAMDEN	CAMDEN NJ
865	4	932 NO 26TH ST	VL	X	VL	CITY OF CAMDEN	CAMDEN NJ
865	5	928 NO 26TH ST	RES	FAIR	OCC	JAPA LUIS	CAMDEN NJ
865	6	924 NO 26TH ST	VL	X	VL	JAPA LUIS	CAMDEN NJ
865	7	922 NO 26TH ST	VL	X	VL	BEATTY W E ET UX	CAMDEN NJ
865	8	918 NO 26TH ST	RES	FAIR	occ	VELEZ WILLIAM	CAMDEN NJ
865	10	910 NO 26TH ST	RES	FAIR	OCC	VELEZ WILLIAM	CAMDEN NJ
865	11	911 NO 27TH ST	RES	FAIR	OCC	TORRES ELVIN & OCASIO CEFERINO	CAMDEN NJ
865	12	906 NO 26TH ST	RES	POOR	occ	THACH SANG	CAMDEN NJ
865	13	904 NO 26TH ST	RES	POOR	OCC	KIM RINH & KIM CHANNA THI	CAMDEN NJ
865	14	NW 27TH & HAYES AVE	INST	GOOD	OCC	CITY OF CAMDEN	CAMDEN N.J.
865	17	939 CAMBRIDGE ST	R/C	POOR	VB	BAYLOR KEVIN L	CAMDEN NJ
865	18	931 CAMBRIDGE ST	R/C	POOR	VB	STOVE HELEN	CAMDEN NJ
865	19	925 NO 27TH ST	R/C	POOR	VB	MARTINEZ LUIS A	CAMDEN NJ
865	20	923 NO 27TH ST	R/C	POOR	VB	JIMMO JAMES R	CAMDEN NJ
865	21	919 NO 27TH ST	RES	FAIR	occ	RAMIREZ ALONSO C & GUILLEN PETRONA	CAMDEN NJ
865	22	917 NO 27TH ST	RES	FAIR	occ	RODRIGUEZ JAZMIN & RODRIGUEZ DAVID	PINE HILL NJ
865	23	915 NO 27TH ST	SY	X	OCC	RODRIGUEZ JAZMIN & RODRIGUEZ DAVID	PINE HILL NJ
865	24	913 NO 27TH ST	SY	X	occ	VELEZ WILLIAM	CAMDEN NJ
865	26	909 NO 27TH ST	VL	Χ	VL	CITY OF CAMDEN	CAMDEN NJ
865	29	2610 RIVER AVE	RES	FAIR	OCC	JACOBO BLANCA & LUIS	CAMDEN NJ
865	30	2612 RIVER AVE	RES	FAIR	OCC	JACOBO BLANCA & LUIS	PENNSAUKEN NJ
865	31	2614 RIVER AVE	СОМ	GOOD	OCC	JAPA LUIS	CAMDEN NJ

BLOCK	Lot	STREET	USE	COND	O/V	OWNER_NAME	OWNER_CITY
865	32	2616-2618 RIVER AVE	COM	GOOD	occ	JAPA LUIS R	CAMDEN NJ
865	34	927 CAMBRIDGE ST	R/C	POOR	VB	COOPER GEORGE PETER	BRISTOL PA
865	35	933 CAMBRIDGE ST	R/C	POOR	VB	WILLIAMS ERIC & BRIAN	PALMYRA NJ
865	37	WS CAMBRIDGE 134 S RIVER	VL	X	VL	STOVE HELEN M	CAMDEN NJ
865	40	REAR 933 CAMBRIDGE ST	VL	X	VL	WILLIAMS ERIC & BRIAN	CAMDEN NJ
865	41	935 CAMBRIDGE ST	VL	X	VL	CITY OF CAMDEN	CAMDEN NJ
865	42	ES NO 26TH 151 S OF RIVER	VL	X	VL	CITY OF CAMDEN	CAMDEN NJ
867	1	2100 HAYES AVE	ROW	X	OCC	NJ TRANSIT CORP	NEWARK NJ
867	1.01	395 REAR HAYES/19TH & 20T	ROW	X	occ	NJ TRANSIT CORP	NEWARK NJ
867	10	1900 HAYES AVE	IND	POOR	occ	MAGNETIC METALS CORP	CAMDEN NJ
867	15	2010 HAYES AVE	IND	POOR	occ	MAGNETIC METALS INC	CAMDEN NJ
868	12	2200 HAYES AVE	IND	FAIR	occ	MAGNETIC METALS CO	CAMDEN NJ
868	14	2310 HAYES AVE	IND	FAIR	occ	MAGNETIC METALS CO	CAMDEN NJ
869	1	WS N 25TH ARTHUR TO HAYES	INST	FAIR	occ	CAMDEN BOARD OF EDUCATION	CAMDEN N.J.
870	2	ES N 25TH ARTHUR TO HAYES	PARK	X	occ	CITY OF CAMDEN	CAMDEN N.J.
871	15	859 NO 27TH ST	IND	FAIR	occ	FIGUEROA REYES & BLANCA I	CAMDEN NJ
871	36	891 NO 27TH ST	MUL	FAIR	occ	REA JAMES	CAMDEN NJ
871	39	889 NO 27TH ST	MUL	FAIR	occ	REA JAMES	CAMDEN NJ
871	42	WS 27TH 43 S HAYES AVE	IND	FAIR	occ	REA JAMES	CAMDEN NJ
872	1	SW 24TH & ARTHUR AVE	IND	FAIR	occ	NJ TRANSIT CORP	NEWARK, NJ
873	2	744-766 NO 24TH ST	VL	X	VL	ABED ABDULLAH	BORDENTOWN NJ
873	4	740 NO 24TH ST	SY	X	occ	PEREZ EDWIN & LUZ	CAMDEN NJ
873	5	736 NO 24TH ST	RES	FAIR	OCC	DIAZ CARMEN	CAMDEN NJ
873	6	ES N 24TH 240 N SHERMAN	VL	X	VL	SUAREZ ORLANDO	CAMDEN NJ
873	7	728 NO 24TH ST	RES	FAIR	occ	DIAZ JUAN	PENNSAUKEN NJ
873	8	726 NO 24TH ST	RES	FAIR		DIAZ JUAN	PENNSAUKEN NJ
873	9	ES N 24TH 160 N SHERMAN	SY	X	occ	DIAZ JUAN	PENNSAUKEN NJ

BLOCK	Lot	STREET	USE	COND	O/V	OWNER_NAME	OWNER_CITY
873	10	ES N 24TH 120 N SHERMAN	VL	Χ	VL	DIAZ JUAN	PENNSAUKEN NJ
873	11	ES N 24TH 80 N SHERMAN	VL	X	VL	DIAZ JUAN	PENNSAUKEN NJ
873	12	NE 24TH & SHERMAN AVE	VL	X	VL	BROOKS RONALD & CARTER BARBARA	PHILADELPHIA PA
873	13	741 NO 25TH ST	RES	FAIR	occ	CURTIS ANDRE L	MERCHANTVILLE NJ
873	14	737 NO 25TH ST	RES	FAIR	occ	PEREZ EDWIN & LUZ	CAMDEN NJ
873	15	WS N 25TH 300 N SHERMAN	SY	X	occ	PEREZ EDWIN & LUZ C	CAMDEN NJ
873	16	733 NO 25TH ST	COM	FAIR	OCC	SUAREZ ORLANDO	CAMDEN NJ
873	17	WS N 25TH 220 N SHERMAN	SY	X	occ	SUAREZ ORLANDO	CAMDEN NJ
873	18	WS N 25TH 200 N SHERMAN	SY	X	occ	VELARDE PABLO B	CAMDEN NJ
873	19	721 NO 25TH ST	RES	FAIR	occ	VELARDE PABLO B	CAMDEN NJ
873	20	713 NO 25TH ST	RES	FAIR	occ	CURTIS ANDRE L	MERCHANTVILLE NJ
873	21	711 NO 25TH ST	VL	X	VL	CITY OF CAMDEN	CAMDEN N.J.
873	22	709 NO 25TH ST	VL	X	VL	JIMENEZ ROBERTO	CAMDEN NJ
873	23	2413 SHERMAN AVE	RES	POOR	VB	MORALES ANNA	ORLANDO FL
873	24	2415 SHERMAN AVE	RES	POOR	VB	J K ASSOCIATES	CAMDEN NJ
873	25	2417 SHERMAN AVE	RES	POOR	VB	RODRIGUEZ RAMONA M MENDOZA	ORANGE NJ
873	26	2419 SHERMAN AVE	VL	X	VL	HENRY EDWARD	CAMDEN NJ
873	27	2421 SHERMAN AVE	VL	X	VL	BENITEZ LUCY	CAMDEN NJ
873	28	2423 SHERMAN AVE	RES	POOR	VB	ALI KAREEM SR	CAMDEN NJ
873	54	ES N 24TH 60 N SHERMAN	VL	X	VL	DIAZ JUAN	PENNSAUKEN NJ
873	55	ES N 24TH 100 N SHERMAN	VL	X	VL	DIAZ JUAN	PENNSAUKEN NJ
873	56	2412 ARTHUR AVE	RES	FAIR	occ	ABED ABED SUDKY	CAMDEN NJ
874	29	SW 27TH & ARTHUR AVE	INST	FAIR	OCC	NJ CONFERENCE OF SEVENTH DAY ADVENT	TRENTON NJ
874	30	733 NO 27TH ST	INST	FAIR	occ	NJ CONFERENCE OF SEVENTH DAY ADVENT	TRENTON NJ
874	31	727 NO 27TH ST	RES	FAIR	OCC	RODRIGUEZ WILLIAM	PENNSAUKEN NJ
874	32	725 NO 27TH ST	RES	FAIR	OCC	RIVERA VIRGINIA	CAMDEN NJ
874	33	723 NO 27TH ST	RES	FAIR	occ	JENKINS LONELL & BOSTICK-JENKINS TA	HILLSBOROUGH NJ

BLOCK	Lot	STREET	USE	COND	O/V	OWNER_NAME	OWNER_CITY
874	34	721 NO 27TH ST	RES	FAIR	occ	PRITCHETT DORIS	CAMDEN NJ
874	35	719 NO 27TH ST	VL	X	VL	MENDEZ RONDA K & DAVID JR	CAMDEN NJ
874	36	715 NO 27TH ST	RES	FAIR	occ	MENDEZ RONDA K & DAVID JR	CAMDEN NJ
874	38	711 NO 27TH ST	СОМ	FAIR	occ	VOGT ALBERT P	CAMDEN NJ
875	39	SE 24TH & SHERMAN AVE	VL	X	VL	RIVERA DOMINGO M	CAMDEN NJ
875	40	632 NO 24TH ST	RES	POOR	VB	PANNELL, BERKLEY D	CAMDEN NJ
875	41	630 NO 24TH ST	RES	POOR	VB	GARNER MARGARET & MARY	CAMDEN NJ
875	42	628 NO 24TH ST	RES	FAIR	occ	LUCIANO BELINDA M & ELBA I	CAMDEN NJ
875	43	626 NO 24TH ST	RES	FAIR	occ	BOARDLEY BETTY	CAMDEN NJ
875	47	SW 25TH & SHERMAN AVE	VL	X	VL	RIVERA ANIVAL	CAMDEN NJ
875	48	641 NO 25TH ST	COM	FAIR	occ	RIVERA ANIVAL	CAMDEN NJ
875	49	639 NO 25TH ST	RES	FAIR	occ	LOPEZ ALEXSANDRO	CAMDEN NJ
875	53	638 NO 24TH ST	RES	POOR	VB	RIVERA DOMINGO M	CAMDEN NJ
878	44	633 NO 25TH ST	COM	FAIR	occ	REAL ESTATE ENTERPRISES UNLIMITED I	PHILADELPHIA PA
878	45	ES N 24TH 160 S SHERMAN	VL	X	VL	REAL ESTATE ENTERPRISES UNLIMITED I	PHILADELPHIA PA
878	46	WS 27TH 1070 N HOWELL ST	ROW	X	occ	NJ TRANSIT CORP	NEWARK NJ
879	36	SE 27TH & HARRISON AVE	SY	X	occ	ZIZAK JOHN B	OAKLYN NJ
879	37	1296 NO 27TH ST	RES	FAIR	OCC	ZIZAK JOHN B	OAKLYN NJ
879	38	1292 NO 27TH ST	RES	POOR	occ	ROBLES LESLIE J	CAMDEN NJ
879	40	ES NO 27TH 40 NO POLK AVE	VL	X	VL	ARROLIGA RUBEN	CAMDEN NJ
879	41	1270 NO 27TH ST	VL	X	VL	HARRIS GLORIA M	CAMDEN NJ
879	42	2710 HARRISON AVE	RES	FAIR	OCC	MORALES NELSON	CAMDEN NJ
879	43	2712 HARRISON AVE	RES	GOOD	OCC	AFANADOR SAMUEL & ELIZABETH	CAMDEN NJ
879	44	2714 HARRISON AVE	RES	FAIR	OCC	AFANADOR ELIZABETH	CAMDEN NJ
879	46	2716 HARRISON AVE	RES	FAIR	OCC	ALEXANDER MARY ANN	BEAR DE
879	47	SS HARRISON 200 E 27TH ST	SY	X	OCC	ALEXANDER MARY ANN	CAMDEN NJ
879	48	SS HARRISON 220 E 27TH ST	SY	X	OCC	ALEXANDER MARY ANN	CAMDEN NJ

BLOCK	Lot	STREET	USE	COND	O/V	OWNER_NAME	OWNER_CITY
879	49	SS HARRISON 240 E 27TH ST	SY	X	occ	ALEXANDER MARY ANN	CAMDEN NJ
879	50	2728 HARRISON AVE	RES	FAIR	occ	OTT HARRY E	CAMDEN NJ
879	54	2736 HARRISON AVE	RES	FAIR	occ	REIGHN, AMOS & DOROTHY MAE	CAMDEN NJ
879	55	2738 HARRISON AVE	RES	GOOD	occ	DAVILA GEOVANNY	CAMDEN NJ
879	56	SS HARRISON 40 W 28TH ST	SY	X	occ	FIGUEROA VICTOR & ELIZABETH	CAMDEN NJ
879	57	2746 HARRISON AVE	RES	FAIR	occ	FIGUEROA VICTOR & ELIZABETH	CAMDEN NJ
879	58	2709 POLK AVE	RES	POOR	VB	MILLS, L	CAMDEN, N J
879	60	NS POLK 140 E OF 27TH	VL	X	VL	MILLS LLOYD	CAMDEN NJ
879	61	NS POLK 160 E OF 27TH	VL	X	VL	MILLS LLOYD	CAMDEN NJ
879	62	NS POLK 180 E OF 27TH	VL	X	VL	CITY OF CAMDEN	CAMDEN N.J.
879	63	NS POLK 200 E 27TH ST	VL	X	VL	CITY OF CAMDEN	CAMDEN N.J.
879	64	NS POLK 220 E OF 27TH	VL	X	VL	REYES EFRAIN JR & MELISSA	CAMDEN NJ
879	65	2727 POLK AVE	RES	FAIR	occ	REYES EFRAIN JR & MELISSA	CAMDEN NJ
879	66	2729 POLK AVE	RES	FAIR	OCC	REYES EFRAIM JR & MELISSA	CAMDEN NJ
879	67	NS POLK 300 E OF 27TH	VL	X	VL	MARTINEZ HIPOLITO ET UX	CAMDEN NJ
879	68	NS POLK 320 E OF 27TH	VL	X	VL	REIGHN DOROTHY M	CAMDEN NJ
879	69	NS POLK 340 E OF 27TH	VL	X	VL	REIGHN DOROTHY M	CAMDEN NJ
879	70	1255 NO 28TH ST	VL	X	VL	PERRIGEN CRYSTAL	CAMDEN NJ
879	71	1251 NO 28TH ST	RES	GOOD	OCC	KENNEDY LYNN	CAMDEN NJ
879	73	1251 NO 28TH ST	RES	GOOD	occ	CCCOEO INC	CAMDEN NJ
879	79	ES N 27TH 140 N OF POLK	SY	X	occ	ZIZAK JOHN B	OAKLYN NJ
879	80	1288 NO 27TH ST	VL	X	VL	VEGA MARIA	CAMDEN NJ
879	81	1286 NO 27TH ST	VL		VL	ARROLIGA RUBEN	CAMDEN NJ
879	86	1263 NO 28TH ST	RES	FAIR	occ	SANCHEZ ROMUALDO & HELEN MARIE	CAMDEN NJ
879	90	1290 NO 27TH ST	RES	FAIR	OCC	HOLMES BERNICE	CAMDEN NJ
880	1	1318 NO 27TH ST	VL	X	VL	ESTRAMERA SALLY	CAMDEN NJ
880	2	1316 NO 27TH ST	VL	X	VL	CITY OF CAMDEN	CAMDEN NJ

BLOCK	Lot	STREET	USE	COND	O/V	OWNER_NAME	OWNER_CITY
880	3	1314 NO 27TH ST	VL	X	VL	LENKOWSKI WALTER F	CAMDEN NJ
880	4	1312 NO 27TH ST	VL	X	VL	SECY OF HUD	CAMDEN NJ
880	5	1306 NO 27TH ST	RES	FAIR	occ	SANTANA MARTA	CAMDEN NJ
880	7	2712 BUREN AVE	SY	X	occ	GARCIA MARCOS	CAMDEN NJ
880	8	2714 BUREN AVE	RES	FAIR	occ	GARCIA MARCOS	CAMDEN NJ
880	9	2716 BUREN AVE	RES	FAIR	occ	RAMOS JOSE	CAMDEN NJ
880	10	2718 BUREN AVE	RES	FAIR	OCC	BALDWIN ROLAND C ET UX	CAMDEN NJ
880	11	2720 BUREN AVE	RES	FAIR	occ	MAYOLY ELIZABETH GARCIA	CAMDEN NJ
880	13	2724 BUREN AVE	RES	POOR	occ	COLON FRANCISCO JR & PEREZ CONSUELO	CAMDEN NJ
880	14	2726 BUREN AVE	RES	FAIR	occ	SANABRIA YAJAYRA	CAMDEN NJ
880	21	2711 HARRISON AVE	RES	FAIR	OCC	RABER ZALMAN	LAKEWOOD NJ
880	22	2713 HARRISON AVE	RES	FAIR	OCC	ZAYAS RICARDO	CAMDEN NJ
880	23	2715 HARRISON AVE	RES	FAIR	occ	REYES EFRAIN JR & MELISSA	CAMDEN NJ
880	24	2717 HARRISON AVE	RES	FAIR	OCC	SANCHEZ PEDRO	CAMDEN NJ
880	25	NS HARRISON 180 E 27TH ST	VL	X	VL	CHARNOCK T C	WEST COLLINGSWOOD N
880	26	2731 HARRISON AVE	RES	GOOD	OCC	WHITE SADEARA	CAMDEN NJ
880	27	NS HARRISON 220 E 27TH ST	VL	X	VL	CCCOEO INC	CAMDEN NJ
880	28	NS HARRISON 240 E 27TH	VL	X	VL	CCCOEO INC	CAMDEN NJ
880	29	NS HARRISON 260 E 27TH ST	VL	X	VL	RYDER RUSSELL	HAMMONTON NJ
880	30	NS HARRISON 280 E 27TH ST	VL	X	VL	CITY OF CAMDEN	CAMDEN NJ
880	31	NS HARRISON 300 E 27TH ST	VL	X	VL	PENA VICTOR P	CAMDEN NJ
880	33	2743 HARRISON AVE	RES	GOOD	OCC	PENA VICTOR P	CAMDEN NJ
880	76	1322 NO 27TH ST	VL	X	VL	CITY OF CAMDEN	CAMDEN N.J.
880	77	1320 NO 27TH ST	VL	X	VL	CLARK KENNETH M	PHILADELPHIA PA
880	78	1310 NO 27TH ST	RES	FAIR	OCC	LOPEZ ELIGIA BERTHA ET ALS	CAMDEN NJ
880	82	1304 NO 27TH ST	RES	POOR	VB	HENRIQUEZ D ET UX	CAMDEN NJ
880	83	1307 NO 28TH ST	RES	POOR	VB	BANNON MARIE	CAMDEN NJ

BLOCK	Lot	STREET	USE	COND	O/V	OWNER_NAME	OWNER_CITY
880	84	1303 NO 28TH ST	RES	POOR	occ	SANCHEZ CARMEN	CAMDEN NJ
880	85	SW 28TH & BUREN AVE	VL	X	VL	EXPRESS MARINE INC	CAMDEN NJ
880	87	1315 NO 28TH ST	RES	FAIR	occ	PENA ANGEL M & VIRGINIA	CAMDEN NJ
880	88	1309 NO 28TH ST	RES	FAIR	occ	WHITAKER FLOYD A	CAMDEN NJ
880	89	SS BUREN 80 E 27TH ST	GAR	FAIR	occ	GARCIA MARCOS	CAMDEN NJ
881	1	2701 BUREN AVE	VL	X	VL	NEFF MACHINE CO	CAMDEN NJ
881	2	2735 BUREN AVE	VL	X	VL	UNDERWATER TECHNICS INC	CAMDEN NJ
882	18	SS ADAMS 40 E 28TH ST	VL	X	VL	TUCKER TOWING CO	CAMDEN NJ
882	19	2812 ADAMS AVE	VL	X	VL	EXPRESS MARINE INC	PENNSAUKEN NJ
882	20	2822 ADAMS AVE	IND	FAIR	VB	EXPRESS MARINE INC	CAMDEN NJ
882	21	2834 ADAMS AVE	VL	X	VL	EXPRESS MARINE INC	CAMDEN NJ
882	23	2827 BUREN AVE	IND	FAIR	VB	EXPRESS MARINE INC	CAMDEN NJ
882	24	2871 BUREN AVE	RES	FAIR	occ	GOMEZ FRANCISCO & ENGRACIA	CAMDEN NJ
882	25	2873 BUREN AVE	RES	FAIR	occ	REYES AGUSTIN	CAMDEN NJ
882	26	NE BUREN & 28TH ST	VL	X	VL	EXPRESS MARINE INC	CAMDEN NJ
882	27	SE ADAMS & 28TH ST	VL	X	VL	TUCKER TOWING CO	CAMDEN NJ
882	28	2810 ADAMS AVE	VL	X	VL	EXPRESS MARINE INC	CAMDEN NJ
882	29	SS ADAMS 80 W 29TH ST	VL	X	VL	EXPRESS MARINE INC	CAMDEN NJ
882	30	SS ADAMS 180 E 28TH ST	VL	X	VL	EXPRESS MARINE INC	PENNSAUKEN NJ
882	32	2808 ADAMS AVE	VL	X	VL	EXPRESS MARINE INC	CAMDEN NJ
882	34	2840 ADAMS AVE	VL	X	VL	EXPRESS MARINE INC	CAMDEN NJ
882	35	2842 ADAMS AVE	VL	X	VL	TUCKER TOWING CO	CAMDEN NJ
882	36	2859 BUREN AVE	RES	GOOD	occ	RIVERA JUAN ET-UX	CAMDEN NJ
882	37	2865 BUREN AVE	RES	GOOD	occ	QUINTANA JUAN & SARA M	CAMDEN NJ
882	39	SS ADAMS 160 E 28TH ST	VL	X	VL	EXPRESS MARINE INC	PENNSAUKEN NJ
882	40	SW ADAMS & 29TH ST	VL	X	VL	TUCKER TOWING CO	CAMDEN NJ
882	44	2830 ADAMS AVE	VL	X	VL	EXPRESS MARINE INC	CAMDEN NJ

BLOCK	Lot	STREET	USE	COND	O/V	OWNER_NAME	OWNER_CITY
882	46	NS BUREN 400 E 28TH ST	SY	X	occ	GOMEZ FRANCISCO & ENGRACIA	CAMDEN NJ
882	49	NS BUREN 20 E 28TH ST	VL	X	VL	EXPRESS MARINE INC	CAMDEN NJ
883	1	SE FARRAGUT & 28TH ST	VL	X	VL	EXPRESS MARINE INC	CAMDEN N.J.
883	2	RR SS FARRAGUT 180 E 28TH	VL	X	VL	EXPRESS MARINE INC	CAMDEN NJ
883	3	RR SS FARRAGUT 220 E 28TH	VL	X	VL	EXPRESS MARINE INC	CAMDEN NJ
883	4	RR SS FARRAGUT 260 E 28TH	VL	X	VL	EXPRESS MARINE INC	CAMDEN NJ
883	5	SW FARRAGUT AVE & 29TH ST	IND	FAIR	OCC	EXPRESS MARINE INC	BRIGANTINE NJ
883	11	NE ADAMS & 28TH ST	VL	X	VL	EXPRESS MARINE INC	CAMDEN NJ
883	12	NS ADAMS 220 E 28TH ST	VL	X	VL	EXPRESS MARINE INC	BRIGANTINE NJ
883	13	NS ADAMS 260 E 28TH ST	VL	X	VL	EXPRESS MARINE INC	CAMDEN NJ
883	31	NS ADAMS 180 E 28TH ST	VL	X	VL	EXPRESS MARINE INC	CAMDEN NJ
884	1	NE FARRAGUT & 28TH ST	VL	X	VL	EXPRESS MARINE INC	CAMDEN NJ
884	2	NS FARRAGUT 220 E 28TH ST	VL	X	VL	EXPRESS MARINE INC	CAMDEN NJ
884	3	NW FARRAGUT & 29TH ST	IND	GOOD	occ	EXPRESS MARINE INC	CAMDEN NJ
885	4	NE FARRAGUT & 29TH ST	IND	FAIR	occ	EXPRESS MARINE INC	CAMDEN NJ
885	5	NW FARRAGUT & 30TH ST	IND	FAIR	occ	TUCKER TOWING COMPANY	CAMDEN NJ
885	11	NS FARRAGUT 160 E 29TH ST	IND	FAIR	occ	EXPRESS MARINE INC	CAMDEN NJ
885	21	NS FARRAGUT 200 E 29TH ST	IND	FAIR	occ	EXPRESS MARINE INC	CAMDEN NJ
886	6	NS FARRAGUT 30TH TO 32ND	VL	X	VL	CITY OF CAMDEN	CAMDEN N.J.
887	7	NS FARRAGUT 32ND/HARRISON	VL	X	VL	CAMDEN COUNTY MUA	CAMDEN NJ
887	14		VL	X	VL	Camden County MUA	
888	10	NW FARRAGUT & 36TH ST	VL	X	VL	CAMDEN COUNTY MUA	CAMDEN NJ
888	15	WEST HALF 36TH ST	VL	X	VL	CITY OF CAMDEN	CAMDEN N.J.
889	1	2900 FARRAGUT AVE	СОМ	FAIR	occ	EXPRESS MARINE INC	CAMDEN NJ
889	3	SS FARRAGUT 100 E 29TH ST	COM	FAIR	OCC	EXPRESS MARINE INC	CAMDEN NJ
889	4	SS FARRAGUT 120 E 29TH ST	СОМ	FAIR	OCC	EXPRESS MARINE INC	CAMDEN NJ
889	5	SS FARRAGUT 140 E 29TH ST	СОМ	FAIR	OCC	EXPRESS MARINE INC	CAMDEN NJ

BLOCK	Lot	STREET	USE	COND	O/V	OWNER_NAME	OWNER_CITY
889	27	SS FARRAGUT 160 E 29TH ST	COM	FAIR	occ	EXPRESS MARINE INC	CAMDEN NJ
889	28	SS FARRAGUT 200 E 29TH ST	СОМ	FAIR	occ	EXPRESS MARINE INC	CAMDEN NJ
889	29	2904 FARRAGUT AVE	СОМ	FAIR	occ	EXPRESS MARINE INC	CAMDEN NJ
889	30	SS FARRAGUT 60 E 29TH ST	СОМ	FAIR	occ	EXPRESS MARINE INC	CAMDEN NJ
889	31	2901-2903 ADAMS AVE	СОМ	FAIR	occ	EXPRESS MARINE INC	CAMDEN NJ
889	34	NS ADAMS 40 E 29TH ST	COM	FAIR	occ	EXPRESS MARINE INC	CAMDEN NJ
889	47	NS ADAMS 20 E 29TH ST	COM	FAIR	OCC	EXPRESS MARINE INC	CAMDEN NJ
889	48	NS ADAMS 80 E 29TH ST	COM	FAIR	OCC	TUCKER TOWING COMPANY	CAMDEN NJ
889	78	2949 ADAMS AVE	COM	FAIR	occ	BOCKHORN HAROLD	CAMDEN NJ
890	11	WS 30TH BUREN TO ADAMS	VL	X	VL	CITY OF CAMDEN	CAMDEN N.J.
890	24	2901 BUREN AVE	RES	FAIR	occ	VAZQUEZ MARIA J	CAMDEN NJ
890	35	2922 ADAMS AVE	VL	X	VL	CARROLL DANIEL	CAMDEN NJ
890	36	2914 ADAMS AVE	VL	X	VL	ABEL JAAK	CAMDEN NJ
890	37	NS BUREN 180 E 29TH ST	VL	X	VL	CARROL DANIEL	CAMDEN NJ
890	38	1346 NO 29TH ST	RES	POOR	VB	CHAMBERS W T ET UX	CAMDEN NJ
890	39	1356 NO 29TH ST	RES	GOOD	occ	CAPNER MARY & LEACH MARY R	CAMDEN NJ
890	40	1354 NO 29TH ST	RES	GOOD	occ	TROCHE JOSE S SR	CAMDEN NJ
890	41	NS BUREN 120 E 29TH ST	VL	X	VL	CARROL DANIEL	CAMDEN NJ
890	42	2918 ADAMS AVE	VL	X	VL	CARROLL DANIEL	CAMDEN NJ
890	43	2931 BUREN AVE	VL	X	VL	CARROL DANIEL	CAMDEN NJ
890	44	2909 BUREN AVE	RES	FAIR	occ	ANASTASIADES GEORGE	CAMDEN NJ
890	45	2910 ADAMS AVE	RES	FAIR	OCC	FOLEY JOE H	CAMDEN NJ
891	12	2904 BUREN AVE	RES	FAIR	OCC	WALTERS ROBERT	CAMDEN NJ
891	13	2906 BUREN AVE	RES	FAIR	occ	LARGE MAUREEN	CAMDEN NJ
891	14	2912 BUREN AVE	RES	FAIR	OCC	MAHER MIRANDA LARK	CAMDEN NJ
891	15	2914 BUREN AVE	VL	X	VL	CAMPBELL JOSEPH B & GERALDINE M	CAMDEN NJ
891	16	2920 BUREN AVE	VL	X	VL	ROSSER ANTHONY	BROOKLYN NY

BLOCK	Lot	STREET	USE	COND	O/V	OWNER_NAME	OWNER_CITY
891	17	2922 BUREN AVE	VL	X	VL	CITY OF CAMDEN	CAMDEN N.J.
891	18	WS 30TH HARRISON TO BUREN	VL	X	VL	CITY OF CAMDEN	CAMDEN N.J.
891	21	NS HARRISON 140 E 29TH ST	VL	X	VL	GONDOLF H E ET UX	GLOUCESTER NJ
891	22	NS HARRISON 180 E 29TH ST	VL	X	VL	CITY OF CAMDEN	CAMDEN N.J.
891	23	NS HARRISON 210 E 29TH ST	VL	X	VL	CITY OF CAMDEN	CAMDEN NJ
891	25	NE HARRISON & 29TH ST	VL	X	VL	CITY OF CAMDEN	CAMDEN N.J.
892	10	WS BEIDEMAN 140 N HARRISN	VL	X	VL	CITY OF CAMDEN	CAMDEN N.J.
892	11	NW BEIDEMAN & HARRISON	VL	X	VL	CITY OF CAMDEN	CAMDEN N.J.
892	12	SS FARRAGUT 30TH/BEIDEMAN	VL	X	VL	CITY OF CAMDEN	CAMDEN N.J.
892	15	WS BEIDEMAN 320 N HARRISN	VL	X	VL	CITY OF CAMDEN	CAMDEN N.J.
892	16	WS BEIDEMAN 220 N HARRISN	VL	X	VL	CITY OF CAMDEN	CAMDEN N.J.
892	30	WS BEIDEMAN 180 N HARRISN	VL	X	VL	CITY OF CAMDEN	CAMDEN N.J.
893	3	SW FARRAGUT & 32ND ST	VL	X	VL	CITY OF CAMDEN	CAMDEN N.J.
893	5	WS N 32ND 400 N HARRISON	VL	X	VL	CITY OF CAMDEN	CAMDEN N.J.
893	6	WS N 32ND 340 N HARRISON	SY	X	occ	NICHOLSON CAWONNSDE & SUSAN	CAMDEN NJ
893	7	WS N 32ND 140 N HARRISON	SY	X	occ	BRICKHOUSE MARIBEL F & NIMROD II	CAMDEN NJ
893	8	1238 BEIDEMAN AVE	VL	X	VL	CITY OF CAMDEN	CAMDEN N.J.
893	9	ES BEIDEMAN 200 N HARRISN	VL	X	VL	CITY OF CAMDEN	CAMDEN N.J.
893	12	ES BEIDEMAN 160 N HARRISN	VL	X	VL	CITY OF CAMDEN	CAMDEN N.J.
893	13	1214 BEIDEMAN AVE	RES	FAIR	occ	GROFF RC ET UX	BELLMAWR NJ
893	14	NE BEIDEMAN & HARRISON AV	VL	X	VL	CITY OF CAMDEN	CAMDEN N.J.
893	17	1231 NO 32ND ST	RES	FAIR	occ	NICHOLSON CAWONNSDE & SUSAN	CAMDEN NJ
893	18	1221 NO 32ND ST	RES	GOOD	OCC	GALVAN DULCE	CAMDEN NJ
893	19	1234 BEIDEMAN AVE	RES	GOOD	occ	CITY OF CAMDEN	CAMDEN N.J.
893	20	1232 BEIDEMAN AVE	VL	X	VL	CITY OF CAMDEN	CAMDEN N.J.
893	21	ES BEIDEMAN 420 N HARRISN	VL	X	VL	CITY OF CAMDEN	CAMDEN N.J.
893	22	ES BEIDEMAN 400 N HARRISN	VL	X	VL	CITY OF CAMDEN	CAMDEN N.J.

BLOCK	Lot	STREET	USE	COND	O/V	OWNER_NAME	OWNER_CITY
893	23	WS N 32ND 20 N HARRISON	VL	X	VL	CITY OF CAMDEN	CAMDEN N.J.
893	24	WS N 32ND 240 N HARRISON	SY	X	occ	NICHOLSON CAWONNSDE & SUSAN	CAMDEN NJ
893	25	NW 32ND & HARRISON AVE	VL	X	VL	CITY OF CAMDEN	CAMDEN N.J.
893	26	ES BEIDEMAN 180 NO HARRIS	VL	X	VL	CITY OF CAMDEN	CAMDEN N.J.
893	27	WS NO 32ND 180 N HARRISON	SY	X	occ	GALVAN DULCE	CAMDEN NJ
893	28	WS NO 32ND 220 N HARRISON	SY	X	occ	GALVAN DULCE	CAMDEN NJ
893	29	1209 NO 32ND ST	RES	FAIR	OCC	SOSA JOSE & HERMILA	CAMDEN NJ
893	31	ES BEIDEMAN 20 N HARRISON	SY	X	occ	GROFF RAYMOND A	BELLMAWR NJ
893	32	1213 NO 32ND ST	RES	GOOD	occ	BRICKHOUSE MARIBEL	CAMDEN NJ
893	33	1211 NO 32ND ST	RES	GOOD	occ	CLAY HELEN G	CAMDEN NJ
893	34	ES BEIDEMAN 120 N HARRISN	SY	X	occ	GROFF RC ET UX	CAMDEN NJ
893	35	1208 BEIDEMAN AVE	RES	GOOD	occ	GROFF RAYMOND A	BELLMAWR NJ
894	1	SE FARRAGUT & 32ND ST	SY	X	occ	CITY OF CAMDEN	CAMDEN N.J.
894	2	3220 FARRAGUT AVE	SY	X	occ	CITY OF CAMDEN	CAMDEN N.J.
894	3	3226 FARRAGUT AVE	RES	POOR	occ	CHARNOCK T C	WEST COLLINGSWOOD N
894	4	3230 FARRAGUT AVE	GAR	FAIR	occ	FRITSCHIE MARGARET	CAMDEN NJ
894	6	1250 NO 32ND ST	RES	POOR	occ	HAGAN MICHAEL W	CAMDEN NJ
894	7	1236 NO 32ND ST	RES	FAIR	occ	RODRIGUEZ FRANCISCO & DEJESUS JOARI	CAMDEN NJ
894	8	1234 NO 32ND ST	RES	POOR	occ	CARABALLO EDWIN	PENNSAUKEN NJ
894	9	1228 NO 32ND ST	RES	FAIR	occ	VILLEGAS BRAULIO	CHERRYHILL NJ
894	10	1226 NO 32ND ST	RES	FAIR	occ	LOEFFLER, JULIA S	CAMDEN, N J
894	11	1222 NO 32ND ST	RES	POOR	VB	VENTURA DE JESUS DELLONE BUENA	NEW YORK NY
894	12	1212 NO 32ND ST	RES	GOOD	occ	DEJESUS ELIZABETH	CAMDEN NJ
894	13	1210 NO 32ND ST	SY	X	OCC	CITY OF CAMDEN	CAMDEN NJ
894	14	1204 NO 32ND ST	RES	POOR	OCC	RIVERA SANTOS L	JERSEY CITY NJ
894	15	1202 NO 32ND ST	RES	FAIR	OCC	RIVERA SANTOS	JERSEY CITY NJ
894	16	1243 BERGEN AVE	RES	FAIR	OCC	NEGRON RAFAEL	PENNSAUKEN NJ

BLOCK	Lot	STREET	USE	COND	O/V	OWNER_NAME	OWNER_CITY
894	39	WS BERGEN 320 NO HARRISON	SY	X	occ	EDWIN CARABALLO	PENNSAUKEN NJ
894	40	WS BERGEN 280 N HARRISON	SY	X	occ	VILLEGAS BRAULIO	CHERRYHILL NJ
894	42	WS BERGEN 240 NO HARRISON	SY	X	occ	CAAMANO ANTHONY	CAMDEN NJ
894	43	1213 BERGEN AVE	RES	FAIR	occ	SCHUKAY O ET UX	CAMDEN NJ
894	45	1232 NO 32ND ST	RES	FAIR	occ	CHANCE CURTIS M	CHERRYHILL NJ
894	51	1249 BERGEN AVE	RES	FAIR	occ	NEGRON RAFAEL	PENNSAUKEN NJ
894	52	ES NO 32ND 160 N HARRISON	SY	X	OCC	SECY OF HUD	CAMDEN NJ
894	53	3224 FARRAGUT AVE	RES	POOR	OCC	SANCHEZ ANTONIA	CAMDEN NJ
894	56	1241 BERGEN AVE	RES	FAIR	occ	KELLY M J SR ET UX	CAMDEN NJ
894	61	1223 BERGEN AVE	RES	GOOD	occ	CAAMANO ANTHONY	CAMDEN NJ
894	62	WS BERGEN 160 NO HARRISON	SY	X	occ	CAAMANO ANTHONY	CAMDEN NJ
894	64	1245 BERGEN AVE	RES	POOR	occ	GALDI JOHN	CAMDEN NJ
894	67	WS BERGEN 40 NO HARRISON	SY	X	occ	GREEN THOMAS & ELAINE	CAMDEN NJ
894	70	NW BERGEN & HARRISON AVE	SY	X	occ	GREEN THOMAS & ELAINE	CAMDEN NJ
894	72	1215 BERGEN AVE	RES	FAIR	occ	DE NOTO THOMAS ET UX	CAMDEN NJ
894	73	1211 BERGEN AVE	RES	GOOD	occ	MIRANDA JOSE M	CAMDEN NJ
895	17	SE FARRAGUT & BERGEN AVE	VL	X	VL	CITY OF CAMDEN	CAMDEN N.J.
895	18	SS FARRAGUT 40 E BERGEN	VL	X	VL	CITY OF CAMDEN	CAMDEN N.J.
895	20	1244 BERGEN AVE	RES	FAIR	occ	BARFOOT FREDERICK J	CAMDEN NJ
895	21	1240 BERGEN AVE	RES	FAIR	occ	SANTIAGO VINCENT	CAMDEN NJ
895	22	ES BERGEN 380 N HARRISON	SY	X	occ	SANTIAGO VINCENT	CAMDEN NJ
895	23	1224 BERGEN AVE	VL	X	VL	CAMDEN REDEVELOPMENT AGENCY	CAMDEN NJ
895	24	1226 BERGEN AVE	SY	X	OCC	CAMDEN REDEVELOPMENT AGENCY	CAMDEN NJ
895	25	1228 BERGEN AVE	RES	GOOD	occ	MENDOZA RAQUEL	CAMDEN NJ
895	26	ES BERGEN 260 NO HARRISON	VL	X	VL	MENDOZA RAQUEL	CAMDEN NJ
895	27	ES BERGEN 220 N HARRISON	VL	X	VL	CITY OF CAMDEN	CAMDEN N.J.
895	28	1218 BERGEN AVE	RES	GOOD	OCC	CITY OF CAMDEN	CAMDEN N.J.

BLOCK	Lot	STREET	USE	COND	O/V	OWNER_NAME	OWNER_CITY
895	29	1216 BERGEN AVE	VL	X	VL	GROSSMICK LESTER & MARGARET	CAMDEN NJ
895	30	WS NO 33RD 100 S FARRAGUT	SY	X	occ	LOPEZ JEFFREY	CAMDEN NJ
895	31	1245 NO 33RD ST	RES	GOOD	occ	LOPEZ JEFFREY	CAMDEN NJ
895	32	1241 NO 33RD ST	RES	FAIR	occ	DELAROSA EDITO & CRUZ FELICITA	CAMDEN NJ
895	33	WS N 33RD 280 N HARRISON	VL	X	VL	CITY OF CAMDEN	CAMDEN N.J.
895	35	WS NO 33RD 180 N HARRISON	SY	X	occ	FELIX ROBERTO & DARLING M	CHERRYHILL NJ
895	36	1217 NO 33RD ST	RES	GOOD	OCC	RODRIGUEZ DARLING M	CAMDEN NJ
895	37	1211 NO 33RD ST	RES	GOOD	occ	FELICIANO EDGARDO & FLOR	CAMDEN NJ
895	38	1201 NO 33RD ST	RES	FAIR	occ	MOLINA ANTONIO & ANA M	CAMDEN NJ
895	41	1237 NO 33RD ST	VL	X	VL	CITY OF CAMDEN	CAMDEN NJ
895	46	1215 NO 33RD ST	RES	POOR	occ	RUSI ERNESTO	CAMDEN NJ
895	47	1225 NO 33RD ST	RES	FAIR	occ	RUSSELL JOSEPH ET UX	CAMDEN NJ
895	48	1223 NO 33RD ST	RES	GOOD	occ	RAMOS JOHATHAN	CAMDEN NJ
895	50	3278 FARRAGUT AVE	RES	FAIR	occ	LESZCZYNSKI ERIC & JOLANTA	CAMDEN NJ
895	54	1243 NO 33RD ST	RES	FAIR	occ	REED TRACY	PENNSAUKEN NJ
895	55	3261 HARRISON AVE	RES	FAIR	occ	MARTINEZ HECTOR I & VAZQUEZ MARIBEL	CAMDEN NJ
895	57	3274 FARRAGUT AVE	VL	X	VL	BUTHLAY, A W	CAMDEN, N J
895	58	SS FARRAGUT AVE 20 W 33RD	VL	X	VL	LESZCZYNSKI ERIC & JOLANTA	CAMDEN NJ
895	59	WS N 33RD 200 N HARRISON	SY	X	OCC	RAMOS JOHATHAN	CAMDEN NJ
895	65	1207 NO 33RD ST	SY	X	occ	CITY OF CAMDEN	CAMDEN NJ
895	68	1214 BERGEN AVE	RES	GOOD	occ	AHMED IQBAL	MT LAUREL NJ
895	71	3255 HARRISON AVE	RES	GOOD	OCC	GROSSMICK L ET UX	CAMDEN NJ
895	74	1208 BERGEN AVE	SY	X	occ	MARTINEZ HECTOR I	CAMDEN NJ
895	77	SS FARRAGUT 80 E BERGEN	VL	X	VL	BUTHLAY A	CAMDEN NJ
896	1	SE FARRAGUT & 33RD ST	VL	X	VL	CITY OF CAMDEN	CAMDEN N.J.
896	2	3312-3314 FARRAGUT AVE	VL	X	VL	CITY OF CAMDEN	CAMDEN N.J.
896	3	SS FARRAGUT AVE 53 W 34TH	VL	X	VL	CITY OF CAMDEN	CAMDEN N.J.

BLOCK	Lot	STREET	USE	COND	O/V	OWNER_NAME	OWNER_CITY
896	4	SS FARRAGUT 33 W 34TH ST	VL	X	VL	CITY OF CAMDEN	CAMDEN N.J.
896	5	3326 FARRAGUT AVE	VL	X	VL	CITY OF CAMDEN	CAMDEN N.J.
896	6	SW FARRAGUT & 34TH ST	VL	X	VL	CITY OF CAMDEN	CAMDEN N.J.
896	8	1244 NO 33RD ST	VL	X	VL	CITY OF CAMDEN	CAMDEN N.J.
896	9	ES NO 33RD 160 N HARRISON	VL	X	VL	CITY OF CAMDEN	CAMDEN N.J.
896	11	1214 NO 33RD ST	RES	FAIR	occ	PEOPLES JACQUELINE ET AL	CAMDEN NJ
896	12	1212 NO 33RD ST	RES	POOR	occ	GOODEN NARCISSIS	CAMDEN NJ
896	13	ES N 33RD 40 N HARRISON	VL	X	VL	CITY OF CAMDEN	CAMDEN N.J.
896	14	1219 NO 34TH ST	RES	FAIR	occ	RUSHING PETER	CAMDEN NJ
896	25	NE 33RD & HARRISON AVE	VL	X	VL	CITY OF CAMDEN	CAMDEN N.J.
896	26	ES N 33RD 280 N HARRISON	VL	X	VL	CITY OF CAMDEN	CAMDEN N.J.
896	27	ES N 33RD 260 N HARRISON	VL	X	VL	CITY OF CAMDEN	CAMDEN N.J.
896	30	WS N 34TH 300 N HARRISON	VL	X	VL	CITY OF CAMDEN	CAMDEN N.J.
896	32	ES N 33RD 380 N HARRISON	VL	X	VL	CITY OF CAMDEN	CAMDEN N.J.
896	33	1254 NO 33RD ST	RES	FAIR	occ	DELEON MARYLAND & LUCIANO ANGEL DAV	CAMDEN NJ
896	36	1205 NO 34TH ST	RES	FAIR	occ	GARCIA MIGUEL A	CAMDEN NJ
896	39	1229 NO 34TH ST	RES	FAIR	occ	MERCADO DIANA	CAMDEN NJ
896	40	WS NO 34TH 340 N HARRISON	VL	X	VL	CITY OF CAMDEN	CAMDEN N.J.
896	43	1213 NO 34TH ST	RES	GOOD	occ	COLUCCI R A ET UX	CAMDEN NJ
896	44	WS NO 34TH 140 NO HARRISO	SY	X	occ	RUSHING PETER	CAMDEN NJ
896	49	WS N 34TH 320 N HARRISON	VL	X	VL	CITY OF CAMDEN	CAMDEN N.J.
896	50	WS NO 34TH 80 NO HARRISON	SY	X	occ	COLLUCCI ROBERT A & EDITH M	CAMDEN NJ
897	15	3406 FARRAGUT AVE	SY	X	occ	MACNEILL SCOTT D	CAMDEN NJ
897	16	3410 FARRAGUT AVE	RES	GOOD	occ	BYRD MALCOLM C B LLC	CAMDEN NJ
897	17	3412 FARRAGUT AVE	RES	FAIR	occ	ABED ANUAR M	CAMDEN NJ
897	18	3414 FARRAGUT AVE	SY	X	occ	CITY OF CAMDEN	CAMDEN NJ
897	19	3416 FARRAGUT AVE	RES	POOR	occ	ABED NAJWA J	CAMDEN NJ

BLOCK	Lot	STREET	USE	COND	O/V	OWNER_NAME	OWNER_CITY
897	20	SS FARRAGUT 53 W 35TH ST	VL	X	VL	CITY OF CAMDEN	CAMDEN N.J.
897	21	3422 FARRAGUT AVE	VL	X	VL	CITY OF CAMDEN	CAMDEN NJ
897	22	SW FARRAGUT & 35TH ST	VL	X	VL	CITY OF CAMDEN	CAMDEN N.J.
897	24	WS NO 35TH 60 NO HARRISON	SY	X	occ	ROMERO GEORGE T	CAMDEN NJ
897	28	ES NO 34TH 200 N HARRISON	SY	X	occ	HERNANDEZ JUAN T & IRIS I	CAMDEN NJ
897	31	1216 NO 34TH ST	RES	GOOD	occ	TORRES EDWIN & CARMEN L	CAMDEN NJ
897	34	1227 NO 35TH ST	VL	X	VL	CITY OF CAMDEN	CAMDEN NJ
897	35	1225 NO 35TH ST	VL	X	VL	CITY OF CAMDEN	CAMDEN N.J.
897	37	1220 NO 34TH ST	RES	FAIR	occ	LEIVA CELIA A	CAMDEN NJ
897	42	1202 NO 34TH ST	RES	GOOD	occ	ALVEREZ JOSE	CAMDEN NJ
897	45	1232 NO 34TH ST	RES	GOOD	occ	HERNANDEZ JUAN T & IRIS I	CAMDEN NJ
897	46	3415 HARRISON AVE	RES	FAIR	occ	ESPINOZA CARMEN	CAMDEN NJ
897	47	1208 NO 34TH ST	VL	X	VL	KING, A ET AL	CAMDEN, N J
897	48	3427 HARRISON AVE	RES	FAIR	occ	ROMERO GEORGE T	CAMDEN NJ
897	51	WS NO 35TH 40 NO HARRISON	SY	X	OCC	ROMERO GEORGE T	CAMDEN NJ
898	2	3518 FARRAGUT AVE	RES	FAIR	occ	RAMOS JESSE	CAMDEN NJ
898	3	SS FARRAGUT 186 E OF 35TH	VL	X	VL	CITY OF CAMDEN	CAMDEN N.J.
898	4	3522 FARRAGUT AVE	VL	X	VL	CITY OF CAMDEN	CAMDEN N.J.
898	5	3526 FARRAGUT AVE	VL	X	VL	CITY OF CAMDEN	CAMDEN NJ
898	6	SW FARRAGUT & HARRISON	VL	X	VL	CITY OF CAMDEN	CAMDEN N.J.
898	7	NE 35TH & HARRISON AVE	VL	X	VL	CITY OF CAMDEN	CAMDEN NJ
898	8	SE FARRAGUT AVE & 35TH ST	VL	X	VL	GONZALEZ EDUARDO	CAMDEN NJ
898	9	3510 FARRAGUT AVE	RES	FAIR	occ	GONZALEZ EDUARDO	CAMDEN NJ
898	10	3512 FARRAGUT AVE	VL	X	VL	CITY OF CAMDEN	CAMDEN NJ
898	11	3516 FARRAGUT AVE	RES	POOR	VB	LEE NORMAN & YOLANDA	CAMDEN NJ
898	12	SS FARRAGUT 110W HARRISON	VL	X	VL	CITY OF CAMDEN	CAMDEN N.J.
899	1	2802 BUREN AVE	VL	X	VL	LINGO INC	CAMDEN NJ

BLOCK	Lot	STREET	USE	COND	O/V	OWNER_NAME	OWNER_CITY
899	6	2808-2832 BUREN AVE	IND	FAIR	occ	J E LINGO & SONS INC	CAMDEN NJ
899	12	2836 BUREN AVE	RES	GOOD	occ	TORRES ABRAHAM	CAMDEN NJ
899	14	SS BUREN 260 E 28TH ST	SY	X	occ	SANCHEZ CRISTOBAL ROMOS	CAMDEN NJ
899	16	2850 BUREN AVE	RES	FAIR	occ	SANCHEZ CRISTOBAL ROMOS	CAMDEN NJ
899	17	2852 BUREN AVE	RES	POOR	occ	KAUFMAN DORIS	CAMDEN NJ
899	18	2854 BUREN AVE	VL	X	VL	MINIER JOVANNY C	BRONX NY
899	19	SS BUREN 360 E 28TH ST	VL	X	VL	CITY OF CAMDEN	CAMDEN N.J.
899	21	2866 BUREN AVE	RES	POOR	occ	BRYANT BETTIE	CAMDEN NJ
899	22	2870 BUREN AVE	VL	X	VL	CITY OF CAMDEN	CAMDEN NJ
899	23	2872 BUREN AVE	RES	GOOD	occ	KING CLAYTON	CAMDEN NJ
899	24	2801 HARRISON AVE	RES	FAIR	occ	RIVERA CARLOS	CAMDEN NJ
899	25	2803 HARRISON AVE	RES	FAIR	occ	PEGUERO FRANCISCO	CAMDEN NJ
899	26	2805 HARRISON AVE	RES	FAIR	occ	MENDEZ JOSE & LOPEZ JULIE	CAMDEN NJ
899	27	2807 HARRISON AVE	RES	FAIR	occ	RIVERA DEREK J	CAMDEN NJ
899	28	2809 HARRISON AVE	RES	FAIR	occ	WYATT LORRAINE M (TR)	CAMDEN NJ
899	29	2811 HARRISON AVE	RES	FAIR	occ	BERROA BERNIS Y & ALVARES CHAVELY	CAMDEN NJ
899	30	2813 HARRISON AVE	RES	FAIR	occ	MEADOWS HELEN & SPILLER STEPHEN	BROOKLYN NY
899	31	2815 HARRISON AVE	RES	FAIR	OCC	RAMIREZ CARMEN	CAMDEN NJ
899	32	2817 HARRISON AVE	RES	FAIR	OCC	ROSARIO SULAY	CAMDEN NJ
899	33	2819 HARRISON AVE	RES	FAIR	occ	SPRUILL H C ET UX	CAMDEN NJ
899	34	NS HARRISON 200 E 28TH ST	VL	X	VL	CITY OF CAMDEN	CAMDEN NJ
899	35	NS HARRISON 220 E 28TH ST	VL	X	VL	CITY OF CAMDEN	CAMDEN NJ
899	36	NS HARRISON 240 E 28TH ST	VL	X	VL	CITY OF CAMDEN	CAMDEN NJ
899	37	NS HARRISON 260 E 28TH ST	VL	X	VL	CITY OF CAMDEN	CAMDEN NJ
899	38	NS HARRISON 280 E 28TH ST	VL	X	VL	MCCLENDON DON K	CAMDEN NJ
899	45	2877 HARRISON AVE	RES	FAIR	occ	PENA PEDRO J & RODRIGUEZ CLARIBEL	CAMDEN NJ
899	46	2879 HARRISON AVE	RES	FAIR	OCC	BILAL A MIAN MONEY	BRIDGEWATER NJ

BLOCK	Lot	STREET	USE	COND	O/V	OWNER_NAME	OWNER_CITY
899	47	2883 HARRISON AVE	RES	FAIR	occ	NEGRON MARIA	CAMDEN NJ
899	73	2861 HARRISON AVE	RES	FAIR	occ	MCCLENDON DON K	CAMDEN NJ
899	74	2863 HARRISON AVE	RES	FAIR	occ	TORRES ROSALIA	COLLINGSWOOD NJ
899	75	2865 HARRISON AVE	RES	POOR	VB	BOARDLEY ROBERT JR	CAMDEN NJ
899	76	2867 HARRISON AVE	RES	FAIR	occ	KING RAYMOND JR ET UX	CAMDEN NJ
899	77	2869 HARRISON AVE	RES	POOR	VB	ZYTMAN DAVID	BROOKLYN NY
899	78	2871 HARRISON AVE	RES	FAIR	OCC	BROWN J R ET UX	CAMDEN NJ
899	79	2873 HARRISON AVE	RES	FAIR	OCC	KING RAYMOND JR ET UX	CAMDEN NJ
899	88	NS HARRISON 183 E 28TH ST	SY	X	occ	SPRUILL H C ET UX	CAMDEN NJ
899	89	2875 HARRISON AVE	RES	FAIR	occ	BROWN JOHN RAY SR	CAMDEN NJ
899	90	2881 HARRISON AVE	RES	FAIR	OCC	JOHNSON MARVIN L	GLASSBORO NJ
899	91	1315 NO 29TH ST	VL	X	VL	KHAN MOHAMED & EDWARDS WALTER J	RICHMOND HILL NY
900	48	2802 HARRISON AVE	RES	GOOD	occ	BERROA TERESA & JOSE A	CAMDEN NJ
900	50	2830 HARRISON AVENUE	RES	GOOD	осс	JAY MARIE TORRES, IRMA SANTIAGO & ISSIAS NUNEZ	CAMDEN NJ
900	50	2830 HARRISON AVENUE	RES	GOOD	осс	JAY MARIE TORRES, IRMA SANTIAGO & ISSIAS NUNEZ	CAMDEN NJ
900	51	2842 HARRISON AVE	RES	GOOD	occ	KAPIGIAN E G ET UX	CHERRY HILL N J
900	52	1259/1263 NORTH 29TH ST	RES	GOOD	occ	HOI DO / MABEL SERRANO	MT LAUREL NJ
900	53	1259/1263 NORTH 29TH ST	RES	GOOD	occ	HOI DO / MABEL SERRANO	MT LAUREL NJ
900	54	1259/1263 NORTH 29TH ST	RES	GOOD	occ	HOI DO / MABEL SERRANO	MT LAUREL NJ
900	55	2831 POLK AVE	RES	GOOD	occ	RIVERA VICTOR	CAMDEN NJ
900	56	2833 POLK AVE	RES	FAIR	occ	RIVERA VICTOR	CAMDEN NJ
900	57	2835 POLK AVE	RES	FAIR	occ	RODRIGUEZ CARMEN & DELGADO JOSE M J	CAMDEN NJ
900	58	1257 NO 29TH ST	RES	GOOD	occ	LEE EDITH ET VIR	CAMDEN NJ
900	59	1250 NO 28TH ST	RES	FAIR	occ	CRUZ CARMEN	CAMDEN NJ
900	60	1252 NO 28TH ST	RES	FAIR	OCC	CORDERO JESUS & CARMEN	CAMDEN NJ
900	61	1254 NO 28TH ST	VL	X	VL	CORDERO JESUS & CARMEN A	CAMDEN NJ

BLOCK	Lot	STREET	USE	COND	O/V	OWNER_NAME	OWNER_CITY
900	62	1256 NO 28TH ST	VL	X	VL	CORDERO JESUS & CARMEN A	CAMDEN NJ
900	63	1258 NO 28TH ST	RES	FAIR	occ	REYES SAMUEL & LUZ	CAMDEN NJ
900	64	1260 NO 28TH ST	RES	FAIR	occ	GONZALEZ LUIS A & PEREZ ELSA	CAMDEN NJ
900	65	1262 NO 28TH ST	SY	X	occ	GONZALEZ LUIS A & PEREZ ELSA	CAMDEN NJ
900	66	2814 HARRISON AVE	RES	FAIR	occ	WAPLES WARREN	CAMDEN NJ
900	67	2816 HARRISON AVE	RES	FAIR	occ	NJ HOUSING & MORTGAGE FINANCE AGENC	TRENTON NJ
900	68	2818 HARRISON AVE	RES	FAIR	OCC	ENDRES F	CAMDEN NJ
900	69	2820 HARRISON AVE	RES	FAIR	OCC	CORTEZ PERCIVAL	CAMDEN NJ
900	70	2822 HARRISON AVE	RES	FAIR	occ	VASQUEZ DOMINGO	CAMDEN NJ
900	71	2824 HARRISON AVE	RES	FAIR	occ	FUENTES ANGEL	CAMDEN NJ
900	72	2826 HARRISON AVE	SY	X	occ	ALLISON DAVID & MCCARGO ANITA	CAMDEN NJ
900	73	2830 HARRISON AVE	RES	GOOD	occ	TORRES JAYMARIE	CAMDEN NJ
900	74	2834 HARRISON AVE	RES	GOOD	occ	SANTIAGO IRMA & NUNEZ ISAIAS	CAMDEN NJ
900	75	2821 POLK AVE	RES	FAIR	occ	MUNOZ ELIZABETH, GLADYS & CARMELO	CAMDEN NJ
900	76	2825 POLK AVE	RES	FAIR	occ	ROBLES LYDIA	CAMDEN, NJ
900	77	1263 NO 29TH ST	RES	FAIR	occ	DO HOI & DO HUYEN	CAMDEN NJ
900	78	1259 NO 29TH ST	RES	FAIR	occ	SERRANO MABEL	MT LAUREL NJ
900	80	2805 POLK AVE	RES	FAIR	OCC	CRUZ NEFTALI F & CRUZ IRIS J	CAMDEN NJ
900	81	2807 POLK AVE	RES	FAIR	OCC	DURAN ALBERT & DIANA	CAMDEN NJ
900	82	2809 POLK AVE	RES	POOR	VB	CINTRON FELIX	CAMDEN NJ
900	83	2811 POLK AVE	RES	FAIR	occ	SANTIAGO ALICIA	CAMDEN NJ
900	84	2813 POLK AVE	RES	POOR	VB	READY HF JR ET UX	CAMDEN NJ
900	85	2815 POLK AVE	RES	FAIR	OCC	FONSECA LALIKEYSHA & ORTIZ JOSE E	CAMDEN NJ
900	86	2817 POLK AVE	RES	POOR	VB	READY JAMES W	CAMDEN NJ
900	87	2810 HARRISON AVE	RES	FAIR	OCC	BAKER DONALD & MARY	CAMDEN NJ
900	92	NS POLK 360 E 28TH ST	SY	X	OCC	READY MARY B	CAMDEN NJ
900	93	1253 NO 29TH ST	RES	GOOD	occ	LEBRON WILBERTO	CAMDEN NJ

BLOCK	Lot	STREET	USE	COND	O/V	OWNER_NAME	OWNER_CITY
900	94	1251 NO 29TH ST	RES	GOOD	occ	HUTCHINSON NOLAN ET UX	CAMDEN NJ
900	95	1255 NO 29TH ST	RES	GOOD	occ	LOVE KHALIL	CAMDEN NJ
901	1	2802 POLK AVE	RES	FAIR	occ	SANCHEZ EVELYN	CAMDEN NJ
901	3	2814 POLK AVE	RES	FAIR	occ	MILLER PEARL & LAWRENCE EDGAR A JR	CAMDEN NJ
901	5	SS POLK 160 E 28TH ST	SY	X	occ	SOLER MANUEL D	CAMDEN NJ
901	6	SS POLK 180 E 28TH ST	SY	X	occ	YOLER MANUEL D	CAMDEN NJ
901	7	2824 POLK AVE	RES	FAIR	OCC	SOLER MANUEL D	CAMDEN NJ
901	8	2826 POLK AVE	RES	FAIR	OCC	THE SATURN FUNDING TRUST	NEW YORK NY
901	9	2828 POLK AVE	RES	FAIR	occ	HICKEY H D	CAMDEN NJ
901	10	2830 POLK AVE	RES	FAIR	occ	MORALES REBECA	CAMDEN NJ
901	11	SS POLK 280 E 28TH ST	SY	X	occ	MORALES REBECA	CAMDEN NJ
901	12	SS POLK 300 E 28TH ST	SY	X	occ	MORALES REBECA	CAMDEN NJ
901	13	SS POLK 310 E 28TH ST	GDN	X	occ	TANIS TELEMAQUE & TANIS EVELYN	PHILADELPHIA PA
901	14	2840 POLK AVE	RES	FAIR	occ	TAVAREZ PABLO & ELVI	CAMDEN NJ
901	16	2850 POLK AVE	RES	FAIR	occ	FRETT FREDERICK ET UX	CAMDEN NJ
901	19	2854 POLK AVE	RES	GOOD	occ	MUNS ANTHONY & DEBORAH	CAMDEN NJ
901	21	1206 NO 28TH ST	RES	GOOD	occ	ELSEY PATRICIA	CAMDEN NJ
901	22	1200 NO 28TH ST	RES	GOOD	OCC	SUAREZ MARY	CAMDEN NJ
901	23	2811 TYLER AVE	RES	FAIR	OCC	LOPEZ ORLANDO	CAMDEN NJ
901	24	NS TYLER 120 E 28TH ST	SY	X	occ	LOPEZ ORLANDO	CAMDEN NJ
901	25	NS TYLER 140 E 28TH ST	SY	X	occ	LOPEZ ORLANDO	CAMDEN NJ
901	26	NS TYLER 160 E 28TH ST	SY	X	OCC	LOPEZ ORLANDO	CAMDEN NJ
901	27	NS TYLER 180 E 28TH ST	SY	X	OCC	CITY OF CAMDEN	CAMDEN NJ
901	28	2819 TYLER AVE	RES	FAIR	occ	MERCADO EFIGENIO	CAMDEN NJ
901	29	NS TYLER 220 E 28TH ST	VL	X	VL	DIMATTIA JANET	LEAGUE CITY TX
901	30	NS TYLER 240 E 28TH ST	VL	X	VL	DIMATTIA JANET	LEAGUE CITY TX
901	33	2835 TYLER AVE	RES	FAIR	OCC	GRANT RODNEY & CATHY	CAMDEN NJ

BLOCK	Lot	STREET	USE	COND	O/V	OWNER_NAME	OWNER_CITY
901	34	2839 TYLER AVE	RES	FAIR	occ	SANDOVAL IVELISSA	CAMDEN NJ
901	36	2843 TYLER AVE	RES	FAIR	occ	COLON JOSE LUIS	CAMDEN NJ
901	85	2804 POLK AVE	VL	X	VL	CITY OF CAMDEN	CAMDEN NJ
901	86	2806 POLK AVE	RES	POOR	occ	CORTES HECTOR	CAMDEN NJ
901	87	2808 POLK AVE	VL	X	VL	FLORES GEORGE L	CAMDEN NJ
901	88	2810 POLK AVE	VL	X	VL	CABRERA LUCY ET AL	CAMDEN NJ
901	89	2800 POLK AVE	VL	X	VL	CITY OF CAMDEN	CAMDEN NJ
901	90	1208 NO 28TH ST	VL	X	VL	ZINCK RONALD	DEPTFORD NJ
902	66	2930 HARRISON AVE	VL	X	VL	ROBLES ORVIN	CAMDEN NJ
902	67	SW HARRISON & 30TH ST	PARK	X	occ	CAMDEN COUNTY PARK COMMISSION	CAMDEN NJ
902	68	2926 HARRISON AVE	RES	POOR	VB	ROBLES ORVIN	CAMDEN NJ
902	69	SS HARRISON 120 E 29TH ST	VL	X	VL	ROBLES ORVIN	CAMDEN NJ
902	70	2924 HARRISON AVE	RES	GOOD	occ	ROBLES ORVIN	CAMDEN NJ
902	72	2912 HARRISON AVE	RES	FAIR	occ	TISCHNER STEVE P	CAMDEN NJ
902	76	1264 NO 29TH ST	RES	FAIR	occ	SANCHEZ ELIZABETH ET AL	CAMDEN NJ
902	85	NS POLK 140 E 29TH ST	PARK	X	occ	CAMDEN COUNTY PARK COMMISSION	CHERRY HILL NJ
902	86	NS POLK 260 E 29TH ST	PARK	X	occ	CAMDEN COUNTY PARK COMMISSION	CHERRY HILL NJ
902	94	1250 NO 29TH ST	RES	FAIR	occ	SANTOS WILFREDO ET UX	CAMDEN NJ
902	95	ES NO 29TH 40 NO POLK AVE	SY	X	occ	SANTOS WILFREDO ET UX	CAMDEN NJ
902	96	NS POLK 100 E 29TH ST	PARK	X	occ	CAMDEN COUNTY PARK COMMISSION	CHERRY HILL NJ
902	100	NS POLK 200 E 29TH ST	PARK	X	occ	CAMDEN COUNTY PARK COMMISSION	CHERRY HILL NJ
903	2	NS TYLER 100 E 29TH ST	PARK	X	occ	CAMDEN COUNTY PARK COMMISSION	CHERRY HILL NJ
903	82	1240 NO 29TH ST	RES	FAIR	occ	MERCADO HERMAN	CAMDEN NJ
903	87	1208 NO 29TH ST	RES	FAIR	OCC	GRAVES JOANNE	CAMDEN NJ
903	89	ES NO 29TH 80 SO POLK AVE	SY	Χ	OCC	GRAVES JOANNE T	CAMDEN NJ
903	90	ES NO 29TH 40 SO POLK AVE	SY	Χ	occ	MERCADO HERMAN JR & MARISOL	CAMDEN NJ
903	91	NE 29TH & TYLER AVE	VL	Χ	VL	CRAMER HILL BOYS CLUB INC	CAMDEN NJ

BLOCK	Lot	STREET	USE	COND	O/V	OWNER_NAME	OWNER_CITY
903	92	NW 30TH & TYLER AVE	PARK	Χ	occ	CAMDEN COUNTY PARK COMMISSION	CHERRY HILL NJ
903	99	SW 30TH & POLK AVE	PARK	Χ	occ	CAMDEN COUNTY PARK COMMISSION	CHERRY HILL NJ
904	3	NW 30TH & PIERCE AVE	PARK	X	occ	CAMDEN COUNTY PARK COMMISSION	CAMDEN NJ
904	73	1170 NO 29TH ST	VL	X	VL	CRAMER HILL BOYS CLUB INC	CAMDEN NJ
904	77	1158 NO 29TH ST	RES	POOR	VB	STENNETTE LLOYD R	CAMDEN NJ
904	93	SW 30TH & TYLER AVE	PARK	X	occ	CAMDEN COUNTY PARK COMMISSION	CHERRY HILL NJ
905	4	SE 30TH & HARRISON AVE	PARK	X	OCC	CAMDEN COUNTY PARK COMMISSION	CAMDEN NJ
905	25	ES 30TH 220 NO PIERCE AVE	PARK	X	occ	AJFCO	CAMDEN, N J
905	26	ES 30TH 200 NO PIERCE AVE	PARK	X	occ	SICILIA, FRANK ET ALS	CAMDEN NJ
905	27	ES 30TH 180 NO PIERCE AVE	PARK	X	occ	AJFCO	CAMDEN, N J
905	28	ES 30TH 160 NO PIERCE AVE	PARK	X	occ	AJFCO	CAMDEN, N J
905	29	ES 30TH 140 NO PIERCE AVE	PARK	X	occ	AJFCO	CAMDEN, N J
905	30	ES 30TH 120 NO PIERCE AVE	PARK	X	occ	AJFCO	CAMDEN, N J
905	31	ES 30TH 40 N OF PIERCE	PARK	X	occ	CAMDEN COUNTY PARK COMMISSION	CAMDEN NJ
905	35	ES NO 30TH 20 NO PIERCE	PARK	X	occ	CITY OF CAMDEN	CAMDEN NJ
905	36	NE 30TH & PIERCE AVE	PARK	X	occ	CITY OF CAMDEN	CAMDEN NJ
905	44	WS LOIS 440 NO PIERCE AVE	PARK	X	occ	CITY OF CAMDEN	CAMDEN NJ
905	45	1161 LOIS AVE	RES	FAIR	occ	FLORES LUIS & CARMEN	CAMDEN NJ
905	47	1155 LOIS AVE	RES	FAIR	occ	RIVAS CARMEN N	CAMDEN NJ
905	49	1149 LOIS AVE	RES	GOOD	occ	THACH THANH & DIANE	CAMDEN NJ
905	51	1143 LOIS AVE	RES	FAIR	occ	CASTILLO HUBERT L & TEODORA	CAMDEN NJ
905	53	1137 LOIS AVE	RES	FAIR	occ	HERNANDEZ CAMILA	CAMDEN NJ
905	55	1131 LOIS AVE	RES	FAIR	OCC	NIEVES MIRTA L	CAMDEN NJ
905	57	1127 LOIS AVE	RES	POOR	VB	ELLIOTT M ET AL	GIBBSBORO NJ
905	59	1121 LOIS AVE	RES	FAIR	OCC	BURGOS WILFREDO D	CAMDEN NJ
905	61	1115 LOIS AVE	RES	FAIR	OCC	SCHNABEL W C ET UX	CAMDEN NJ
905	62	1113 LOIS AVE	RES	FAIR	occ	BAEZ RAMON & VARGAS MARIA	CAMDEN NJ

BLOCK	Lot	STREET	USE	COND	O/V	OWNER_NAME	OWNER_CITY
905	63	1107 LOIS AVE	RES	FAIR	occ	MENDEZ JOSE JR	CAMDEN NJ
905	64	1103 LOIS AVE	RES	FAIR	occ	MELENDEZ ANA & BABILONIA NILDA	CAMDEN NJ
906	1	1174 LOIS AVE	MUL	FAIR	occ	CRAMER HILL APTS	SOUTH ORANGE NJ
906	7	1164 LOIS AVE	RES	GOOD	occ	RIVERA BRUNILDA I & YALIXA I	CAMDEN NJ
906	9	1158 LOIS AVE	RES	GOOD	occ	DIAZ DAVID & CARMEN ANTONIA	CAMDEN NJ
906	11	1154 LOIS AVE	RES	GOOD	occ	FIGUEROA JOSEPH & NIOVE	CAMDEN NJ
906	13	1150 LOIS AVE	RES	GOOD	OCC	BING DEIDRE D	NEW YORK NY
906	15	1144 LOIS AVE	СОМ	FAIR	OCC	CHAPARRO ARMANDO & LORENA	PENNSAUKEN NJ
906	17	1138 LOIS AVE	RES	GOOD	occ	MARTZ E ET UX	CAMDEN NJ
906	19	1130 LOIS AVE	RES	GOOD	occ	ROSADO FRANCISCO ET UX	CAMDEN NJ
906	22	1116 LOIS AVE	RES	FAIR	occ	DAVIS FAYIA	CAMDEN NJ
906	23	1114 LOIS AVE	RES	FAIR	occ	BRITT KATHLEEN	CAMDEN NJ
906	24	1110 LOIS AVE	RES	FAIR	occ	MARTINEZ IRMA	CAMDEN NJ
906	25	1106 LOIS AVE	RES	POOR	VB	POLK DONALD & ET ALS	CAMDEN NJ
906	26	1102 LOIS AVE	RES	POOR	occ	JAVIER RAFAEL	CAMDEN NJ
906	32	1161 NO 31ST ST	MUL	FAIR	occ	CRAMER HILL APTS	SOUTH ORANGE NJ
906	38	WS NO 31ST 360 NO PIERCE	SY	X	occ	CITY OF CAMDEN	CAMDEN NJ
906	39	1149 NO 31ST ST	RES	GOOD	OCC	FISHER EARL JR ET UX	CAMDEN NJ
906	40	1147 NO 31ST ST	RES	GOOD	OCC	COLON MANOLO	CAMDEN NJ
906	41	1143 NO 31ST ST	RES	FAIR	occ	DIAZ JOSE LUIS	CAMDEN NJ
906	42	1141 NO 31ST ST	RES	GOOD	occ	MALDONADO WILFREDO ET UX	CAMDEN NJ
906	43	1137 NO 31ST ST	RES	POOR	VB	MINIER TAISHA E	CAMDEN NJ
906	44	1135 NO 31ST ST	RES	POOR	VB	VANDERGRIFT ROBERT & DONNA L	CAMDEN NJ
906	45	1129 NO 31ST ST	RES	FAIR	occ	MARTINEZ GLADYS & ANGEL F	CAMDEN NJ
906	47	1125 NO 31ST ST	RES	GOOD	OCC	PAGAN JOSE & DENISE	CAMDEN NJ
906	49	1121 NO 31ST ST	RES	GOOD	OCC	BALTODANO ALEJANDRO & ZENEYDA D	CAMDEN NJ
906	50	1117 NO 31ST ST	RES	GOOD	OCC	TORRES HECTOR SR & MAYRA I	CAMDEN NJ

BLOCK	Lot	STREET	USE	COND	O/V	OWNER_NAME	OWNER_CITY
906	52	WS NO 31ST 80 NO PIERCE	SY	X	occ	TORRES HECTOR SR & MAYRA I	CAMDEN NJ
906	53	1107 NO 31ST ST	RES	FAIR	occ	GONZALEZ ORLANDO	CAMDEN NJ
906	55	1103 NO 31ST ST	RES	FAIR	occ	MARTINEZ EXILIANO & CINTRON EVELYN	CAMDEN NJ
906	56	NW 31ST & PIERCE AVE	SY	X	occ	MARTINEZ EXILIANO & CINTRON EVELYN	CAMDEN NJ
906	65	ES LOIS 480 NO PIERCE AVE	VL	X	VL	RIVERA BRUNILDA I & YALIXA I	CAMDEN NJ
906	117	1108 LOIS AVE	RES	GOOD	occ	CRUZ NELLY	CAMDEN NJ
907	61	1166 NO 31ST ST	MUL	FAIR	OCC	CRAMER HILL APTS	SOUTH ORANGE NJ
907	66	1158 NO 31ST ST	RES	POOR	OCC	PALERMO JOHN	PENNSAUKEN NJ
907	67	1156 NO 31ST ST	RES	FAIR	occ	TOBOLSKY N	CHERRYHILL NJ
907	68	1152 NO 31ST ST	RES	FAIR	occ	FISHER CHERYL L	CAMDEN NJ
907	69	1150 NO 31ST ST	RES	POOR	VB	RODRIGUEZ FRANCISCO	CAMDEN NJ
907	70	1146 NO 31ST ST	RES	FAIR	OCC	PALMA FRANCISCO & AURORA	CAMDEN NJ
907	71	1144 NO 31ST ST	RES	FAIR	occ	WHITAKER FLOYD & REDD BERNESSA	CAMDEN NJ
907	72	1140 NO 31ST ST	RES	FAIR	OCC	WILLIAMS EUGENE	CAMDEN NJ
907	73	1138 NO 31ST ST	RES	FAIR	OCC	TOBOLSKY NELSON	CHERRY HILL NJ
907	74	1134 NO 31ST ST	RES	FAIR	OCC	DURAN ALBERT	CHERRY HILL NJ
907	75	1132 NO 31ST ST	RES	FAIR	occ	ALFARO ANA M	CAMDEN NJ
907	77	1122 NO 31ST ST	MUL	FAIR	OCC	CRAMER HILL APTS	SOUTH ORANGE NJ
907	80	1116 NO 31ST ST	RES	FAIR	OCC	CASTRO WILFREDO & ROSARIO MARTITA	COLLINGSWOOD NJ
907	81	1114 NO 31ST ST	RES	GOOD	OCC	LOPEZ JEFFREY & INOCENCIA	CAMDEN NJ
907	82	1108 NO 31ST ST	RES	FAIR	occ	WAGNER TIMOTHY	PENNSAUKEN NJ
907	85	1102 NO 31ST ST	RES	FAIR	OCC	COLON YANIRA	CAMDEN NJ
907	87	1185 BEIDEMAN AVE	RES	GOOD	OCC	AGOSTINI JOSE J & ALICE T	CAMDEN NJ
907	88	1177 BEIDEMAN AVE	RES	FAIR	occ	RIVERA ELIGIO ET UX	CAMDEN NJ
907	90	1173 BEIDEMAN AVE	RES	FAIR	OCC	MONTANEZ YOLANDA & PERALTA FILOMENA	CAMDEN NJ
907	92	1167 BEIDEMAN AVE	RES	FAIR	OCC	LONABAUGH JAMES F & GLADYS R	CAMDEN NJ
907	94	1161 BEIDEMAN AVE	RES	GOOD	OCC	VELAZQUEZ CARMEN	CAMDEN NJ

BLOCK	Lot	STREET	USE	COND	O/V	OWNER_NAME	OWNER_CITY
907	96	1157 BEIDEMAN AVE	RES	FAIR	occ	FERRER MAGDA & MASSA LEIRE	CAMDEN NJ
907	101	1147 BEIDEMAN AVE	RES	GOOD	occ	LABOY ROSS & RODRIGUEZ ISABEL	CAMDEN NJ
907	102	1141 BEIDEMAN AVE	RES	GOOD	occ	FELICIANO JOSE O SR	CAMDEN NJ
907	104	1135 BEIDEMAN AVE	RES	GOOD	occ	SANCHEZ JOSE & RODRIGUEZ ANTONIO	CAMDEN NJ
907	106	1129 BEIDEMAN AVE	RES	GOOD	occ	RUIZ CARLOS A	CAMDEN NJ
907	108	1123 BEIDEMAN AVE	RES	FAIR	occ	THAME HEDLEY & SHARON	CAMDEN NJ
907	110	1117 BEIDEMAN AVE	RES	GOOD	OCC	RIVAS RAFAEL & LUDOVINA ANTONIA	CAMDEN NJ
907	112	1113 BEIDEMAN AVE	RES	FAIR	OCC	BURGOS PEDRO	CAMDEN NJ
907	114	1107 BEIDEMAN AVE	RES	POOR	VB	RUSSELL, M A	CAMDEN, N J
907	115	1103 BEIDEMAN AVE	RES	GOOD	occ	MARTINEZ EXILIANO	CAMDEN NJ
908	1	SE BEIDEMAN&HARRISON	VL	X	VL	CITY OF CAMDEN	CAMDEN NJ
908	2	ES BEIDEMAN 560 N PIERCE	SY	X	OCC	WALTER GILBERT C & JAMES M	CAMDEN NJ
908	3	ES BEIDEMAN 540 N PIERCE	SY	X	occ	WALTER GILBERT C & WALTER JAMES M	CAMDEN NJ
908	4	1172 BEIDEMAN AVE	RES	GOOD	OCC	WALTER GILBERT C & JAMES M	CAMDEN NJ
908	6	1168 BEIDEMAN AVE	RES	FAIR	OCC	CAMANO ANTHONY	CAMDEN NJ
908	8	1164 BEIDEMAN AVE	RES	GOOD	OCC	RIVERA WALLY ET UX	CAMDEN NJ
908	9	1158 BEIDEMAN AVE	RES	GOOD	occ	NUNEZ ESMERITO	CAMDEN NJ
908	11	1152 BEIDEMAN AVE	RES	GOOD	OCC	RIVERA AIDA I	CAMDEN NJ
908	13	1148 BEIDEMAN AVE	RES	GOOD	OCC	MCFADDEN EUGENE A, LABOY ISABEL R &	CAMDEN NJ
908	15	1142 BEIDEMAN AVE	RES	FAIR	OCC	GOMEZ JOSE E & NERYS A	CAMDEN NJ
908	16	1138 BEIDEMAN AVE	RES	FAIR	occ	PEARCE SADIE M ET VIR	CAMDEN NJ
908	20	1128 BEIDEMAN AVE	RES	FAIR	OCC	RUIZ XIOMARA & RUIZ OMAR	CAMDEN NJ
908	21	1124 BEIDEMAN AVE	RES	FAIR	OCC	GOMEZ JOSE & NERYS	CAMDEN NJ
908	22	1122 BEIDEMAN AVE	RES	FAIR	occ	ABED ABED	CAMDEN NJ
908	23	1120 BEIDEMAN AVE	RES	FAIR	OCC	KLEIN WILLIAM A	CAMDEN NJ
908	24	1116 BEIDEMAN AVE	RES	FAIR	OCC	BONNER CRYSTAL & SPENCER MARSHA	CAMDEN NJ
908	25	1114 BEIDEMAN AVE	RES	FAIR	OCC	FIGUEROA DORA L & YESCAS IVANIA D	CAMDEN NJ

BLOCK	Lot	STREET	USE	COND	O/V	OWNER_NAME	OWNER_CITY
908	26	1112 BEIDEMAN AVE	RES	FAIR	occ	PALMA JOSE C & RODRIGUEZ MARTHA	CAMDEN NJ
908	27	1108 BEIDEMAN AVE	RES	FAIR	occ	LOMBARDI ANTHONY	DELAIR NJ
908	28	1106 BEIDEMAN AVE	RES	FAIR	occ	MARTINEZ EXILIANO	CAMDEN NJ
908	29	ES BEIDEMAN 20 N PIERCE	SY	X	occ	SECY OF HUD	HATBORO PA
908	30	NE BEIDEMAN & PIERCE	SY	X	occ	SECY OF HUD	HATBORO PA
908	31	1159 NO 32ND ST	RES	POOR	VB	HOLLIDAY THEODORE	EDISON NJ
908	32	1157 NO 32ND ST	RES	POOR	VB	CITY OF CAMDEN	CAMDEN NJ
908	33	1151 NO 32ND ST	MUL	FAIR	OCC	CRAMER HILL APTS	SOUTH ORANGE NJ
908	34	1147 NO 32ND ST	RES	GOOD	occ	ALVAREZ REINA A	CAMDEN NJ
908	35	1145 NO 32ND ST	RES	GOOD	occ	HAMILTON NORMAN III ET AL	CAMDEN NJ
908	36	1137 NO 32ND ST	MUL	FAIR	OCC	CRAMER HILL APTS	SOUTH ORANGE NJ
908	37	1133 NO 32ND ST	RES	FAIR	OCC	SMITH GWENDA	CAMDEN NJ
908	38	1131 NO 32ND ST	RES	FAIR	occ	MONT DEVID	CAMDEN NJ
908	40	1123 NO 32ND ST	MUL	FAIR	OCC	CRAMER HILL APTS	SOUTH ORANGE NJ
908	47	1107 NO 32ND ST	VL	X	VL	DEJESUS LEONORE	CAMDEN NJ
908	49	1103 NO 32ND ST	RES	FAIR	OCC	ROSARIO GERSON	CAMDEN NJ
908	50	1101 NO 32ND ST	RES	POOR	VB	TEJERO JAIME	CAMDEN NJ
908	101	1110 BEIDEMAN AVE	RES	FAIR	OCC	ABED FIHMI	CAMDEN NJ
908	102	1118 BEIDEMAN AVE	RES	POOR	VB	HAZELTON STEVEN	CAMDEN NJ
908	103	1126 BEIDEMAN AVE	RES	FAIR	occ	GOLDSMITH BONNIE	CAMDEN NJ
909	51	1156 NO 32ND ST	RES	POOR	occ	MUNICIPAL LIEN PROPERTIES LP	TINTON FALLS NJ
909	52	1154 NO 32ND ST	RES	POOR	OCC	PANETO ISRAEL & CARMEN	PENNSAUKEN NJ
909	53	1146 NO 32ND ST	MUL	FAIR	OCC	CRAMER HILL APTS	SOUTH ORANGE NJ
909	54	1142 NO 32ND ST	RES	GOOD	occ	GONZALEZ MIGUEL A & IRIS D	CAMDEN NJ
909	55	1136 NO 32ND ST	MUL	FAIR	OCC	CRAMER HILL APTS	SOUTH ORANGE NJ
909	56	ES N 32ND 340 N PIERCE	SY	X	OCC	CITY OF CAMDEN	CAMDEN NJ
909	57	1130 NO 32ND ST	RES	FAIR	OCC	MCBRIDE MELVIN J ET UX	CAMDEN NJ

BLOCK	Lot	STREET	USE	COND	O/V	OWNER_NAME	OWNER_CITY
909	58	1124 NO 32ND ST	RES	POOR	occ	MAZAHREH HUSAM	CAMDEN NJ
909	59	1122 NO 32ND ST	RES	FAIR	occ	SOSA EBIN & CARDONA YOLANI	CAMDEN NJ
909	60	1118 NO 32ND ST	RES	FAIR	occ	SANCHEZ JOSE ANTONIO	CAMDEN NJ
909	62	1114 NO 32ND ST	RES	GOOD	occ	GARCIA ISABEL	CAMDEN NJ
909	65	1100-1106 NO 32ND ST	COM	POOR	occ	PANARA ALBERT ET UX	CHERRY HILL NJ
909	66	1183 BERGEN AVE	RES	FAIR	occ	ALBARRACIN SARAH I	CAMDEN NJ
909	68	1179 BERGEN AVE	RES	GOOD	OCC	TORRES ALEX & SANDRA	CAMDEN NJ
909	71	1171 BERGEN AVE	RES	FAIR	OCC	WILLIAMS BETTY	CAMDEN NJ
909	73	1169 BERGEN AVE	RES	FAIR	occ	FUENTES ANA CELIA	CAMDEN NJ
909	74	1155 BERGEN AVE	RES	FAIR	occ	POLO SARINA A	CAMDEN NJ
909	75	1153 BERGEN AVE	RES	GOOD	OCC	MARTINEZ JOSE L	CAMDEN NJ
909	76	1145 BERGEN AVE	RES	GOOD	OCC	FARINA PILAR	CAMDEN NJ
909	80	1139 BERGEN AVE	RES	FAIR	occ	FRENZEL EMIL J ET UX	CAMDEN NJ
909	82	1133 BERGEN AVE	RES	GOOD	occ	WILLIAMSON MICHAEL A ET UX	CAMDEN NJ
909	83	1131 BERGEN AVE	RES	FAIR	OCC	SULZBACH HELEN	CAMDEN NJ
909	85	1125 BERGEN AVE	RES	FAIR	OCC	COLLAZO WILLIAM & ANA	CAMDEN NJ
909	87	1119 BERGEN AVE	RES	FAIR	occ	WILLIAMS WILLIAM ET UX	CAMDEN NJ
909	90	1115 BERGEN AVE	RES	GOOD	OCC	VAUTIER DANIEL	CAMDEN NJ
909	92	3215 PIERCE AVE	RES	GOOD	OCC	URENA JOSE & SABARIS WENDY	CAMDEN NJ
909	97	1128 NO 32ND ST	RES	FAIR	OCC	MOORE JOHN R	MARLTON NJ
909	99	3219 PIERCE AVE	RES	GOOD	occ	ZAYS EFRAIN & ROBLES LISSED	CAMDEN NJ
910	1	1180 BERGEN AVE	RES	POOR	OCC	BARFOOT FREDERICK J JR	CAMDEN NJ
910	2	ES BERGEN 560 N PIERCE	SY	X	occ	BARFOOT FREDERICK J JR	CAMDEN NJ
910	3	1170 BERGEN AVE	MUL	FAIR	occ	CRAMER HILL APTS	SOUTH ORANGE NJ
910	6	ES BERGEN 480 N PIERCE	SY	X	OCC	PIERSON JEFFREY S	CAMDEN NJ
910	7	1164 BERGEN AVE	RES	FAIR	OCC	PIERSON JEFFREY S	CAMDEN NJ
910	8	1162 BERGEN AVE	RES	FAIR	OCC	CASTILLO FAUSTO M	CHERRY HILL NJ

BLOCK	Lot	STREET	USE	COND	O/V	OWNER_NAME	OWNER_CITY
910	9	1160 BERGEN AVE	RES	POOR	occ	SERRANO ANA L	CAMDEN NJ
910	10	1158 BERGEN AVE	RES	FAIR	occ	MEHEDEN K	CAMDEN NJ
910	11	1156 BERGEN AVE	RES	FAIR	occ	TOBOLSKY NELSON	CHERRY HILL NJ
910	12	1154 BERGEN AVE	RES	POOR	occ	BATISTA CLOSETIS	CAMDEN NJ
910	13	ES BERGEN 350 N PIERCE	SY	X	occ	KABIA ABDULLAH B & ANN	CAMDEN NJ
910	14	1142 BERGEN AVE	RES	FAIR	occ	KABIA ABDULLAH B & ANN	CAMDEN NJ
910	15	1138 BERGEN AVE	RES	FAIR	OCC	JOHNSON BRUCE	CHERRYHILL NJ
910	16	1136 BERGEN AVE	RES	FAIR	OCC	DELGADO DANIEL & LUZ N	CAMDEN NJ
910	18	ES BERGEN 240 N PIERCE	SY	X	occ	SANTIAGO WILFREDO & ESTHER	CAMDEN NJ
910	20	1130 BERGEN AVE	MUL	FAIR	occ	CRAMER HILL APTS	SOUTH ORANGE NJ
910	21	1120 BERGEN AVE	RES	FAIR	occ	WHITAKER JAMES & LUZ	CAMDEN NJ
910	23	ES BERGEN 100 N PIERCE	SY	X	occ	CITY OF CAMDEN	CAMDEN NJ
910	26	1100 BERGEN AVE	MUL	FAIR	occ	CRAMER HILL APTS	SOUTH ORANGE NJ
910	27	1167 NO 33RD ST	RES	FAIR	occ	BARFOOT FREDERICK	CAMDEN NJ
910	29	1165 NO 33RD ST	RES	FAIR	occ	FLORES WILFREDO	CAMDEN NJ
910	30	WS N 33RD 520 N PIERCE	SY	X	occ	FLORES WILFREDO	CAMDEN NJ
910	31	1161 NO 33RD ST	RES	GOOD	occ	NGUYEN QUOC V	PENNSAUKEN NJ
910	33	1155 NO 33RD ST	RES	POOR	OCC	CINTRON ISRAEL F	COVINA CA
910	36	1147 NO 33RD ST	MUL	FAIR	OCC	CRAMER HILL APTS	SOUTH ORANGE NJ
910	39	1137 NO 33RD ST	RES	GOOD	occ	DURAN JOSE A & DURAN FERRELA	CAMDEN NJ
910	42	1129 NO 33RD ST	MUL	FAIR	occ	CRAMER HILL APTS	SOUTH ORANGE NJ
910	44	1127 NO 33RD ST	RES	POOR	VB	DEFINITIVE PROPERTIES LLC	OAKLYN NJ
910	46	1119 NO 33RD ST	RES	FAIR	OCC	ZABALA LEONARDO & NUNEZ LISETTE	CAMDEN NJ
910	48	1111 NO 33RD ST	RES	FAIR	occ	MOLINO ANTONIO & ANA	CAMDEN NJ
910	50	1109 NO 33RD ST	RES	FAIR	occ	MOLINA ANTONIO & ANA MARIA	CAMDEN NJ
910	51	1107 NO 33RD ST	RES	FAIR	occ	NIEVES JEANETTE	CAMDEN NJ
910	52	1103 NO 33RD ST	VL	X	VL	MC CURRY, ELAINE	DEPTFORD NJ

BLOCK	Lot	STREET	USE	COND	O/V	OWNER_NAME	OWNER_CITY
910	54	1101 NO 33RD ST	VL	X	VL	CHEW J M - CHEW B	CAMDEN NJ
911	55	1168 NO 33RD ST	RES	FAIR	OCC	DINKELS MELVIN	BROOKLYN NY
911	56	1166 NO 33RD ST	RES	FAIR	occ	RODRIGUEZ SANTOS A & ANA M	CAMDEN NJ
911	57	1164 NO 33RD ST	RES	FAIR	OCC	GAINES DENISE M	CAMDEN NJ
911	58	1162 NO 33RD ST	RES	FAIR	OCC	AHMED IQBAL & SALINAS MARIE A	MT LAUREL NJ
911	59	1160 NO 33RD ST	RES	FAIR	occ	PENNINGTON DAMON J & SONIA	CAMDEN NJ
911	60	1158 NO 33RD ST	RES	FAIR	occ	GRANT JUANITA	CAMDEN NJ
911	61	1156 NO 33RD ST	RES	FAIR	occ	ARROYO KEITH	CAMDEN NJ
911	62	1154 NO 33RD ST	RES	POOR	VB	CHANDLER ROGER D	CAMDEN NJ
911	63	1152 NO 33RD ST	RES	FAIR	occ	PEREZ VICTOR M	CAMDEN NJ
911	64	1150 NO 33RD ST	RES	FAIR	OCC	SANTIAGO SAMUEL & AURELIA M ET ALS	CAMDEN NJ
911	65	1144 NO 33RD ST	RES	POOR	VB	MIAN REALTY PARTNERS	BRIDGEWATER NJ
911	66	1142 NO 33RD ST	RES	FAIR	occ	RAINEY CYNTHIA	CAMDEN NJ
911	67	1140 NO 33RD ST	RES	FAIR	OCC	ROMAN ENID	CAMDEN NJ
911	68	1138 NO 33RD ST	RES	FAIR	OCC	VASQUEZ FERDINAND	CAMDEN NJ
911	69	1136 NO 33RD ST	RES	FAIR	occ	REYES BIENVENIDO	PENNSAUKEN NJ
911	70	1134 NO 33RD ST	RES	FAIR	occ	MELLET LISA D	CAMDEN NJ
911	71	1132 NO 33RD ST	RES	FAIR	OCC	ORTIZ EDELMIRA	CAMDEN NJ
911	72	1130 NO 33RD ST	RES	FAIR	OCC	COLEMAN GREGORY P	CAMDEN NJ
911	73	1128 NO 33RD ST	RES	FAIR	occ	HARRY WAGMAN	BROOKLYN NY
911	74	1126 NO 33RD ST	RES	FAIR	occ	BANKERS TRUST OF CALIFORNIA	IRVINE CA
911	75	1120 NO 33RD ST	RES	FAIR	OCC	GONZALEZ OMAIRA	CAMDEN NJ
911	76	1118 NO 33RD ST	RES	FAIR	OCC	SOTO ERASMO & ROSA	CAMDEN NJ
911	77	1116 NO 33RD ST	RES	FAIR	occ	JOHNSON DARYL W	PENNSAUKEN NJ
911	78	1114 NO 33RD ST	RES	FAIR	OCC	TROCHE JOSE S SR	CAMDEN NJ
911	79	1112 NO 33RD ST	RES	FAIR	OCC	RIVERA ZENAIDA	CAMDEN NJ
911	80	1110 NO 33RD ST	RES	FAIR	OCC	MORALES CARMEN	CAMDEN NJ

BLOCK	Lot STREET	USE	COND	O/V	OWNER_NAME	OWNER_CITY
911	81 1108 NO 33RD ST	RES	FAIR	occ	CARTER EMMA MAY	CAMDEN NJ
911	82 1106 NO 33RD ST	RES	FAIR	occ	KING MARY & KING JAMAL	CAMDEN NJ
911	83 1104 NO 33RD ST	RES	FAIR	OCC	GERUNDO ROBERT	CAMDEN NJ
911	84 1102 NO 33RD ST	RES	FAIR	OCC	JIMENEZ JOSE	CAMDEN NJ
911	85 1181 NO 34TH ST	RES	GOOD	OCC	RIVERA RAFAEL ET UX	CAMDEN NJ
911	88 WS N 34TH 500 N PIERCE	SY	X	OCC	RIVERA FERNANDO	CAMDEN NJ
911	90 1161 NO 34TH ST	RES	FAIR	OCC	AZCONA JUAN E	CAMDEN NJ
911	91 1157 NO 34TH ST	RES	POOR	occ	DALEY P J ET UX	CAMDEN NJ
911	92 WS N 34TH 420 N PIERCE	SY	X	occ	DALEY P J ET UX	CAMDEN NJ
911	93 1141 NO 34TH ST	RES	GOOD	occ	LUNA ANGEL L & BLANCA G	CAMDEN NJ
911	94 1139 NO 34TH ST	RES	GOOD	occ	KING CHARLES A	CAMDEN NJ
911	95 1137 NO 34TH ST	RES	GOOD	occ	BONILLA ALVARO E	CAMDEN NJ
911	96 1135 NO 34TH ST				BASSEL THOMAS	BURLINGTON, NJ
911	97 1133 NO 34TH ST	RES	GOOD	occ	MIEZAN MATTHEW	LINDENWOLD NJ
911	98 1131 NO 34TH ST	RES	GOOD	occ	DALE R ET UX	CAMDEN NJ
911	99 1129 NO 34TH ST	RES	GOOD	occ	THOMAS LEONARD JR ET UX	CAMDEN NJ
911	100 1127 NO 34TH ST	RES	GOOD	occ	SPELLMAN BERNADETTE	CAMDEN NJ
911	101 1125 NO 34TH ST	RES	GOOD	occ	ANDRUSCHUK J ET UX	CAMDEN NJ
911	102 1123 NO 34TH ST	RES	GOOD	occ	MARTINEZ STEVEN & SANDRA L	CAMDEN NJ
911	103 1121 NO 34TH ST	RES	GOOD	occ	SCHNEIDER JOHANNA ET VIR	CAMDEN NJ
911	104 1119 NO 34TH ST	RES	GOOD	occ	DEJESUS ANNA R	CAMDEN NJ
911	105 1117 NO 34TH ST	RES	FAIR	occ	JONES DONALD D	SAN ANTONIO TX
911	106 1115 NO 34TH ST	RES	FAIR	occ	CRUZ SAMUEL SR	CAMDEN NJ
911	107 1113 NO 34TH ST	RES	POOR	VB	DORSO J A ET UX	CAMDEN NJ
911	108 1111 NO 34TH ST	RES	GOOD	occ	LEIVA SONIA	CAMDEN NJ
911	109 1109 NO 34TH ST				VILLA SIXTO JR	CAMDEN NJ
911	110 1107 NO 34TH ST	RES	FAIR	occ	WALLACE JEAN	CAMDEN NJ

BLOCK	Lot	STREET	USE	COND	O/V	OWNER_NAME	OWNER_CITY
911	111	1105 NO 34TH ST	RES	FAIR	occ	BOGGS LLOYD S SR	CAMDEN NJ
911	112	1103 NO 34TH ST	RES	GOOD	occ	SANCHEZ JOSE & PRISCILA	CAMDEN NJ
911	113	1101 NO 34TH ST	RES	GOOD	occ	RIVERA EZEQUIEL & RIVERA NIJITA	CAMDEN NJ
911	115	SS HARRISION 100 W 34TH	VL	X	VL	CITY OF CAMDEN	CAMDEN NJ
912	1	1182 NO 34TH ST	RES	FAIR	occ	HERNANDEZ FRANKLIN	CAMDEN NJ
912	3	1178 NO 34TH ST	RES	POOR	occ	POLO LUZ H & CASILLAS MIGUEL A	CAMDEN NJ
912	5	1162 NO 34TH ST	MUL	FAIR	occ	CRAMER HILL APTS	SOUTH ORANGE NJ
912	6	ES N 34TH 420 N PIERCE	SY	X	occ	RODRIGUEZ MARIA	CAMDEN NJ
912	7	1156 NO 34TH ST	RES	POOR	occ	RODRIGUEZ MARIA	CAMDEN NJ
912	8	1154 NO 34TH ST	VL	X	VL	ROMERO ASSOCIATED INVESTMENTS INC	CAMDEN NJ
912	9	1152 NO 34TH ST	RES	GOOD	occ	FARR BERTA	CAMDEN NJ
912	10	ES N 34TH 340 N PIERCE	SY	X	occ	IOSELLI ROBERTO	CAMDEN NJ
912	12	1144 NO 34TH ST	RES	GOOD	occ	RODRIGUEZ DIANA	CAMDEN NJ
912	14	ES N 34TH 260 N PIERCE	SY	X	occ	SANTANA JOSE A & FRANCISCA A	CAMDEN NJ
912	15	ES N 34TH 240 N PIERCE	SY	X	occ	SANTANA JOSE A & FRANCISCA A	CAMDEN NJ
912	16	1124 NO 34TH ST	RES	FAIR	occ	SANTANA JOSE A & FRANCISCA A	CAMDEN NJ
912	18	1122 NO 34TH ST	MUL	FAIR	occ	CRAMER HILL APTS	SOUTH ORANGE NJ
912	22	1114 NO 34TH ST	RES	POOR	VB	FORD MARJORIE	CAMDEN NJ
912	23	1109 NO 35TH ST	RES	GOOD	occ	COLLINGS MARTHA & WILLIAM E	CAMDEN NJ
912	24	1185 NO 35TH ST	RES	GOOD	occ	MENDEZ ANGEL M	CAMDEN NJ
912	25	1183 NO 35TH ST	RES	FAIR	occ	RAMOS JESSE	CAMDEN NJ
912	27	1175 NO 35TH ST	RES	GOOD	occ	HIGGENBOTHAM HERNETTE & BOONE MALCO	HILLSIDE NJ
912	29	1167 NO 35TH ST	MUL	FAIR	OCC	CRAMER HILL APTS	SOUTH ORANGE NJ
912	31	1163 NO 35TH ST	RES	GOOD	OCC	RIVERA MILTON & MARILUZ	CAMDEN NJ
912	33	WS N 35TH 400 N PIERCE	SY	X	occ	GONZALEZ JOSE D & MAGDA I	CAMDEN NJ
912	34	WS N 35TH 380 N PIERCE	VL	X	VL	ROMERO ASSOCIATED INVESTMENTS INC	CAMDEN NJ
912	35	1133 NO 35TH ST	MUL	FAIR	OCC	CRAMER HILL APTS	SOUTH ORANGE NJ

BLOCK	Lot	STREET	USE	COND	O/V	OWNER_NAME	OWNER_CITY
912	37	1127 NO 35TH ST	COM	FAIR	occ	CAMCARE HEALTH CORP	CAMDEN, N J
912	41	1123 NO 35TH ST	MUL	FAIR	occ	CRAMER HILL APTS	SOUTH ORANGE NJ
912	43	WS N 35TH 140 N PIERCE	SY	X	occ	CRAMER HILL APTS	SOUTH ORANGE NJ
912	44	1115 NO 35TH ST	RES	FAIR	occ	CRAMER HILL APTS	SOUTH ORANGE NJ
912	46	NW 35TH & PIERCE AVE	SY	X	occ	COLLINGS MARTHA & WILLIAM E	CAMDEN NJ
912	47	1112 NO 34TH ST	RES	GOOD	occ	RODRIGUEZ GABRIEL	CAMDEN NJ
912	48	1113 NO 35TH ST	MUL	FAIR	OCC	CRAMER HILL APARTMENTS	SOUTH ORANGE NJ
912	49	1100 NO 34TH ST	MUL	FAIR	OCC	CRAMER HILL APTS	SOUTH ORANGE NJ
913	1	1144 NO 35TH ST	MUL	FAIR	occ	CRAMER HILL APTS	SOUTH ORANGE NJ
913	2	WS N 36TH 34 S HARRISON	SY	X	occ	RAMOS NOEL JR & DORA ET AL	LAKERS NJ
913	3	1187-1191 NO 36TH ST	RES	FAIR	occ	BOLADO VIOLA ET ALS	CAMDEN NJ
913	4	WS N 36TH 398 N PIERCE	VL	X	VL	PROCTOR DAWN	CHERRY HILL NJ
913	5	1110-1112 NO 35TH STREET	MUL	FAIR	occ	CRAMER HILL APTS	SOUTH ORANGE NJ
913	6	3535 PIERCE AVE	RES	FAIR	occ	MILLS PHILLIP L JR	CAMDEN NJ
913	7	1157 NO 36TH ST	VL	X	VL	PROCTOR DAWN	CHERRY HILL NJ
913	8	1155 NO 36TH ST	SY	X	occ	PROCTOR DAWN	CHERRY HILL NJ
913	9	1147 NO 36TH ST	RES	FAIR	occ	KHALIL NAJEH	CAMDEN NJ
913	10	1149 NO 36TH ST	RES	FAIR	occ	AREVALO AGUSTIN	PERTH AMBOY NJ
913	11	1141 NO 36TH ST	RES	FAIR	occ	ROMERO ASSOCIATED INVESTMENTS INC	CAMDEN NJ
913	12	1137 NO 36TH ST	IND	FAIR	VB	ROMERO ASSOCIATED INVESTMENTS INC	CAMDEN NJ
913	13	1123 NO 36TH ST	RES	GOOD	occ	LEWIS YUMA M	CAMDEN NJ
913	14	1121 NO 36TH ST	RES	FAIR	occ	MAZAHREH BASEM	PENNSAUKEN NJ
913	16	1193 NO 36TH ST	RES	FAIR	OCC	RAMOS NOEL JR & DORA ET AL	CAMDEN NJ
913	17	1160 NO 35TH ST	RES	GOOD	OCC	SANTIAGO CARMEN I	CAMDEN NJ
913	18	WS N 36TH 148 N PIERCE	SY	X	OCC	LEWIS YUMA M	CAMDEN NJ
913	22	1174 NO 35TH ST	MUL	FAIR	OCC	CRAMER HILL APTS	SOUTH ORANGE NJ
913	24	1166 NO 35TH ST	VL	X	VL	ROMERO ASSOCIATED INVESTMENTS INC	CAMDEN NJ

BLOCK	Lot	STREET	USE	COND	O/V	OWNER_NAME	OWNER_CITY
913	26	1151 NO 36TH ST	RES	FAIR	occ	PROCTOR DAWN	CHERRY HILL NJ
913	28	1142 NO 35TH ST	RES	GOOD	occ	SANTOS REYNALDO ET UX	CAMDEN NJ
913	29	1136 NO 35TH ST	RES	GOOD	occ	RETIS FELIX BENJAMIN	CAMDEN NJ
913	30	1128 NO 35TH ST	RES	GOOD	occ	SMITH KENNETH J & HARPER DANA F	WILLINGBORO NJ
913	31	1122 NO 35TH ST	RES	FAIR	occ	MENDEZ ANGEL M	CAMDEN NJ
913	34	1129 NO 36TH ST	VL	X	VL	ROMERO ASSOCIATED INVESTMENTS INC	PENNSAUKEN NJ
913	36	1199 NO 36TH ST	RES	POOR	OCC	KHALIL NAJWA	CAMDEN NJ
913	37	1130 NO 35TH ST	RES	FAIR	OCC	SANTOS CARLOS J & WANDA	CAMDEN NJ
913	38	3531 PIERCE AVE	RES	FAIR	occ	RAMIREZ SANDRA I	CAMDEN NJ
913	39	3529 PIERCE AVE	RES	FAIR	occ	BAUERLE J J ET UX	CAMDEN NJ
913	40	3533 PIERCE AVE	RES	FAIR	occ	RODRIGUEZ ELVIN & RODRIGUEZ MADHURI	CHERRY HILL NJ
913	41	1134 NO 35TH ST	RES	GOOD	occ	CAPELLAN IVELISSE	CAMDEN NJ
913	44	NS PIERCE 100 E 35TH ST	SY	X	occ	BAUERLE J J ET UX	CAMDEN NJ
913	50	NS PIERCE 164 E 35TH ST	SY	X	occ	BAUERLE J J ET UX	CAMDEN, N J
914	1	SE 27TH & POLK AVE	SY	X	occ	MOHAMEN KHAN & EDWARDS WALTER J	RICHMOND HILL NY
914	2	1214 NO 27TH ST	RES	FAIR	occ	SUERO CARMEN	CAMDEN NJ
914	3	1208 NO 27TH ST	RES	POOR	occ	REYES CANDIDA	CAMDEN NJ
914	4	1200 NO 27TH ST	VL	X	VL	PICTURE PERFECT LAWNS INC	CAMDEN NJ
914	5	2716 POLK AVE	VL	X	VL	CAMDEN REDEVELOPMENT AGENCY	CAMDEN NJ
914	6	2732 POLK AVE	RES	FAIR	occ	TORRES JOSE E	CAMDEN NJ
914	7	SS POLK 320 E OF 27TH ST	SY	X	occ	TORRES JOSE E	CAMDEN NJ
914	8	2736 POLK AVE	RES	FAIR	OCC	REYES MELISSA	CAMDEN NJ
914	9	2738 POLK AVE	RES	FAIR	occ	FIGUEROA JOSUE & MICHELLE G	CAMDEN NJ
914	10	2740 POLK AVE	RES	FAIR	OCC	MOLINA BASILIO & ELBA	CAMDEN NJ
914	11	2742 POLK AVE	RES	FAIR	OCC	REYES MELISSA	CAMDEN NJ
914	13	2711 TYLER AVE	RES	GOOD	OCC	WALKE TYRONE	CAMDEN NJ
914	14	NS TYLER 140 E OF 27TH ST	SY	X	OCC	WALKE TYRONE & MARY A	CAMDEN NJ

BLOCK	Lot	STREET	USE	COND	O/V	OWNER_NAME	OWNER_CITY
914	15	2719 TYLER AVE	RES	FAIR	occ	CORBITT SHANNON	CAMDEN NJ
914	16	2721 TYLER AVE	RES	FAIR	occ	SECY OF HUD	CAMDEN NJ
914	19	2727 TYLER AVE	RES	FAIR	occ	ALVAREZ DOMINGA SORIANO	CAMDEN NJ
914	20	2731 TYLER AVENUE	RES	GOOD	occ	ADRIENNE LEGGETT	CAMDEN NJ
914	21	2731 TYLER AVENUE	RES	GOOD	occ	ADRIENNE LEGGETT	CAMDEN NJ
914	23	2739 TYLER AVENUE	RES	GOOD	occ	SMITH MARY	
914	44	SS POLK 280 E OF 27TH ST	VL	X	VL	MOSBY JOHN & LINDA	CAMDEN NJ
914	46	2714 POLK AVE	RES	FAIR	occ	LABOY GLADYS	CAMDEN NJ
914	47	1227 NO 28TH ST	RES	FAIR	occ	TROCHE JOSE S SR	CAMDEN NJ
914	48	1225 NO 28TH ST	VL	X	VL	CITY OF CAMDEN	CAMDEN NJ
914	49	1223 NO 28TH ST	VL	X	VL	CITY OF CAMDEN	CAMDEN NJ
914	50	1221 NO 28TH ST	RES	POOR	VB	NOLAN JOHN J	CAMDEN NJ
914	51	1219 NO 28TH ST	RES	POOR	VB	RIVERA SANTOS L	JERSEY CITY NJ
914	52	1217 NO 28TH ST	VL	X	VL	CITY OF CAMDEN	CAMDEN NJ
914	53	1215 NO 28TH ST	SY	x	OCC	FEDERAL NATIONAL MORTGAGE ASSOC	CAMDEN NJ
914	54	2739 TYLER AVENUE	RES	GOOD	OCC	SMITH MARY	
914	55	2743 TYLER AVENUE	RES	GOOD	occ	LYDIA L. WHARTON	CAMDEN NJ
914	56	2743 TYLER AVENUE	RES	GOOD	OCC	LYDIA L. WHARTON	CAMDEN NJ
914	57	2744 TYLER AVENUE	RES	GOOD	OCC	LYDIA L. WHARTON	CAMDEN NJ
914	58	2745 TYLER AVENUE	RES	GOOD	occ	LYDIA L. WHARTON	CAMDEN NJ
914	59	2746 TYLER AVENUE	RES	GOOD	occ	LYDIA L. WHARTON	CAMDEN NJ
914	60	2747 TYLER AVENUE	RES	GOOD	OCC	LYDIA L. WHARTON	CAMDEN NJ
914	61	2748 TYLER AVENUE	RES	GOOD	OCC	LYDIA L. WHARTON	CAMDEN NJ
914	63	ES NO 27TH 20 N TYLER AVE	VL	X	VL	PETERSON MARIE	CAMDEN NJ
914	67	SS POLK 100 E 27TH ST	VL	X	VL	SUERO CARMEN	CAMDEN NJ
914	68	2718 POLK AVE	VL	X	VL	CAMDEN REDEVELOPMENT AGENCY	CAMDEN NJ
914	70	2725 TYLER AVE	RES	GOOD	OCC	CCCOEO INC	CAMDEN NJ

BLOCK	Lot	STREET	USE	COND	O/V	OWNER_NAME	OWNER_CITY
914	71	2729 TYLER AVE	RES	GOOD	occ	LEGGETT ADRIENNE	CAMDEN NJ
914	72	2733 TYLER AVE	RES	GOOD	occ	MARTINEZ JOSE & PRISCILLA	CAMDEN NJ
914	73	2737 TYLER AVE	RES	GOOD	occ	SMITH MARIE	CAMDEN NJ
914	74	2739 TYLER AVE	RES	GOOD	occ	WHARTON LYDIA	CAMDEN NJ
915	25	SE 27TH & TYLER AVE	VL	X	VL	ECKMAN NORMAN JR	CAMDEN NJ
915	26	1166 NO 27TH ST	RES	GOOD	occ	MENDEZ MABEL	CAMDEN NJ
915	27	ES NO 27TH 80 NO PIERCE	VL	X	VL	MENDEZ MABEL	CAMDEN NJ
915	28	SS TYLER 100 E 27TH ST	SY	X	OCC	CINTRON ROSE	CAMDEN NJ
915	29	2714 TYLER AVE	RES	FAIR	occ	THOMPSON-PERRY CHARAE	CAMDEN NJ
915	30	2716 TYLER AVE	RES	FAIR	occ	ROBINSON JESSICA J	CAMDEN NJ
915	31	2718 TYLER AVE	RES	FAIR	OCC	ST JOHN VINCENT	CAMDEN NJ
915	32	2726 TYLER AVE	RES	GOOD	OCC	LLOYD KEITH AKA PRATT	CAMDEN NJ
915	34	2732 TYLER AVE	RES	FAIR	occ	JENKINS JR LONELL	HILLSBOROUGH NJ
915	35	2734 TYLER AVE	RES	FAIR	OCC	JENKINS JR LONELL	HILLSBOROUGH NJ
915	39	2727 PIERCE AVE	RES	FAIR	OCC	MADDRED PERCY L JR & BIANCHE L	CAMDEN NJ
915	42	2711 PIERCE AVE	RES	POOR	OCC	ZAYAS MIGUEL A	CAMDEN NJ
915	43	2721 PIERCE AVE	RES	FAIR	occ	DINGLE GARLAND ET UX	CAMDEN NJ
915	44	2736 TYLER AVE	RES	GOOD	OCC	MCNEIL FLORENCE	CAMDEN NJ
915	45	2738 TYLER AVE	RES	GOOD	OCC	BAKER DEBORAH	CAMDEN NJ
915	46	2740 TYLER AVE	RES	GOOD	occ	VERA ROBERT	CAMDEN NJ
915	47	2739 PIERCE AVE	RES	GOOD	occ	DIXON ELVIRA	CAMDEN NJ
915	48	2737 PIERCE AVE	RES	GOOD	OCC	STREATER LORRAINE	CAMDEN NJ
915	49	2733 PIERCE AVE	RES	GOOD	OCC	DAVIS RASHITA	CAMDEN NJ
915	50	2729 PIERCE AVE	RES	GOOD	occ	ARACENA FRANCISCO & NANCY	CAMDEN NJ
915	64	ES NO 27TH 20 NO PIERCE	VL	X	VL	LICHTWARK, J G H ET UX	CAMDEN NJ
915	65	ES NO 27TH 40 NO PIERCE	VL	X	VL	ECKMAN NORMAN JR	CAMDEN NJ
915	66	2723 PIERCE AVE	SY	X	OCC	NEGRETE-JUAREZ JOSE VENTURA	CAMDEN NJ

BLOCK	Lot	STREET	USE	COND	O/V	OWNER_NAME	OWNER_CITY
915	69	2715 PIERCE AVE	RES	FAIR	occ	ZAYAS HECTOR L JR ET AL	CAMDEN NJ
915	70	NE 27TH & PIERCE AVE	VL	X	VL	LICHTWARK, J G H ET UX	CAMDEN NJ
916	2	1118 NO 27TH ST	RES	FAIR	occ	LUCIANO ROSA	CAMDEN NJ
916	5	SS PIERCE 140 E 27TH ST	SY	X	occ	NUNEZ CARMEN	CAMDEN NJ
916	6	2720 PIERCE AVE	VL	X	VL	WOOD DOROTHY	CAMDEN NJ
916	7	2732 PIERCE AVE	RES	FAIR	occ	SIMMONS CAROLYN J	CAMDEN NJ
916	8	2742 PIERCE AVE	RES	FAIR	OCC	BURGOS ANGEL LUIS	CAMDEN NJ
916	9	2744 PIERCE AVE	RES	FAIR	occ	SANDOVAL WALTER	CAMDEN NJ
916	10	NS WAYNE 180 E 27TH ST	VL	X	VL	CITY OF CAMDEN	CAMDEN NJ
916	11	2731 WAYNE AVE	RES	FAIR	occ	MENDEZ MIGUEL A	CAMDEN NJ
916	12	NS WAYNE 340 E 27TH ST	VL	X	VL	M&S MACHINE CO	CAMDEN NJ
916	13	2741 WAYNE AVE	RES	FAIR	occ	VELEZ LUCIA & RAMOS ANGEL L	CAMDEN NJ
916	14	2743 WAYNE AVE	RES	FAIR	occ	ABREU PEDRO A & NIEVES CARMEN L	CAMDEN NJ
916	44	2708 PIERCE AVE	RES	POOR	VB	LIBERTY REAL HOLDINGS LLC	FARMINGDALE NJ
916	45	1124 NO 27TH ST	RES	FAIR	OCC	WALTER JOSEPH & ET UX	CAMDEN NJ
916	47	2710 PIERCE AVE	RES	FAIR	occ	NUNEZ CARMEN	CAMDEN NJ
916	48	SS PIERCE 240 E 27TH ST	VL	X	VL	MC CRAY MARSHALL ET UX	CAMDEN NJ
916	49	2736 PIERCE AVE	RES	POOR	VB	GEHRET M D JR ET AL	CAMDEN NJ
916	50	1104 NO 27TH ST	RES	FAIR	OCC	NUNEZ LLC	CHERRY HILL NJ
916	51	1102 NO 27TH ST	RES	POOR	occ	RENTZ KENNETH L & LISA A	NEWTOWN PA
916	52	1100 NO 27TH ST	RES	FAIR	occ	WHITE ANGELA	TEANECK NJ
916	53	1112 NO 27TH ST	RES	FAIR	OCC	RIVERA HERIBERTO & ZORCA	CAMDEN NJ
916	54	1106 NO 27TH ST	RES	FAIR	OCC	ROMAN JOHANNA SANCHEZ	CAMDEN NJ
916	55	1109 NO 28TH ST	RES	FAIR	occ	CONCEPCION JOSE A & VAZQUEZ BARBARA	CAMDEN NJ
916	56	2714 PIERCE AVE	RES	POOR	occ	MARRERO DAVID	CAMDEN NJ
916	59	2734 PIERCE AVE	RES	POOR	VB	DANIELS SQUIRE W	CAMDEN NJ
916	60	2730 PIERCE AVE	RES	FAIR	occ	CRESPO KETSY J	CAMDEN NJ

BLOCK	Lot	STREET	USE	COND	O/V	OWNER_NAME	OWNER_CITY
916	62	2711 WAYNE AVE	VL	X	VL	SELVERSTRY JOSE	CAMDEN NJ
916	64	NS WAYNE 140 E 27TH ST	VL	X	VL	MARRERO DAVID	CAMDEN NJ
916	67	1107 NO 28TH ST	SY	X	occ	GOMEZ FREDDY	PENNSAUKEN NJ
917	42	2804 TYLER AVE	VL	X	VL	KEVIN RICHARDSON	PHILADELPHIA PA
917	43	2810 TYLER AVE	RES	FAIR	occ	BUTTS EDWARD & JOYCE	CAMDEN NJ
917	44	2814 TYLER AVE	RES	FAIR	occ	MARTIN CINDY & FINNEY FOREST	CAMDEN NJ
917	45	2816 TYLER AVE	RES	POOR	occ	SANCHEZ CARMEN & SANCHEZ LUIS	CAMDEN NJ
917	46	SS TYLER 140 E 28TH ST	SY	X	occ	SANCHEZ CARMEN & SANCHEZ LUIS	CAMDEN NJ
917	47	2822 TYLER AVE	RES	FAIR	occ	CARABALLO MARITZA & MARTINEZ JOSE A	CAMDEN NJ
917	48	2824 TYLER AVE	RES	FAIR	occ	RIVERA MAYRA	CAMDEN NJ
917	49	2828 TYLER AVE	RES	FAIR	occ	GIDEON JUANITA	CAMDEN NJ
917	50	SS TYLER 220 E 28TH ST	SY	X	occ	GIDEON JUANITA	CAMDEN NJ
917	53	2840 TYLER AVE	RES	POOR	occ	GARRISON W ET UX	CAMDEN NJ
917	56	2846 TYLER AVE	RES	FAIR	occ	HAMANN MARC	PENNSAUKEN NJ
917	58	SS TYLER 380 E 28TH ST	VL	X	VL	HAMANN MARC	PENNSAUKEN NJ
917	59	2850 TYLER AVE	VL	X	VL	CAMDEN REDEVELOPMENT AGENCY	CAMDEN NJ
917	60	2852 TYLER AVE	VL	X	VL	CAMDEN REDEVELOPMENT AGENCY	CAMDEN NJ
917	61	2854 TYLER AVE	VL	X	VL	CAMDEN REDEVELOPMENT AGENCY	CAMDEN NJ
917	62	2856 TYLER AVE	VL	X	VL	CAMDEN REDEVELOPMENT AGENCY	CAMDEN NJ
917	63	2805 PIERCE AVE	RES	POOR	occ	CEDENO RAFAEL & KYONG CHA	YONKERS NY
917	64	2807 PIERCE AVE	SY	X	occ	MARTINEZ FELIX	PENNSAUKEN NJ
917	65	2809 PIERCE AVE	RES	FAIR	OCC	MARTINEZ FELIX	PENNSAUKEN NJ
917	66	2811 PIERCE AVE	RES	FAIR	occ	DAVIS MARY ANN	CAMDEN NJ
917	67	2815 PIERCE AVE	RES	FAIR	occ	PARIS GUADALUPE	CAMDEN NJ
917	69	NS PIERCE 160 E 28TH ST	VL	Х	VL	PARIS GUADALUPE	CAMDEN NJ
917	70	NS PIERCE 180 E 28TH ST	VL	X	VL	PARIS GUADALUPE	CAMDEN NJ
917	71	NS PIERCE 200 E 28TH ST	VL	X	VL	PARIS GUADALUPE	CAMDEN NJ

BLOCK	Lot	STREET	USE	COND	O/V	OWNER_NAME	OWNER_CITY
917	72	NS PIERCE 220 E 28TH ST	VL	X	VL	PARIS GUADALUPE	CAMDEN NJ
917	73	2831 PIERCE AVE	RES	GOOD	occ	RODRIGUEZ JUAN	PENNSAUKEN NJ
917	75	2835 PIERCE AVE	RES	GOOD	occ	PETTHYNG JORGE L & MARCIA	CAMDEN NJ
917	78	2843 PIERCE AVE	RES	GOOD	occ	REYES JOSE C & MEDINA NOEMI	CAMDEN NJ
917	83	NS PIERCE 440 E 28TH ST	VL	X	VL	CITY OF CAMDEN	CAMDEN NJ
917	84	NW PIERCE & 29TH ST	VL	X	VL	CITY OF CAMDEN	CAMDEN NJ
917	91	2812 TYLER AVE	RES	FAIR	OCC	MARTIN NORMA L	CAMDEN NJ
917	92	2826 TYLER AVE	RES	FAIR	OCC	CHEVERE ARACELIS	CAMDEN NJ
918	1	1112 NO 28TH ST	RES	POOR	OCC	PEREZ JUANA & MEJIA CELESTINO	CAMDEN NJ
918	2	1114 NO 28TH ST	RES	FAIR	OCC	GARCIA LILLIAN	CAMDEN NJ
918	3	1116 NO 28TH ST	RES	POOR	VB	OR KEREN	CAMDEN NJ
918	5	2816 PIERCE AVE	RES	FAIR	occ	MCCRAY KIMBERLY A	CAMDEN NJ
918	6	2818 PIERCE AVE	RES	FAIR	occ	MARSHALL LOIS E	CAMDEN NJ
918	7	2822 PIERCE AVE	RES	FAIR	OCC	CARABALLO JOSE M	PERTH AMBOY NJ
918	8	2824 PIERCE AVE	RES	FAIR	occ	RIVERA LISA	CAMDEN NJ
918	9	2826 PIERCE AVE	RES	FAIR	occ	BRUCE D ET UX	CAMDEN NJ
918	10	2828 PIERCE AVE	RES	FAIR	occ	HERNANDEZ JOSE R	CAMDEN NJ
918	11	2832 PIERCE AVE	RES	FAIR	occ	RIEBEL J C ET UX	CAMDEN NJ
918	12	2834 PIERCE AVE	RES	FAIR	occ	MITCHELL ALBERT II	CAMDEN NJ
918	13	2836 PIERCE AVE	RES	FAIR	occ	VIDAL LEONARDO & VIDAL MARGARITA	CAMDEN NJ
918	14	2838 PIERCE AVE	RES	FAIR	OCC	SMITH KEITH L	CAMDEN NJ
918	15	2842 PIERCE AVE	RES	FAIR	occ	BORRELL MARIA	CAMDEN NJ
918	16	2844 PIERCE AVE	RES	POOR	OCC	WATKINS KEVIN C & CARLA M	CAMDEN NJ
918	17	2846 PIERCE AVE	RES	FAIR	OCC	FORTUNA SIMON A	CAMDEN NJ
918	18	2848 PIERCE AVE	RES	FAIR	OCC	WILLIAMSON E ET UX	CAMDEN NJ
918	19	2850 PIERCE AVE	RES	FAIR	OCC	PITRE EDWIN	CAMDEN NJ
918	20	2854 PIERCE AVE	RES	FAIR	OCC	ROBLES BLADIMIL	CAMDEN NJ

BLOCK	Lot	STREET	USE	COND	O/V	OWNER_NAME	OWNER_CITY
918	21	2856 PIERCE AVE	RES	FAIR	OCC	BURDIE EMILIA	CAMDEN NJ
918	22	2858 PIERCE AVE	RES	FAIR	occ	WILLIAMS GLENN A ET UX	CAMDEN NJ
918	23	2801 WAYNE AVE	RES	FAIR	occ	AHMED IQBAL & SALINAS MARIE A	MT LAUREL NJ
918	24	2803 WAYNE AVE	RES	GOOD	occ	HORACIO EDWARD JOSEPH & JANETTE	CAMDEN NJ
918	26	2805 WAYNE AVE	RES	GOOD	occ	CRUZ LUIS & JUANITA	CAMDEN NJ
918	29	2817 WAYNE AVE	RES	GOOD	occ	ALPHEAUS JANNAI D ET UX	CAMDEN NJ
918	30	2819 WAYNE AVE	RES	GOOD	OCC	URENA FRANKLIN & CORNIEL ROSA	CAMDEN NJ
918	31	2821 WAYNE AVE	RES	GOOD	OCC	ORTIZ R ET UX	CAMDEN NJ
918	32	2825 WAYNE AVE	RES	GOOD	OCC	ABREU LUZ ESTHER	CAMDEN NJ
918	33	2827 WAYNE AVE	RES	FAIR	OCC	MARTINEZ JEROME D	CAMDEN NJ
918	34	2831 WAYNE AVE	RES	GOOD	occ	BROWN RICHARD T ET UX	CAMDEN NJ
918	35	2833 WAYNE AVE	RES	GOOD	occ	DEUTSCHE BANK NATIONAL TRUST COMPAN	SIMI VALLEY CA
918	36	2835 WAYNE AVE	RES	FAIR	occ	SMITH C JR & LINDSEY R M	CAMDEN NJ
918	37	2837 WAYNE AVE	RES	FAIR	OCC	ORTIZ JENNIFER & CRUZ DAVID	CAMDEN NJ
918	38	2839 WAYNE AVE	RES	GOOD	occ	WIMLEY EDWARD W	CAMDEN NJ
918	39	2841 WAYNE AVE	RES	GOOD	occ	ROSADO FERSIDO	PENNSUAKEN NJ
918	40	2845 WAYNE AVE	RES	GOOD	OCC	ROSADO RAFAEL B	PENNSAUKEN NJ
918	41	2847 WAYNE AVE	RES	GOOD	OCC	MONTAGUE CURTIS ET UX	MAYS LANDINGS NJ
918	42	2849 WAYNE AVE	RES	GOOD	OCC	HILL MARGARET E	CAMDEN NJ
918	43	2851 WAYNE AVE	RES	FAIR	OCC	LEONARDO JOSE M	CAMDEN NJ
918	95	SE 28TH & PIERCE AVE	SY	X	occ	GREELEY HOWARD ET UX	CAMDEN NJ
918	96	1118 NO 28TH ST	RES	FAIR	OCC	RIVERA CARMEN	CAMDEN NJ
918	97	1110 NO 28TH ST	RES	FAIR	OCC	ZIZAK JOHN B	OAKLYN NJ
918	99	2820 PIERCE AVE	RES	FAIR	OCC	RIVERA HELEN	CAMDEN NJ
918	100	2830 PIERCE AVE	RES	FAIR	OCC	ALBARRAN NOEL	CAMDEN NJ
918	101	2840 PIERCE AVE	RES	FAIR	OCC	BENSON KENNETH D	PENNSAUKEN NJ
918	102	2852 PIERCE AVE	RES	FAIR	OCC	REYES EFRAIN JR	CAMDEN NJ

BLOCK	Lot	STREET	USE	COND	O/V	OWNER_NAME	OWNER_CITY
918	103	2823 WAYNE AVE	RES	GOOD	occ	MCCULLOUGH WILLIE & LORETTA	CAMDEN NJ
919	47	1068 NO 28TH ST	RES	GOOD	occ	MAYCHAK J ET UX	CAMDEN NJ
919	48	1066 NO 28TH ST	RES	GOOD	occ	GAMBLE LOUIS	BROOKLYN NY
919	49	1064 NO 28TH ST	RES	GOOD	occ	JAMES TEREENA	DES MOINES IA
919	50	1062 NO 28TH ST	RES	FAIR	occ	SOTO AIDA I & CARDONA WILFREDO	CAMDEN NJ
919	53	2816 WAYNE AVE	RES	FAIR	occ	ABREU ZENON	BROOKLYN NY
919	54	2818 WAYNE AVE	RES	FAIR	OCC	WUNSCH MARGUERITE ET VIR	CAMDEN NJ
919	55	2820 WAYNE AVE	RES	POOR	OCC	LE MARGUERITE ELLEN	CAMDEN NJ
919	56	2822 WAYNE AVE	RES	GOOD	occ	ROSADO JOSE LUIS	CAMDEN NJ
919	57	2824 WAYNE AVE	RES	GOOD	occ	VALDEZ CRISTINO	CAMDEN NJ
919	58	2826 WAYNE AVE	RES	GOOD	occ	RUBERTE RUTH GONZALEZ	CAMDEN NJ
919	59	2830 WAYNE AVE	RES	GOOD	occ	RECKARD WINSTON & DELSAIDA	CAMDEN NJ
919	60	2832 WAYNE AVE	RES	FAIR	occ	JIMENEZ JUAN DEJESUS	CAMDEN NJ
919	61	2834 WAYNE AVE	RES	GOOD	occ	PARKER KIMBERLY & PARKER CAROLYN L	CAMDEN NJ
919	62	2836 WAYNE AVE	RES	GOOD	occ	LORA FRANCISCO	CAMDEN NJ
919	63	2840 WAYNE AVE	RES	GOOD	occ	BERKMAN MICHAEL R	CAMDEN NJ
919	64	2842 WAYNE AVE	RES	GOOD	occ	JEREZ FANTINO A	CAMDEN NJ
919	65	2844 WAYNE AVE	RES	GOOD	occ	CARTER HENRIETTA & LEE EMMA	CAMDEN NJ
919	66	2846 WAYNE AVE	RES	GOOD	occ	MILLER MINNIE M	CAMDEN NJ
919	67	2848 WAYNE AVE	RES	GOOD	occ	BROWN ANNETTE	CAMDEN NJ
919	68	2850 WAYNE AVE	RES	GOOD	occ	RODRIGUEZ JOSELYN	CAMDEN NJ
919	71	1058 NO 28TH ST	RES	GOOD	occ	LAJARA JESUS MARIA & ARACENA ROSA	CAMDEN NJ
919	72	1056 NO 28TH ST	RES	GOOD	OCC	ROBINSON ANGEL	CAMDEN NJ
919	73	1054 NO 28TH ST	RES	GOOD	OCC	WHITING LYNAIRE	WILLINGBORO NJ
919	74	1052 NO 28TH ST	RES	GOOD	occ	BONILLA MARY ANN	CAMDEN NJ
919	77	2817 LINCOLN AVE	RES	GOOD	OCC	DONA CLAUDIA L	CAMDEN NJ
919	78	2819 LINCOLN AVE	RES	GOOD	occ	AMEZQUITA FRANCISCO A & MARIA O	CAMDEN NJ

BLOCK	Lot	STREET	USE	COND	O/V	OWNER_NAME	OWNER_CITY
919	79 2821 LII	NCOLN AVE	RES	GOOD	occ	TORRES CARMEN	CAMDEN NJ
919	80 2823 LII	NCOLN AVE	RES	FAIR	occ	ROSADO JOSE MANUEL	PENNSAUKEN NJ
919	81 2825 LII	NCOLN AVE	RES	GOOD	occ	TYLER SHELLEY D	CAMDEN NJ
919	82 2827 LII	NCOLN AVE	RES	FAIR	OCC	MARQUEZ OLGA	CAMDEN NJ
919	83 2831 LII	NCOLN AVE	RES	GOOD	occ	VEGA HILDA IRIS	SOMERDALE NJ
919	84 2833 LII	NCOLN AVE	RES	GOOD	occ	SANTIAGO JOSE J & BINITA VASQUEZ	CAMDEN NJ
919	85 2835 LII	NCOLN AVE	RES	GOOD	OCC	ROSADO ANTONIO	CAMDEN NJ
919	86 2837 LII	NCOLN AVE	RES	GOOD	OCC	COPES B	CAMDEN NJ
919	87 2841 LII	NCOLN AVE	RES	GOOD	occ	BARFIELD BERNARD O	CAMDEN NJ
919	88 2843 LII	NCOLN AVE	RES	GOOD	occ	GUILLEN PEDRO C	CAMDEN NJ
919	89 2845 LII	NCOLN AVE	RES	FAIR	occ	JEREZ FANTINO A	CAMDEN NJ
919	90 2847 LII	NCOLN AVE	RES	FAIR	occ	RIVERA DOUGLAS G	CAMDEN NJ
919	91 2849 LII	NCOLN AVE	RES	FAIR	occ	RODRIGUEZ EMILY SHERRIE	CAMDEN NJ
919	92 2851 LII	NCOLN AVE	RES	FAIR	occ	RODRIGUEZ ANITA & BAEZ LUIS	CAMDEN NJ
920	1 SE REE	VES & PIERCE AVE	PARK	X	occ	CAMDEN COUNTY PARK COMMISSION	CAMDEN NJ
920	17 ES REE	VES 280 N RIVER AVE	VL	X	VL	MUDRAK JOHN I JR	PILESGROVE NJ
920	18 ES REE	EVES 260 N RIVER AVE	VL	X	VL	MUDRAK JOHN I JR	PILESGROVE NJ
920	19 1032 RE	EEVES AVE	RES	FAIR	occ	PRADO MONICA	CAMDEN NJ
920	20 1030 RE	EEVES AVE	RES	FAIR	occ	LUCIANI WILLIAM G & LUCIANI LISA	CAMDEN NJ
920	21 1028 RE	EEVES AVE	RES	FAIR	occ	FORTUNA MARIDANIA	CAMDEN NJ
920	22 1026 RE	EEVES AVE	RES	FAIR	occ	LEBRON TITO M SR	CAMDEN NJ
920	24 1020 RE	EEVES AVE	RES	FAIR	occ	COLON ISRAEL	DALLAS TX
920		EEVES AVE		FAIR	occ	SHAW R B ET UX	CAMDEN NJ
920	26 ES REE	VES 100 N RIVER AVE		X	occ	SHAW R B ET UX	CAMDEN NJ
920	42 WS N 3	0TH 280 N RIVER AVE	VL	X	VL	CAMDEN COUNTY PARK COMMISSION	CAMDEN NJ
920	43 WS N 3	0TH 260 N RIVER AVE	VL	X	VL	CAMDEN COUNTY PARK COMMISSION	CAMDEN NJ
920	44 WS N 3	0TH 240 N RIVER AVE	VL	X	VL	CAMDEN COUNTY PARK COMMISSION	CAMDEN NJ

BLOCK	Lot	STREET	USE	COND	O/V	OWNER_NAME	OWNER_CITY
920	45	WS N 30TH 220 N RIVER AVE	VL	X	VL	CAMDEN COUNTY PARK COMMISSION	CAMDEN NJ
920	46	WS N 30TH 200 N RIVER AVE	VL	X	VL	CAMDEN COUNTY PARK COMMISSION	CAMDEN NJ
920	47	WS N 30TH 180 N RIVER AVE	VL	X	VL	CAMDEN COUNTY PARK COMMISSION	CAMDEN NJ
920	50	WS N 30TH 100 N RIVER AVE	VL	X	VL	HINNERSHIETZ GEORGE	CAMDEN NJ
920	51	2953 RIVER AVE	INST	FAIR	occ	MARTINEZ ENIDZA ET ALS	CAMDEN NJ
920	56	2971 RIVER AVE	IND	FAIR	occ	CINTRON NELSON & DIANILDA	CAMDEN NJ
920	94	1015 NO 30TH ST	VL	X	VL	FARHAT MOHAMMAD D	CAMDEN NJ
920	95	1013 NO 30TH ST	VL	X	VL	HINNERSHIETZ GEORGE	CAMDEN NJ
920	102	1024 REEVES AVE	RES	FAIR	occ	SANCHEZ MARILYN	CAMDEN NJ
921	57	SE 30TH & PIERCE AVE	VL	X	VL	AUSBY, WILLIAM ET UX	PENNSAUKEN NJ
921	60	ES N 30TH 500 N RIVER AVE	VL	X	VL	AUSBY, WILLIAM ET UX	PENNSAUKEN NJ
921	62	ES N 30TH 468 N RIVER AVE	VL	X	VL	CITY OF CAMDEN	CAMDEN NJ
921	64	ES N 30TH 436 N RIVER AVE	VL	X	VL	GOMEZ NERYS A	CAMDEN NJ
921	66	ES N 30TH 388 N RIVER AVE	VL	X	VL	MASSA ENRIQUE & BERTA	CAMDEN NJ
921	69	ES N 30TH 340 N RIVER AVE	VL	X	VL	SECY OF HUD	HATBORO PA
921	70	ES N 30TH 320 N RIVER AVE	VL	X	VL	CITY OF CAMDEN	CAMDEN NJ
921	71	1030 NO 30TH ST	RES	FAIR	occ	VALENTIN VIRJINIA & MORA MISAEL	CAMDEN NJ
921	72	1028 NO 30TH ST	SY	X	OCC	VALENTIN VIRJINIA & MORA MISAEL	CAMDEN NJ
921	74	1016 NO 30TH ST	VL	X	VL	A J F COMPANY	CAMDEN NJ
921	75	1059 LOIS AVE	RES	FAIR	occ	LONGTIN FLORENCE	WILLIAMSTOWN NJ
921	76	1051 LOIS AVE	RES	FAIR	occ	LINARES EDGARDO & ROSA	CAMDEN NJ
921	78	1049 LOIS AVE	RES	GOOD	OCC	GOMEZ NERYS A	CAMDEN NJ
921	79	1045 LOIS AVE	RES	FAIR	OCC	MASSA ENRUQUE & BERTA	CAMDEN NJ
921	81	1041 LOIS AVE	RES	FAIR	occ	CONCEPCION MARIA C	BLACKWOOD NJ
921	83	1039 LOIS AVE	RES	GOOD	OCC	CUEVAS HERMINIA & MALDONADO LUISA	CAMDEN NJ
921	84	1035 LOIS AVE	RES	FAIR	OCC	SAPP MARY L	NEWARK DE
921	85	1033 LOIS AVE	RES	FAIR	OCC	DEGRO LUIS A	CAMDEN NJ

BLOCK	Lot	STREET	USE	COND	O/V	OWNER_NAME	OWNER_CITY
921	87	1029 LOIS AVE	RES	FAIR	occ	KING LOUIS E ET AL	CAMDEN NJ
921	88	1027 LOIS AVE	RES	FAIR	occ	CONCEPCION MARCOS A	CAMDEN NJ
921	89	1021 LOIS AVE	VL	X	VL	NIEVES WILLIAM	CAMDEN NJ
921	91	3001 RIVER AVE	COM	POOR	VB	ROCCO LOUIS	CAMDEN NJ
921	93	3015 RIVER AVE	RES	FAIR	occ	RIVERA EDNA M & COSME ANGEL L	CAMDEN NJ
921	96	WS LOIS 140 N RIVER AVE	SY	X	occ	COLEMAN JAMES	CAMDEN NJ
921	97	1009 LOIS AVE	RES	GOOD	OCC	BAGBY SCOTT	SICKLERVILLE NJ
921	98	1053 LOIS AVE	RES	GOOD	occ	AQUINO VICTOR	CAMDEN NJ
921	100	3005 RIVER AVE	VL	X	VL	AJFCO	CAMDEN NJ
922	2	1058 LOIS AVE	MUL	FAIR	occ	CRAMER HILL APTS	SOUTH ORANGE NJ
922	5	1052 LOIS AVE	RES	FAIR	occ	ALIX ELVIS & TIRADO ULISA	CAMDEN NJ
922	7	ES LOIS 460 N RIVER AVE	SY	X	occ	ALIX ELVIS & TIRADO ULISA	CAMDEN NJ
922	8	ES LOIS 440 N RIVER AVE	SY	X	occ	ALIX ELVIS & TIRADO ULISA	CAMDEN NJ
922	9	1044 LOIS AVE	RES	FAIR	occ	TALAVERA YOLANDA & RIVERA MELINDA	CAMDEN NJ
922	12	1038 LOIS AVE	RES	GOOD	occ	CAVALIE CARLOS F & MARIA A	CAMDEN NJ
922	14	ES LOIS 320 N RIVER AVE	VL	X	VL	FLEMING FRANK	CAMDEN NJ
922	15	ES LOIS 300 N RIVER AVE	VL	X	VL	FLEMING FRANK	CAMDEN NJ
922	16	1030 LOIS AVE	RES	FAIR	occ	TORRES ALFONSO SR & MOLINA ROSA M	CAMDEN NJ
922	19	1024 LOIS AVE	RES	FAIR	occ	RIVERA JOSE	CAMDEN NJ
922	20	1020 LOIS AVE	RES	FAIR	occ	NIEVES WILLIAM SR	CAMDEN NJ
922	22	ES LOIS 120 N RIVER AVE	SY	X	occ	NIEVES WILLIAM SR	CAMDEN NJ
922	23	ES LOIS 100 N RIVER AVE	SY	X	occ	NIEVES WILLIAM SR	CAMDEN NJ
922	24	1065 NO 31ST ST	MUL	FAIR	OCC	CRAMER HILL APTS	SOUTH ORANGE NJ
922	26	WS N 31ST 540 N RIVER AVE	GDN	X	OCC	THOMPSON FRANCENA ET AL	CAMDEN NJ
922	27	1061 NO 31ST ST	RES	POOR	OCC	THOMPSON FRANCENA ET AL	CAMDEN NJ
922	29	1059 NO 31ST ST	RES	FAIR	OCC	BAYLOR KEVIN L	CAMDEN NJ
922	30	1053 NO 31ST ST	RES	FAIR	occ	STRATTON SARAH L	WILLINGBORO NJ

BLOCK	Lot	STREET	USE	COND	O/V	OWNER_NAME	OWNER_CITY
922	32	1049 NO 31ST ST	RES	FAIR	occ	ESTEVEZ IRIS A	CAMDEN NJ
922	34	1045 NO 31ST ST	MUL	FAIR	occ	CRAMER HILL APTS	SOUTH ORANGE NJ
922	36	1041 NO 31ST ST	RES	FAIR	occ	MEDINA MARCUS & MADELINE	CAMDEN NJ
922	37	1039 NO 31ST ST	RES	FAIR	occ	FLEMING BESSIE	CAMDEN NJ
922	38	1035 NO 31ST ST	RES	FAIR	occ	COHEN SAMUEL P	PENNSAUKEN NJ
922	40	1033 NO 31ST ST	RES	FAIR	occ	TORRES HERIBERTO & CARMEN	CAMDEN NJ
922	41	1029 NO 31ST ST	RES	FAIR	OCC	CUEVAS RONI V	CAMDEN NJ
922	42	1027 NO 31ST ST	RES	FAIR	OCC	CUEVAS RONI	CAMDEN NJ
922	43	1025 NO 31ST ST	RES	FAIR	occ	ACEVEDO JOSE I	CAMDEN NJ
922	44	WS N 31ST 180 N RIVER AVE	SY	X	occ	ACEVEDO JOSE I	CAMDEN NJ
922	46	1013 NO 31ST ST	RES	FAIR	occ	BARTRA RAUL A	CAMDEN NJ
922	50	3061 RIVER AVE	RES	GOOD	occ	FONTANILLAS PATRICIA & HAROLD	CAMDEN NJ
922	51	NS RIVER 25 W 31ST ST	COM	GOOD	occ	BARTRA RAUL A	CAMDEN NJ
922	52	3069 RIVER AVE	COM	GOOD	occ	BARTRA RAUL A	CAMDEN NJ
922	106	3053 RIVER AVE	R/C	FAIR	occ	CRUZ EDUARDO	CAMDEN NJ
922	107	3055 RIVER AVE	RES	FAIR	occ	GARCIA SEVERO	CAMDEN NJ
922	108	3057 RIVER AVE	RES	FAIR	occ	RUGAMA EDGAR	OAKLYN NJ
922	109	3059 RIVER AVE	RES	FAIR	OCC	ROBINSON TERRI L	CAMDEN NJ
923	53	1070 NO 31ST ST	RES	POOR	OCC	BREWER DARLENE	CAMDEN NJ
923	57	1062 NO 31ST ST	RES	FAIR	occ	SERRANO ROSA K	CAMDEN NJ
923	60	1058 NO 31ST ST	RES	FAIR	occ	PEREZ ANTHONY	CAMDEN NJ
923	62	1054 NO 31ST ST	RES	FAIR	OCC	PEREZ CARMEN R	CAMDEN NJ
923	63	1050 NO 31ST ST	RES	FAIR	OCC	RAMIREZ JORGE	CAMDEN NJ
923	67	1038 NO 31ST ST	MUL	FAIR	occ	CRAMER HILL APTS	SOUTH ORANGE NJ
923	70	ES N 31ST 240 N RIVER AVE	SY	X	occ	FERRY J J	CAMDEN NJ
923	71	1030 NO 31ST ST	RES	FAIR	occ	VELOSQUEZ FRANSICA & SILVESTRY JOSE	CAMDEN NJ
923	72	1028 NO 31ST ST	RES	POOR	VB	MAILAHN EDWARD L	CAMDEN NJ

BLOCK	Lot	STREET	USE	COND	O/V	OWNER_NAME	OWNER_CITY
923	74	1022 NO 31ST ST	RES	FAIR	occ	ROCHE FRANQUI	CAMDEN NJ
923	76	ES N 31ST 120 N RIVER AVE	SY	X	occ	SALAS OMAIRA & RUPERTO	CAMDEN NJ
923	77	ES N 31ST 100 N RIVER AVE	SY	X	occ	SALAS OMAIRA & RUPERTO	CAMDEN NJ
923	81	1063 BEIDEMAN AVE	MUL	FAIR	occ	CRAMER HILL APTS	SOUTH ORANGE NJ
923	87	1049 BEIDEMAN AVE	RES	FAIR	occ	ANDUJAR GILBERT SR	ORLANDO FL
923	88	1047 BEIDEMAN AVE	RES	FAIR	occ	ERLINE RENTAL COMMUNITIES LLC	LINDENWOLD NJ
923	89	1045 BEIDEMAN AVE	RES	FAIR	OCC	ACEVEDO JOSE O	CAMDEN NJ
923	90	1043 BEIDEMAN AVE	RES	FAIR	occ	ROSADO MERCEDES	CAMDEN NJ
923	91	1041 BEIDEMAN AVE	RES	FAIR	occ	PENA EMELINDA	CAMDEN NJ
923	92	1039 BEIDEMAN AVE	RES	FAIR	occ	ANDUJAR GILBERT SR	ORLANDO FL
923	93	1037 BEIDEMAN AVE	RES	FAIR	occ	GARCIA JR RAFAEL J	CAMDEN NJ
923	94	1035 BEIDEMAN AVE	RES	FAIR	occ	ALMONTER EUDOCIO	CAMDEN NJ
923	95	1031 BEIDEMAN AVE	RES	FAIR	occ	JIMENEZ XIOMAR	CAMDEN NJ
923	96	1029 BEIDEMAN AVE	RES	FAIR	occ	RODRIGUEZ ELVIN & MADHURI	CAMDEN NJ
923	97	1027 BEIDEMAN AVE	RES	FAIR	occ	ST-JUSTE SONIA	CAMDEN NJ
923	98	1025 BEIDEMAN AVE	RES	FAIR	occ	AYALA ARMANDO	CAMDEN NJ
923	101	1019 BEIDEMAN AVE	MUL	FAIR	occ	CRAMER HILL APTS	SOUTH ORANGE NJ
923	102	3101 RIVER AVE	RES	FAIR	occ	SALAS OMAIRA & RUPERTO	CAMDEN NJ
923	103	3123 RIVER AVE	COM	FAIR	occ	3123-3127 RIVER ROAD ASSOCIATES	MERCHANTVILLE NJ
923	104	3129 RIVER AVE	R/C	FAIR	occ	MARTINEZ JESUS & GOMEZ NERYS ET UX	CAMDEN NJ
923	110	NS RIVER 40 E 31ST ST	VL	X	VL	3123-3127 RIVER ROAD ASSOCIATES	MERCHANTVILLE NJ
923	111	3103 RIVER AVE	RES	FAIR	occ	SALAS OMAIRA & RUPERTO	CAMDEN NJ
923	114	3125-3127 RIVER AVE	R/C	FAIR	occ	3123-3127 RIVER ROAD ASSOCIATES	MERCHANTVILLE NJ
923	116	1033 BEIDEMAN AVE	RES	FAIR	occ	MENDEZ H L	CAMDEN NJ
924	3	1070 BEIDEMAN AVE	MUL	FAIR	OCC	CRAMER HILL APTS	SOUTH ORANGE NJ
924	7	1062 BEIDEMAN AVE	RES	FAIR	OCC	TROCHE JOSE S SR	CAMDEN NJ
924	8	1060 BEIDEMAN AVE	RES	FAIR	occ	FLORES RICARDO	CAMDEN NJ

BLOCK	Lot	STREET	USE	COND	O/V	OWNER_NAME	OWNER_CITY
924	9	1058 BEIDEMAN AVE	RES	FAIR	occ	CRESPO JOHNNY	CAMDEN NJ
924	10	1056 BEIDEMAN AVE	RES	FAIR	occ	REMY MICHEL	ATLANTIC CITY NJ
924	11	1054 BEIDEMAN AVE	RES	FAIR	occ	RUSHWORTH JOHN & EVELYN	PENNSAUKEN NJ
924	12	1052 BEIDEMAN AVE	RES	FAIR	occ	BROWN DELORES A	PENNSAUKEN NJ
924	13	1050 BEIDEMAN AVE	RES	FAIR	occ	MATTEO ROBERT & KAREN	CINNAMINSON NJ
924	14	1048 BEIDEMAN AVE	RES	FAIR	occ	UNDERDUE PAMELA	CAMDEN NJ
924	15	1032 BEIDEMAN AVE	RES	GOOD	OCC	GOMEZ BAUDILIO	CAMDEN NJ
924	20	ES BEIDEMAN 180 N RIVER	VL	X	VL	ESPINAL LLOANNIE	CAMDEN NJ
924	22	1020 BEIDEMAN AVE	RES	FAIR	occ	SERRANO MARIA & RICARDO	CAMDEN NJ
924	24	ES BEIDEMAN 100 N RIVER	SY	X	occ	SERRANO MARIA & RICARDO	CAMDEN NJ
924	25	1063 NO 32ND ST	R/C	POOR	OCC	RODRIGUEZ RAMON	NEW BRUNSWICK NJ
924	26	1061 NO 32ND ST	RES	POOR	OCC	ROMAN GERARDO	CAMDEN NJ
924	27	1059 NO 32ND ST	RES	FAIR	occ	MALDONADO JOSE	CAMDEN NJ
924	28	WS N 32ND 520 N RIVER AVE	SY	X	OCC	MALDONADO JOSE	CAMDEN NJ
924	29	WS N 32ND 500 N RIVER AVE	SY	X	OCC	MALDONADO JOSE	CAMDEN NJ
924	30	WS N 32ND 480 N RIVER AVE	VL	X	VL	MALDONADO JOSE	CAMDEN NJ
924	32	1047 NO 32ND ST	VL	X	VL	CITY OF CAMDEN	CAMDEN NJ
924	33	WS N 32ND 400 N RIVER AVE	VL	X	VL	HEGAZY CORP	NORTH BERGEN NJ
924	35	1041 NO 32ND ST	RES	FAIR	OCC	GONZALEZ GLORIA	CAMDEN NJ
924	36	1039 NO 32ND ST	RES	FAIR	occ	LOPEZ JEFFREY	CAMDEN NJ
924	37	1037 NO 32ND ST	RES	POOR	VB	RUSI ERNESTO	CAMDEN NJ
924	38	1035 NO 32ND ST	RES	POOR	VB	JOHANSEN THOMAS D & TRACY L	CAMDEN NJ
924	39	1033 NO 32ND ST	RES	FAIR	occ	MARTINEZ JEARICIA	CAMDEN NJ
924	40	1031 NO 32ND ST	RES	FAIR	occ	RODRIGUEZ EDWARD R	CAMDEN NJ
924	41	1025 NO 32ND ST	RES	FAIR	OCC	MARTINEZ MAYRA M	CAMDEN NJ
924	42	1023 NO 32ND ST	RES	FAIR	OCC	LEWIS NORMAN & HARRIS TERRI R	CAMDEN NJ
924	43	1021 NO 32ND ST	RES	POOR	OCC	STEVENS DETROY A	CAMDEN NJ

BLOCK	Lot	STREET	USE	COND	O/V	OWNER_NAME	OWNER_CITY
924	44	1019 NO 32ND ST	RES	FAIR	occ	DURAN JOSE R	CAMDEN NJ
924	45	1017 NO 32ND ST	RES	FAIR	occ	ESPINAL LLOANNIE	CAMDEN NJ
924	46	1015 NO 32ND ST	VL	X	VL	DARNAR TUTU	CAMDEN NJ
924	47	1011 NO 32ND ST	RES	FAIR	occ	CARRERO MANUEL	CAMDEN NJ
924	49	NS RIVER 40 W 32ND ST	IND	FAIR	occ	MORALES JOSE	CAMDEN NJ
924	50	3195 RIVER AVE	IND	FAIR	occ	MORALES JOSE	CAMDEN NJ
924	85	1029 NO 32ND ST	RES	POOR	OCC	RODRIGUEZ MARIA L	CAMDEN NJ
924	86	1027 NO 32ND ST	RES	FAIR	OCC	FERNANDEZ LUIS A	CAMDEN NJ
924	100	3153 RIVER AVE	IND	FAIR	occ	MORALES JOSE	CAMDEN NJ
924	102	1046 BEIDEMAN AVE	RES	FAIR	occ	HENRY G E ET UX	CAMDEN NJ
924	103	1044 BEIDEMAN AVE	RES	FAIR	occ	MONROE WALLACE & KAREN	CAMDEN NJ
924	104	1042 BEIDEMAN AVE	RES	FAIR	occ	REYES EVIS	PENNSAUKEN NJ
925	51	1060 NO 32ND ST	RES	FAIR	occ	SERRANA ELBA	PINE HILL NJ
925	52	1058 NO 32ND ST	RES	FAIR	occ	VASQUEZ MIGUEL ANGEL & ELBA ENID	CAMDEN NJ
925	53	1054 NO 32ND ST	MUL	FAIR	occ	CRAMER HILL APTS	SOUTH ORANGE NJ
925	55	1050 NO 32ND ST	RES	FAIR	occ	GARCIA ROBERTO	CAMDEN NJ
925	59	1040 NO 32ND ST	RES	FAIR	occ	COLLINDREZ CARLOS & CABA WENDY	CAMDEN NJ
925	61	1038 NO 32ND ST	RES	POOR	occ	MEJIAS DELIA ET VIR	CAMDEN NJ
925	62	1036 NO 32ND ST	RES	POOR	occ	WORREL MARIE	CAMDEN NJ
925	63	1032 NO 32ND ST	RES	FAIR	occ	RODRIGUEZ DARIO	CAMDEN NJ
925	64	1028 NO 32ND ST	RES	FAIR	occ	NEGRON EDWIN	CAMDEN NJ
925	65	ES N 32ND 240 N RIVER AVE	SY	X	occ	NEGRON EDWIN	CAMDEN NJ
925	66	1024 NO 32ND ST	RES	FAIR	OCC	WHITAKER FLOYD A & REDD BERNESSA	CAMDEN NJ
925	67	ES N 32ND 176 N RIVER AVE	RES	FAIR	OCC	WHITAKER FLOYD A & REDD BERNESSA	CAMDEN NJ
925	69	1067 BERGEN AVE	RES	FAIR	OCC	LINDSAY ARTHUR	BROOKLYN NY
925	70	1053 BERGEN AVE	RES	FAIR	OCC	BUSSIE EDNA	CAMDEN NJ
925	71	1037 BERGEN AVE	RES	FAIR	OCC	UEEVEY RALPH S & NANCY R	CAMDEN NJ

BLOCK	Lot	STREET	USE	COND	O/V	OWNER_NAME	OWNER_CITY
925	73	3201-3203 RIVER AVE	СОМ	FAIR	occ	RODRIGUEZ ANDRES & LUZ	PENNSAUKEN NJ
925	74	NS RIVER 40 E 32ND ST	СОМ	FAIR	occ	SANTANA SALIM & ELIZABETH	CAMDEN NJ
925	75	NS RIVER 60 E 32ND ST	СОМ	FAIR	occ	SANTANA SALIM & ELIZABETH	CAMDEN NJ
925	76	3213-3215 RIVER AVE	СОМ	FAIR	occ	3209-11 RIVER ROAD LLC	PHILADELPHIA PA
925	78	NS RIVER 120 E 32ND ST	СОМ	FAIR	occ	3209-11 RIVER ROAD LLC	WILLINGBORO NJ
925	79	NS RIVER 140 E 32ND ST	СОМ	FAIR	occ	3209-11 RIVER ROAD LLC	WLLINGBORO NJ
925	80	NS RIVER 160 E 32ND ST	СОМ	FAIR	occ	3209-11 RIVER ROAD LLC	PHILADELPHIA PA
925	81	NW RIVER & BERGEN AVE	СОМ	FAIR	occ	3209-11 RIVER ROAD LLC	PHILADELPHIA PA
925	82	1021 BERGEN AVE	RES	FAIR	occ	SALDANA MARIA	CAMDEN NJ
925	83	1017 BERGEN AVE	COM	FAIR	occ	3209-11 RIVER ROAD LLC	PHILADELPHIA PA
925	88	1020 NO 32ND ST	RES	FAIR	occ	THOMPSON VICKI L	CAMDEN NJ
925	89	1018 NO 32ND ST	RES	FAIR	occ	CHALOW LINDA & COHEN RICHARD	CAMDEN NJ
925	90	1016 NO 32ND ST	RES	FAIR	occ	GELDRES CARLOS A	CAMDEN NJ
925	91	1014 NO 32ND ST	RES	FAIR	occ	FLUELLEN RONALD ET UX	CAMDEN NJ
925	92	1012 NO 32ND ST	RES	FAIR	occ	ACEVEDO ELIZABETH	CAMDEN NJ
925	93	1030 NO 32ND ST	RES	POOR	occ	DE LOS SANTOS AIME M	CAMDEN NJ
925	95	1027 BERGEN AVE	RES	FAIR	occ	TORRES RAMON E & LUCIA A	CAMDEN NJ
925	97	ES N 32ND 75 N RIVER AVE	VL	X	VL	SANTANA SALIM & ELIZABETH	CAMDEN NJ
925	98	1033 BERGEN AVE	RES	FAIR	occ	FUENTES NOELIA	CAMDEN NJ
925	99	1031 BERGEN AVE	RES	FAIR	occ	LOPEZ JUAN & TORRES EVELYN	CAMDEN NJ
925	101	1045 BERGEN AVE	RES	POOR	occ	MORALES ABRAHAM	CAMDEN NJ
925	102	WS BERGEN 220 N RIVER AVE	SY	X	occ	TORRES RAMON E & LUCIA A	CAMDEN NJ
925	106	1059 BERGEN AVE	RES	FAIR	occ	SANCHEZ REYES	CAMDEN NJ
925	107	1061 BERGEN AVE	RES	FAIR	occ	ZISA DENNIS J	CAMDEN NJ
925	108	1063 BERGEN AVE	RES	FAIR	occ	ACOSTA RAMON	CINNAMINSON NJ
925	109	1065 BERGEN AVE	RES	FAIR	occ	ORANGE ALMA	CAMDEN NJ
925	110	1069 BERGEN AVE	RES	FAIR	occ	PADUA-LOPEZ EDWIN	CAMDEN NJ

BLOCK	Lot	STREET	USE	COND	O/V	OWNER_NAME	OWNER_CITY
925	111	1071 BERGEN AVE	RES	FAIR	ОСС	DE LOS SANTOS AIME	CAMDEN NJ
925	112	1073 BERGEN AVE	RES	FAIR	occ	ESTEVEZ DORIS ET AL	CAMDEN NJ
925	113	1075 BERGEN AVE	RES	FAIR	occ	GONZALEZ LUCAS	CAMDEN NJ
925	115	1035 BERGEN AVE	RES	FAIR	occ	SANTOS AIME DE LOS	PENNSAUKEN NJ
925	116	1039 BERGEN AVE	RES	FAIR	occ	LOMBARDI ANTHONY	DELAIR NJ
925	117	1041 BERGEN AVE	RES	FAIR	occ	SMITH HILDA ET AL	CAMDEN NJ
925	118	1043 BERGEN AVE	RES	FAIR	OCC	DEL VALLE JOSE ET UX	CAMDEN NJ
925	119	1047 BERGEN AVE	RES	FAIR	OCC	BERGEN STREET PARTNERS	CAMDEN NJ
926	1	1056 BERGEN AVE	RES	FAIR	occ	BERMUDEZ IRIS N & JUAN	PENNSAUKEN NJ
926	2	ES BERGEN 280 N RIVER AVE	SY	X	occ	VELEZ ANIBAL	CAMDEN NJ
926	3	1028 BERGEN AVE	RES	FAIR	occ	VELEZ ANIBAL	CAMDEN NJ
926	4	ES BERGEN 220 N RIVER AVE	SY	X	occ	DELGADO MARITZA & LUIS F	LAKEWOOD NJ
926	5	1022 BERGEN AVE	RES	FAIR	occ	DELGADO MARITZA & LUIS F	LAKEWOOD NJ
926	6	1020 BERGEN AVE	RES	FAIR	occ	RAMIREZ JOSE L & SANTIAGO ROSA J	CAMDEN NJ
926	7	1018 BERGEN AVE	RES	FAIR	occ	BIRIEL ANIBAL & MANGUAL MARIA	CAMDEN NJ
926	8	ES BERGEN 100 N RIVER AVE	SY	X	occ	BIRIEL ANIBAL & MANGUAL MARIA	CAMDEN NJ
926	9	1069 NO 33RD ST	RES	FAIR	occ	RODRIGUEZ JUANA	CAMDEN NJ
926	10	1063 NO 33RD ST	RES	FAIR	occ	RUSI ERNESTO	CAMDEN NJ
926	11	1053 NO 33RD ST	RES	GOOD	occ	RUSI ERNESTO & RAMONA	CAMDEN NJ
926	13	1043 NO 33RD ST	MUL	FAIR	occ	CRAMER HILL APTS	SOUTH ORANGE NJ
926	15	1039 NO 33RD ST	RES	FAIR	occ	ACEVEDO JOSE R & SANTIAGO MARILYN	CAMDEN NJ
926	17	1035 NO 33RD ST	RES	FAIR	occ	ROSARIO AGUSTIN	CAMDEN NJ
926	19	1031 NO 33RD ST	RES	FAIR	OCC	LEWIS ESTHER	CAMDEN NJ
926	21	1023 NO 33RD ST	MUL	FAIR	occ	CRAMER HILL APTS	SOUTH ORANGE NJ
926	22	1021 NO 33RD ST	RES	FAIR	occ	FELICIANO ESTHER	CAMDEN NJ
926	24	3255 RIVER AVE	RES	FAIR	occ	MANGUAL MARIA & BIRRIEL HENRY SR	CAMDEN NJ
926	27	3257 RIVER AVE	RES	FAIR	occ	REA JAMES	CAMDEN NJ

BLOCK	Lot	STREET	USE	COND	O/V	OWNER_NAME	OWNER_CITY
926	28	3265 RIVER AVE	RES	FAIR	occ	SANTANA JESUS	CAMDEN NJ
926	31	NS RIVER 140 E BERGEN AVE	SY	X	occ	MALDONADO JOSE A	CAMDEN NJ
926	32	3269 RIVER AVE	RES	FAIR	occ	MALDONADO JOSE A	CAMDEN NJ
926	67	ES BERGEN 240 N RIVER AVE	SY	X	occ	VELEZ ANIBAL	CAMDEN NJ
926	69	WS N 33RD 140 N RIVER AVE	SY	X	occ	FELICIANO EDGARDO & ESTHER	CAMDEN NJ
926	70	1013 NO 33RD ST	RES	FAIR	occ	REYES-DURAN MARIA J	CAMDEN NJ
926	77	1057 NO 33RD ST	RES	FAIR	occ	RIVERA NEREIDA	PENNSAUKEN NJ
926	78	1065 NO 33RD ST	RES	FAIR	occ	WILLIAMS TASHIEKA E	WILLINGBORO NJ
926	79	1059 NO 33RD ST	RES	FAIR	occ	NGUYEN DEANNA	CHERRYHILL NJ
926	81	1074 BERGEN AVE	RES	FAIR	occ	LLERA JOSE ET UX	CAMDEN, N J
926	82	1072 BERGEN AVE	RES	FAIR	occ	MENDEZ MARIA V	CAMDEN NJ
926	83	1070 BERGEN AVE	RES	FAIR	occ	HERBIN WILLETTE E	CAMDEN NJ
926	84	1068 BERGEN AVE	RES	FAIR	occ	STEINMETZ TIMOTHY	MT LAUREL NJ
926	85	1066 BERGEN AVE	RES	FAIR	occ	BERGEN STREET PARTNERS	CAMDEN NJ
926	86	1064 BERGEN AVE	RES	FAIR	occ	FAULK LISA	CAMDEN NJ
926	87	1062 BERGEN AVE	RES	POOR	VB	HARRIS MICHAEL L	CAMDEN NJ
926	88	1060 BERGEN AVE	RES	FAIR	occ	TROCHE JOSE S SR	CAMDEN NJ
926	89	1058 BERGEN AVE	RES	FAIR	occ	GARAY JOSE & COLLAZO DEBBIE	PENNSAUKEN NJ
926	90	1054 BERGEN AVE	RES	FAIR	occ	YOUNG PAUL M	LINDENWOLD NJ
926	91	1052 BERGEN AVE	RES	FAIR	occ	GRAHAM FORREST E	CAMDEN NJ
926	92	1050 BERGEN AVE	RES	FAIR	OCC	TROCHE JOSE S SR	CAMDEN NJ
926	93	1048 BERGEN AVE	RES	FAIR	occ	KEANE JOHN H & KEANE MICHAEL D	BURLINGTON NJ
926	94	1046 BERGEN AVE	RES	POOR	OCC	RODRIGUEZ JUSTINA CARIDAD	DOUGLASVILLE GA
926	95	1044 BERGEN AVE	RES	FAIR	occ	BURKE MARY F	DENVER CO
926	96	1042 BERGEN AVE	RES	FAIR	VB	BURNS MELODY J	CAMDEN NJ
926	97	1040 BERGEN AVE	RES	FAIR	occ	DISLA JOSELYN & DISLA DE LA CRUZ HA	CAMDEN NJ
926	98	1038 BERGEN AVE	RES	FAIR	occ	CINTRON ERENIA M ET AL	PENNSAUKEN NJ

BLOCK	Lot	STREET	USE	COND	O/V	OWNER_NAME	OWNER_CITY
926	99	1036 BERGEN AVE	RES	FAIR	occ	VASQUEZ CARLOS	CAMDEN NJ
926	100	1034 BERGEN AVE	RES	FAIR	occ	SOUDERS GEORGE ET UX	CAMDEN NJ
926	101	1067 NO 33RD ST	RES	FAIR	occ	ARROLIGA BAYARDO	WOODLYNNE NJ
927	35	1060 NO 33RD ST	MUL	FAIR	occ	CRAMER HILL APTS	SOUTH ORANGE NJ
927	37	1058 NO 33RD ST	RES	GOOD	occ	VELAZQUEZ MARIA CARMEN	CAMDEN NJ
927	40	1052 NO 33RD ST	RES	GOOD	occ	ACEVEDO MELISSA & LLANE CHRISTOPHER	CAMDEN NJ
927	43	1046 NO 33RD ST	SY	X	OCC	ACEVADO MELISSA & LLANE CHRISTOPHER	CAMDEN NJ
927	45	1042 NO 33RD ST	RES	FAIR	OCC	RUIZ FAUSTO D	CAMDEN NJ
927	46	1036 NO 33RD ST	VL	X	VL	FELICIANO ESTHER	CAMDEN NJ
927	47	1032/28 NO 33RD ST	VL	X	VL	FELICIANO ESTHER	CAMDEN NJ
927	48	1024 NO 33RD ST	RES	FAIR	OCC	GONZALES ZORAIDA & PEREZ ANGEL	CAMDEN NJ
927	49	1020 NO 33RD ST	RES	FAIR	OCC	AVILA JUAN ANTONIO	CAMDEN NJ
927	50	ES N 33RD 100 N RIVER AVE	SY	X	occ	AVILA JUAN ANTONIO	CAMDEN NJ
927	51	1081 NO 34TH ST	RES	FAIR	OCC	GUZMAN LUZ C	CAMDEN NJ
927	52	1053 NO 34TH ST	RES	FAIR	OCC	NUNEZ YSABEL & OREILLY TAY R	PENNSAUKEN NJ
927	53	1041 NO 34TH ST	RES	FAIR	OCC	SANCHEZ JOSE & ALEJANDRINA	CAMDEN NJ
927	54	1039 NO 34TH ST	RES	FAIR	occ	COLTRANE CONSUELO	CAMDEN NJ
927	56	1029 NO 34TH ST	MUL	FAIR	OCC	CRAMER HILL APTS	SOUTH ORANGE NJ
927	60	1025 NO 34TH ST	RES	FAIR	OCC	RUSSELL DONALD & CHERYL	CAMDEN NJ
927	62	1021 NO 34TH ST	RES	FAIR	OCC	DAVIS J T ET UX	CAMDEN NJ
927	63	1017 NO 34TH ST	RES	FAIR	occ	NAVARRO ISAAC	CAMDEN NJ
927	64	1015 NO 34TH ST	RES	FAIR	OCC	DLS INVESTMENTS INC	WILLIAMSTOWN NJ
927	65	3301 RIVER AVE	RES	FAIR	occ	REA JAMES	CAMDEN NJ
927	66	3309 RIVER AVE	RES	FAIR		COLON JOSE	CAMDEN NJ
927	68	3317 RIVER AVE	RES	FAIR	OCC	CRUZ RAMONA M & LANTIGUA JUANA R	PENNSAUKEN NJ
927	72	3305 RIVER AVE	RES	FAIR	occ	GONZALEZ JUANA P	CAMDEN NJ
927	73	3307 RIVER AVE	RES	FAIR	occ	RIVERA ELSIE E	CAMDEN NJ

BLOCK	Lot	STREET	USE	COND	O/V	OWNER_NAME	OWNER_CITY
927	74	1049 NO 34TH ST	RES	FAIR	occ	VALENTIN ARMANDO	CAMDEN NJ
927	75	1047 NO 34TH ST	RES	POOR	VB	DOWNES JOHN V JR	CAMDEN NJ
927	76	1055 NO 34TH ST	RES	FAIR	occ	CAMPER HERMAN W	PAULSBORO NJ
928	1	1080 NO 34TH ST	RES	GOOD	occ	RIVERA JOSE FERNANDO ET UX	CAMDEN NJ
928	3	1044 NO 34TH ST	RES	FAIR	occ	SANTIAGO ANTONIA	CAMDEN NJ
928	4	1042 NO 34TH ST	RES	POOR	occ	CABA JOSE E	CAMDEN NJ
928	5	ES N 34TH 320 N RIVER AVE	VL	X	VL	COHEN SAMUEL P	PENNSAUKEN NJ
928	6	1030 NO 34TH ST	MUL	FAIR	OCC	CRAMER HILL APTS	SOUTH ORANGE NJ
928	7	1028 NO 34TH ST	RES	FAIR	occ	NEGRON LUIS & MIRIAM	PASADENA CA
928	8	1024 NO 34TH ST	RES	GOOD	occ	BELFORT BERNARDINO & NYDIA	CAMDEN NJ
928	10	1063 NO 35TH ST	VL	X	VL	ORENSTEIN STUART	CAMDEN NJ
928	12	1059 NO 35TH ST	RES	FAIR	occ	LOPEZ JEFFREY	CAMDEN NJ
928	16	1047 NO 35TH ST	MUL	FAIR	occ	CRAMER HILL APTS	SOUTH ORANGE NJ
928	20	1041 NO 35TH ST	RES	POOR	occ	YOUNG THOMAS D	PENNSAUKEN NJ
928	21	1039 NO 35TH ST	RES	FAIR	occ	ALICEA DANIEL & ARACELY	CAMDEN NJ
928	22	1037 NO 35TH ST	RES	FAIR	occ	RUCKER MICHAEL L	NEW YORK NY
928	23	1035 NO 35TH ST	RES	FAIR	occ	WALKER NOEMI	CAMDEN NJ
928	24	1033 NO 35TH ST	RES	POOR	VB	CAMPER HERMAN	PAULSBORO NJ
928	25	1031 NO 35TH ST	MUL	FAIR	OCC	CRAMER HILL APTS	SOUTH ORANGE NJ
928	26	1025 NO 35TH ST	RES	FAIR	occ	MENDEZ WILLIAM	CAMDEN NJ
928	28	WS NO 35TH 200 NO RIVER	VL	X	VL	MENDEZ WILLIAM	CAMDEN NJ
928	29	WS N 35TH 180 N RIVER AVE	VL	X	VL	BELFORT BERNARDINO	CAMDEN NJ
928	30	1017 NO 35TH ST	RES	POOR	VB	PILIRO, JOHN ET UX	CAMDEN NJ
928	31	1015 NO 35TH ST	RES	FAIR	OCC	CHAVARRIA CAIRO	CAMDEN NJ
928	70	1020 NO 34TH ST	RES	FAIR	OCC	DIAZ ARIEL	CAMDEN NJ
928	71	1058 NO 34TH ST	RES	FAIR	OCC	ZAYAS CARLOS J	CAMDEN NJ
928	73	1018 NO 34TH ST	RES	POOR	OCC	DLS INVESTMENT LLC	WILLIAMSTOWN NJ

BLOCK	Lot	STREET	USE	COND	O/V	OWNER_NAME	OWNER_CITY
928	74	1016 NO 34TH ST	RES	POOR	occ	TOBOLSKY NELSON	CHERRY HILL NJ
928	75	1050 NO 34TH ST	RES	FAIR	occ	PACHACO LUZ ESTER	CAMDEN NJ
928	76	3403 RIVER AVE	RES	FAIR	occ	RIVERA RAUL & ET UX	CAMDEN NJ
928	77	3425 RIVER AVE	СОМ	GOOD	occ	FAMILY CONCEPTS LLC	PENNSAUKEN NJ
928	81	3401 RIVER AVE	RES	FAIR	occ	SMITH LORETTA BARBARA	PENNSAUKEN NJ
928	87	ES N 34TH 400 N RIVER AVE	VL	X	VL	COHEN SAMUEL P	PENNSAUKEN NJ
928	88	1064 NO 34TH ST	RES	FAIR	OCC	CARDONA CARMEN	CAMDEN NJ
929	37	1068 NO 35TH ST	MUL	FAIR	OCC	CRAMER HILL APTS	SOUTH ORANGE NJ
929	41	ES N 35TH 440 N RIVER AVE	SY	X	occ	LORA NORMA & JORGE O	CAMDEN NJ
929	42	1056 NO 35TH ST	RES	FAIR	VB	LORA NORMA & JORGE O	CAMDEN NJ
929	44	1052 NO 35TH ST	RES	FAIR	VB	MALDONADO JOSE	CAMDEN NJ
929	46	1048 NO 35TH ST	RES	FAIR	occ	MORIERA CARLOS A SR	CAMDEN NJ
929	48	1042 NO 35TH ST	RES	FAIR	occ	BLAIR JOSEPH R	CAMDEN NJ
929	50	1036 NO 35TH ST	RES	FAIR	occ	LORA JAVIER	CAMDEN NJ
929	52	1026 NO 35TH ST	RES	FAIR	occ	RIVERA RAUL	CAMDEN NJ
929	53	1016 NO 35TH ST	RES	FAIR	occ	APONTE CARMELO ET UX	CAMDEN NJ
929	54	SW 36TH & PIERCE AVE	SY	X	occ	CORCINO EVELYN	CAMDEN NJ
929	55	WS N 36TH 31 S PIERCE AVE	SY	X	OCC	CORCINO EVELYN	CAMDEN NJ
929	56	1053 NO 36TH ST	RES	FAIR	OCC	CORCINO EVELYN	CAMDEN NJ
929	57	1051 NO 36TH ST	RES	FAIR	occ	SERRANO SYLVIA	CAMDEN NJ
929	58	1045 NO 36TH ST	RES	FAIR	occ	RIVERA INES	CAMDEN NJ
929	60	1039 NO 36TH ST	RES	FAIR	OCC	NUNEZ BENEDICTO & TOLEDO YOLANDA	CAMDEN NJ
929	62	1033 NO 36TH ST	RES	FAIR	OCC	SVIBEN JOHN ET UX	CAMDEN NJ
929	67	1025 NO 36TH ST	RES	POOR	occ	NKALLE DOROTHY	CAMDEN NJ
929	69	1019-1021 NO 36TH ST	MUL	POOR	OCC	CABRERA FIRINO	CAMDEN NJ
929	72	1022 NO 35TH ST	RES	FAIR	OCC	HERNANDEZ FRANCISCO ET UX	CAMDEN NJ
929	79	WS N 36TH 130 N RIVER AVE	VL	X	VL	MACCIOCCA, AGOSTINO ETUX	PHILADELPHIA PA

BLOCK	Lot	STREET	USE	COND	O/V	OWNER_NAME	OWNER_CITY
929	80	1015 NO 36TH ST	RES	FAIR	occ	VO THU V & THACH ANH N	CAMDEN NJ
929	82	3525-3527 RIVER AVE	RES	FAIR	occ	MONT PEDRO	CAMDEN NJ
929	84	1017 NO 36TH ST	RES	FAIR	occ	MARTINEZ FELIX J	PENNSAUKEN NJ
929	85	WS N 36TH 110 N RIVER AVE	VL	X	VL	MACCIOCCA, AGOSTINO ETUX	PHILADELPHIA PA
929	89	1002 NO 35TH ST	RES	FAIR	occ	APONTE CARMELO & TOMASITA	CAMDEN NJ
929	90	1004 NO 35TH ST	RES	FAIR	occ	ALLATINES THERESA	CAMDEN NJ
929	91	1006 NO 35TH ST	RES	FAIR	occ	NIEVES CARMEN	CAMDEN NJ
929	92	1008 NO 35TH ST	RES	FAIR	occ	NIEVES BETZAIDA	CAMDEN NJ
929	93	1010 NO 35TH ST	RES	FAIR	occ	CABA ANA C	CAMDEN NJ
929	94	1012 NO 35TH ST	RES	FAIR	occ	MARTE JOSELITO	CAMDEN NJ
929	95	1018 NO 35TH ST	RES	FAIR	occ	LOPEZ CARMEN M	CAMDEN NJ
929	96	1020 NO 35TH ST	RES	FAIR	occ	CORDERO MARILYN & TERCERO ALDO	CAMDEN NJ
929	97	1024 NO 35TH ST	RES	FAIR	occ	MORALES IRIS B	CHERRYHILL NJ
930	15	1072 NO 27TH ST	RES	FAIR	occ	LEBRON MELAGROS A ET AL	CAMDEN NJ
930	16	1070 NO 27TH ST	RES	POOR	VB	CLARK DAVID L	CAMDEN NJ
930	17	1068 NO 27TH ST	RES	FAIR	occ	LANDERER ISAAC	CAMDEN NJ
930	18	1066 NO 27TH ST	RES	FAIR	occ	CABRERA WILFREDO	CAMDEN NJ
930	19	1064 NO 27TH ST	RES	FAIR	occ	MEDINA JOSE ET UX	CAMDEN NJ
930	20	1058 NO 27TH ST	RES	FAIR	occ	SANABRIA-LEON NEREIDA	CAMDEN NJ
930	21	1052 NO 27TH ST	PKG	X	occ	CAMDEN FIRST SPANISH CHURCH OF THE	CAMDEN NJ
930	22	2710 WAYNE AVE	SY	X	occ	LEE DAVID J	CAMDEN NJ
930	23	2712 WAYNE AVE	RES	FAIR	occ	MALDONADO VICENTE & LIBERATA R A M	CAMDEN NJ
930	24	2716 WAYNE AVE	VL	X	VL	HARRINGTON B S	LINDENWOLD NJ
930	25	2718 WAYNE AVE	RES	FAIR	occ	DURAN CHRISTIAN	CHERRY HILL NJ
930	26	2720 WAYNE AVE	RES	FAIR	occ	PERKINS UNEEDA A ET ALS	CAMDEN NJ
930	27	2722 WAYNE AVE	RES	FAIR	OCC	NEGRON CARIDAD & GARCIA-LUNA OSVALD	CAMDEN NJ
930	28	2724 WAYNE AVE	VL	X	VL	MAYER, C J ET UX	ELKINS PARK, PA

BLOCK	Lot	STREET	USE	COND	O/V	OWNER_NAME	OWNER_CITY
930	29	2726 WAYNE AVE	RES	FAIR	occ	ARROYO RUBEN ET UX	CAMDEN NJ
930	30	2734 WAYNE AVE	VL	X	VL	ACOSTA ANDRES QUINONES	CAMDEN NJ
930	31	2736 WAYNE ST	VL	X	VL	ACOSTA ANDRES QUINONES	CAMDEN NJ
930	32	2740 WAYNE AVE	RES	GOOD	occ	CABRERA JORGE	CAMDEN NJ
930	33	2742 WAYNE AVE	RES	GOOD	occ	MINIER LOUINSKY & NAZARIO MIRIAM	CAMDEN NJ
930	34	2713-2715 LINCOLN AVE	INST	FAIR	occ	CAMDEN FIRST SPANISH CHURCH OF THE	CAMDEN NJ
930	35	2717 LINCOLN AVE	RES	FAIR	OCC	WELDON DONNA	MT LAUREL NJ
930	36	2721 LINCOLN AVE	RES	GOOD	OCC	PILIRO RONALD ET UX	CAMDEN NJ
930	37	2729 LINCOLN AVE	RES	FAIR	occ	NIEVES EFRAIN & CARMELITA	CAMDEN NJ
930	38	NS LINCOLN 300 E 27TH ST	VL	X	VL	BROWN OLIVER	PLAINFIELD NJ
930	39	2765 LINCOLN AVE	IND	FAIR	OCC	AHMED IQBAL & SALINAS MARIE A	MT LAUREL NJ
930	41	2732 WAYNE AVE	VL	X	VL	KGG INC	CAMDEN NJ
930	42	2723 LINCOLN AVE	RES	GOOD	occ	LEBRON VICTOR M	CAMDEN NJ
930	43	2725 LINCOLN AVE	RES	GOOD	occ	SANTOS MARIA	CAMDEN NJ
930	46	2738 WAYNE AVE	VL	X	VL	ACOSTA ANDRES QUINONES	CAMDEN NJ
930	63	SS WAYNE 226 E 27TH ST	VL	X	VL	CITY OF CAMDEN	CAMDEN NJ
930	66	2731 LINCOLN AVE	RES	POOR	VB	AHMAD ZAKA U & ASIFA	JACKSON HEIGHTS NY
931	1	1028 NO 27TH ST	VL	X	VL	ALLEN JIMMY	CAMDEN NJ
931	2	1026 NO 27TH ST	VL	X	VL	ALLEN JIMMY	CAMDEN NJ
931	3	ES N 27TH 40 S LINCOLN	VL	X	VL	ALLEN JIMMY	CAMDEN NJ
931	4	Included in tax records as Lot 5	VL	X	VL	SCHLEY RODNEY	SICKLERVILLE NJ
931	5	1016 NO 27TH ST	RES	POOR	OCC	SCHLEY RODNEY	SICKLERVILLE NJ
931	6	1014 NO 27TH ST	VL	X	VL	FAITH HOLY TEMPLE CHURCH OF GOD IN	CAMDEN NJ
931	7	1008 NO 27TH ST	VL	X	VL	KHAN MOHAMED & EDWARDS WALTER J	RICHMOND HILL NY
931	8	1004 NO 27TH ST	VL	X	VL	LEE STEVEN	CAMDEN NJ
931	9	1002 NO 27TH ST	VL	X	VL	MIAN REALTY PARTNERS	BRIDGEWATER NJ
931	10	1000 NO 27TH ST	INST	POOR	VB	FAITH HOLY TEMPLE CHURCH OF GOD IN	CAMDEN NJ

BLOCK	Lot	STREET	USE	COND	O/V	OWNER_NAME	OWNER_CITY
931	11	2710 LINCOLN AVE	RES	FAIR	occ	DE LEON SENE ET UX	CAMDEN NJ
931	12	2712 LINCOLN AVE	RES	FAIR	occ	EZELL FREDERICK J SR	CINNAMINSON NJ
931	13	2714 LINCOLN AVE	RES	FAIR	occ	MALLORY KENNETH & MELISSA	CAMDEN NJ
931	14	2716 LINCOLN AVE	RES	FAIR	occ	ORTIZ MARY ELLEN	CAMDEN NJ
931	15	2718 LINCOLN AVE	RES	POOR	occ	BAISDEN ELLIOTT	CAMDEN NJ
931	16	2720 LINCOLN AVE	RES	FAIR	occ	ORTIZ JUAN & CARMEN	CAMDEN NJ
931	17	2722 LINCOLN AVE	RES	FAIR	occ	PEREZ BENJAMIN	CAMDEN NJ
931	18	2724 LINCOLN AVE	RES	FAIR	occ	ANDUJAR GILBERT SR	ORLANDO FL
931	19	2730 LINCOLN AVE	RES	FAIR	occ	DIAZ MARIA	CAMDEN NJ
931	20	2738 LINCOLN AVE	RES	FAIR	occ	BROWNLEE NATHANIEL ET UX	CAMDEN NJ
931	21	2742 LINCOLN AVE	RES	FAIR	occ	SIMPSON JOSEPH A	CAMDEN NJ
931	22	SW LINCOLN & 28TH ST	VL	X	VL	NEW JERSEY BELL TELEPHONE CO	ERVING TX
931	23	2711 RIVER AVE	INST	FAIR	occ	FAITH HOLY TEMPLE CHURCH OF GOD IN	CAMDEN NJ
931	24	2717 RIVER AVE	INST	FAIR	occ	FAITH HOLY TEMPLE CHURCH OF GOD IN	CAMDEN NJ
931	25	2719 RIVER AVE	INST	FAIR	occ	FAITH HOLY TEMPLE CHURCH OF GOD	CAMDEN NJ
931	26	NS RIVER 201 E 27TH ST	INST	FAIR	occ	FAITH HOLY TEMPLE CHURCH OF GOD	CAMDEN NJ
931	27	2725 RIVER AVE	INST	FAIR	occ	FAITH HOLY TEMPLE CHURCH OF GOD	CAMDEN NJ
931	28	2727 RIVER AVE	INST	FAIR	occ	FAITH HOLY TEMPLE CHURCH OF GOD IN	CAMDEN NJ
931	29	NS RIVER 281 E 27TH ST	VL	X	VL	PIERCE HARRY W	CAMDEN NJ
931	30	2733 RIVER AVE	RES	FAIR	VB	CCCOEO INC	CAMDEN NJ
931	62	1006 NO 27TH ST	VL	X	VL	FAITH HOLY TEMPLE CHURCH OF GOD IN	CAMDEN NJ
931	63	1010 NO 27TH ST	VL	X	VL	FAITH HOLY TEMPLE CHURCH OF GOD IN	CAMDEN NJ
931	64	2732 LINCOLN AVE	RES	FAIR	OCC	HARVEY GYNELLE	CAMDEN NJ
931	65	2734 LINCOLN AVE	RES	FAIR	occ	RAMIREZ HECTOR	CAMDEN NJ
931	66	2736 LINCOLN AVE	RES	FAIR	OCC	LOPEZ LUIS G & JEANETH B	CAMDEN NJ
931	69	REAR 2734 LINCOLN AVE	VL	X	VL	RAMIREZ HECTOR	CAMDEN NJ
931	70	REAR 2736 LINCOLN AVE	VL	X	VL	LOPEZ LUIS G & JEANETH B	CAMDEN NJ

BLOCK	Lot	STREET	USE	COND	O/V	OWNER_NAME	OWNER_CITY
931	71	1019 NO 28TH ST	RES	FAIR	occ	CASTILLO ROBERT	CAMDEN NJ
931	72	1017 NO 28TH ST	RES	FAIR	occ	LOPEZ KARLA F	CAMDEN NJ
931	73	WS N 28TH 57 S LINCOLN	VL	X	VL	CASTILLO ROBERT	CAMDEN NJ
931	74	1013 NO 28TH ST	RES	GOOD	occ	ALFORD BRUCE	CAMDEN NJ
931	74	1009 NO 28TH ST	RES	GOOD	occ	BUSBEE KENDRA	CAMDEN NJ
932	31	966 NO 27TH ST	R/C	FAIR	occ	RAMOS RAMON DORIO	CAMDEN NJ
932	32	964 NO 27TH ST	R/C	FAIR	OCC	RAMOS RAMON DORIO	CAMDEN NJ
932	33	960 NO 27TH ST	COM	POOR	VB	ALT-DURAN EDIBULGA & RAMOS RAMON D	CAMDEN NJ
932	34	958 NO 27TH ST	COM	POOR	VB	ALT-DURAN EDIBULGA & RAMOS RAMON D	CAMDEN NJ
932	35	956 NO 27TH ST	RES	FAIR	occ	ABED ABED S	CAMDEN NJ
932	36	954 NO 27TH ST	INST	FAIR	OCC	VOICE OF JOY & SALVATION EVANGELIST	PENNSAUKEN NJ
932	37	950 NO 27TH ST	VL	X	VL	EVANGELESTIC CRUSADE VOICE OF JOY	PHILADELPHIA PA
932	38	SS RIVER 100 E 27TH ST	VL	X	VL	EVANGELESTIC CRUSADE VOICE OF JOY	PHILADELPHIA PA
932	39	2712 RIVER AVE	RES	FAIR	OCC	JACKSON DAVID A	CAMDEN NJ
932	40	2714 RIVER AVE	RES	FAIR	OCC	ROWAN DAWN A	PENNSAUKEN NJ
932	42	2718 RIVER AVE	SY	X	occ	RIVERA AXEL J	CAMDEN NJ
932	43	2720 RIVER AVE	RES	FAIR	occ	RIVERA AXEL J	CAMDEN NJ
932	44	SS RIVER 220 W 28TH ST	SY	X	OCC	RIVERA AXEL J	CAMDEN NJ
932	45	2728 RIVER AVE	RES	GOOD	OCC	NEAL REV SHELTON & MARY	CAMDEN NJ
932	46	2732 RIVER AVE	VL	X	VL	NEAL REV SHELTON & MARY	CAMDEN NJ
932	47	2734 RIVER AVE	VL	X	VL	NEAL REV SHELTON & MARY	CAMDEN NJ
932	48	2740 RIVER AVE	SY	X	OCC	RIVERA JOSE A	CAMDEN NJ
932	49	2742 RIVER AVE	RES	FAIR	VB	RIVERA JOSE A	CAMDEN NJ
932	51	NS CONCORD 100 E 27TH ST	VL	X	VL	EVANGELESTIC CRUSADE VOICE OF JOY	PHILADELPHIA PA
932	52	NS CONCORD 160 E 27TH ST	VL	X	VL	MOLINA ANTONIO JR & MOLINA ANNA	CAMDEN NJ
932	53	2719 CONCORD AVE	RES	FAIR	OCC	MOLINA ANTONIO JR & MOLINA ANNA	CAMDEN NJ
932	54	2721 CONCORD AVE	RES	FAIR	OCC	JABA ARIDIO & RAMON	RIDGEWOOD NY

BLOCK	Lot	STREET	USE	COND	O/V	OWNER_NAME	OWNER_CITY
932	55	2723 CONCORD AVE	RES	FAIR	occ	MCCABE THOMAS	SEACLIFFE NY
932	56	2725 CONCORD AVE	RES	GOOD	occ	LOPEZ NORMA & RIVERA JORGE L	CAMDEN NJ
932	57	2731 CONCORD AVE	RES	FAIR	occ	TAYLOR JEWEL B	CAMDEN NJ
932	58	2733 CONCORD AVE	RES	FAIR	occ	JENKINS BRIAN	MAPLESHADE NJ
932	59	2735 CONCORD AVE	RES	POOR	VB	KARAMANOOGIAN GEORGE	MAPLE SHADE NJ
932	60	2737 CONCORD AVE	RES	FAIR	occ	RUSHWORTH JOHN	PENNSAUKEN NJ
932	61	2743 CONCORD AVE	VL	X	VL	KHAN MOHAMED & EDWARDS WALTER J	RICHMOND HILL NY
932	75	SS RIVER 240 W 28TH ST	SY	X	occ	RIVERA AXEL J	CAMDEN NJ
933	1	2800 LINCOLN AVE	RES	FAIR	occ	FERNANDEZ GENARO	CAMDEN NJ
933	3	2812 LINCOLN AVE	RES	FAIR	occ	FERNANDEZ MAGALIS D & SANABRIA ELVI	CAMDEN NJ
933	4	2814 LINCOLN AVE	RES	GOOD	occ	VICTORY HETTIE G	CAMDEN NJ
933	5	2816 LINCOLN AVE	RES	GOOD	occ	HINES JACK ET UX	CAMDEN NJ
933	6	2818 LINCOLN AVE	RES	GOOD	occ	GARBER R W ET UX	CAMDEN NJ
933	7	2820 LINCOLN AVE	RES	FAIR	occ	CABRERA JACQUELINE	CAMDEN NJ
933	8	2822 LINCOLN AVE	RES	GOOD	occ	ISLER EILEEN & ISLER HAZEL M	CAMDEN NJ
933	9	2826 LINCOLN AVE	RES	FAIR	occ	SAAM MARY	CAMDEN NJ
933	10	2828 LINCOLN AVE	RES	GOOD	occ	LOPEZ MARLON C	CAMDEN NJ
933	11	2830 LINCOLN AVE	RES	GOOD	OCC	FERNANDEZ SILVERIO F	PENNSAUKEN NJ
933	12	2832 LINCOLN AVE	RES	GOOD	occ	CIVA VINCENT ETUX	CAMDEN NJ
933	13	2834 LINCOLN AVE	RES	GOOD	occ	GEORGE NORMA I	CAMDEN NJ
933	14	2836 LINCOLN AVE	RES	FAIR	occ	ROSADO JOSE M & MARIA E	PENNSAUKEN NJ
933	15	2840 LINCOLN AVE	RES	FAIR	occ	ROBINSON LARRY	CAMDEN NJ
933	16	2842 LINCOLN AVE	RES	FAIR	OCC	WHORLEY ANGELA D	CAMDEN NJ
933	17	2844 LINCOLN AVE	RES	FAIR	OCC	JACKSON A	PENNSAUKEN NJ
933	18	2846 LINCOLN AVE	RES	FAIR	OCC	SILVERIO FERNANDEZ	CAMDEN NJ
933	19	2848 LINCOLN AVE	RES	FAIR	OCC	ADM OF VET AFFAIRS	CAMDEN NJ
933	20	Included in tax records as 19	VL	X	VL	ADM OF VET AFFAIRS	CAMDEN NJ

BLOCK	Lot	STREET	USE	COND	O/V	OWNER_NAME	OWNER_CITY
933	23	NS RIVER 20 E 28TH ST	VL	X	VL	SMITH ALPHONSO L	WOODBURY NJ
933	24	2809 RIVER AVE	СОМ	FAIR	occ	ERVILUS PATRICK	WESTAMPTON NJ
933	25	2819 RIVER AVE	RES	FAIR	occ	CORTEZ HECTOR	CAMDEN NJ
933	26	2821 RIVER AVE	RES	FAIR	occ	CORTES HECTOR	CAMDEN NJ
933	27	2825 RIVER AVE	RES	FAIR	occ	ACEVEDO LISSETTE	CAMDEN NJ
933	29	NS RIVER 200 E 28TH ST	VL	X	VL	CITY OF CAMDEN	CAMDEN NJ
933	33	NS RIVER 280 E 28TH ST	VL	X	VL	CITY OF CAMDEN	CAMDEN NJ
933	34	NS RIVER 300 E 28TH ST	VL	X	VL	CITY OF CAMDEN	CAMDEN NJ
933	35	2851 RIVER AVE	VL	X	VL	CITY OF CAMDEN	CAMDEN NJ
933	42	NW RIVER & 29TH ST	VL	X	VL	CITY OF CAMDEN	CAMDEN NJ
933	58	2801 RIVER AVE	VL	X	VL	SMITH ALPHONSO L	WOODBURY NJ
934	43	SE RIVER & 28TH ST	INST	GOOD	occ	ST ANTHONY OF PADUA RC	CAMDEN NJ
934	49	2842 RIVER AVE	RES	POOR	VB	HURLBURT WALTER ET UX	CAMDEN NJ
934	50	SW RIVER & 29TH ST	VL	X	VL	ST ANTHONY OF PADUA RC	CAMDEN NJ
934	54	2831 CONCORD AVE	RES	GOOD	occ	SECY OF HUD	CAMDEN NJ
934	55	2833 CONCORD AVE	RES	POOR	VB	ALLOWAY W P	CAMDEN NJ
934	56	2835 CONCORD AVE	RES	FAIR	occ	GESERICK JACOB	CAMDEN NJ
934	57	2841 CONCORD AVE	RES	GOOD	occ	DURAN DANIEL & LUZ M	CAMDEN NJ
935	1	SS RIVER 29TH TO REEVES	PARK	X	occ	CAMDEN COUNTY PARK COMMISSION	CAMDEN, NJ
936	1	2956 RIVER AVE	IND	FAIR	occ	POVICH JOHN ET UX ET AL	CAMDEN NJ
936	2	ES REEVES 380 N HAYES AVE	VL	X	VL	N.J. AMERICAN WATER CO	CHERRY HILL NJ
936	9	ES REEVES 240 N HAYES AVE	VL	X	VL	LONG VIEW PUBLISHING CO INC	NEW YORK NY
936	10	ES REEVES 220 N HAYES AVE	VL	X	VL	LONG VIEW PUBLISHING CO INC	NEW YORK NY
936	11	ES REEVES 200 N HAYES AVE	VL	X	VL	LONG VIEW PUBLISHING CO INC	NEW YORK NY
936	14	908-922 REEVES AVE	IND	FAIR	OCC	SORG MARK A	SICKLERVILLE NJ
936	19	ES REEVES 40 N HAYES AVE	IND	FAIR	OCC	SORG MARK A	SICKLERVILLE NJ
936	20	ES REEVES 20 N HAYES AVE	IND	FAIR	OCC	SORG MARK A	SICKLERVILLE NJ

BLOCK	Lot	STREET	USE	COND	O/V	OWNER_NAME	OWNER_CITY
936	21	NE REEVES & HAYES AVE	VL	X	VL	NJ AMERICAN WATER CO	CHERRY HILL NJ
936	22	937 NO 30TH ST	RES	FAIR	occ	CORREA ESTEBAN	CAMDEN NJ
936	23	935 NO 30TH ST	RES	FAIR	occ	CANELO DONALD	PENNSAUKEN NJ
936	24	933 NO 30TH ST	RES	FAIR	occ	FLANAGAN JAMES H JR	GLOUCESTER CITY NJ
936	25	925 NO 30TH ST	RES	GOOD	occ	GARCIA LUIS O & LILLIAN	PEMBROKE PINE FL
936	26	917 NO 30TH ST	RES	GOOD	occ	RAMOS JULIO M & CARMEN I	CAMDEN NJ
936	27	913 NO 30TH ST	RES	GOOD	OCC	MORALES MARIBEL	CAMDEN NJ
936	28	WS N 30TH 80 N HAYES AVE	VL	X	VL	SANTIAGO EVA	CAMDEN NJ
936	29	907 NO 30TH ST	RES	POOR	occ	SANTIAGO EVA	CAMDEN NJ
936	38	944 REEVES AVE	IND	POOR	occ	LONG VIEW PUBLISHING CO INC	CAMDEN NJ
936	52	901 NO 30TH ST	RES	GOOD	OCC	URENA AURELIO A & NELIS M	CAMDEN NJ
936	56	929 NO 30TH ST	RES	FAIR	OCC	SAENZ FELIX	CAMDEN NJ
936	60	905 NO 30TH ST	RES	FAIR	occ	PRESSLEY GREGORY L	CAMDEN NJ
936	69	956 REEVES AVE	INST	FAIR	OCC	IGLESIA PENTECOSTAL MONTE DE SION I	CAMDEN NJ
937	30	3002 RIVER AVE	INST	GOOD	OCC	THE CHURCH OF ST ANDREW APOSTLE & M	CAMDEN NJ
937	31	3050 RIVER AVE	INST	GOOD	OCC	CHURCH OF ST ANDREW	CAMDEN NJ
937	33	942 NO 30TH ST	RES	GOOD	occ	DOUGLAS SHIRLEY	CAMDEN NJ
937	34	940 NO 30TH ST	RES	GOOD	OCC	ALICEA LUIS	CAMDEN NJ
937	35	ES N 30TH 340 N HAYES AVE	SY	X	OCC	MORRIS JEFFREY & LORETTA	CAMDEN NJ
937	36	ES N 30TH 320 N HAYES AVE	SY	X	occ	MORRIS JEFFREY & LORETTA	CAMDEN NJ
937	38	928 NO 30TH ST	RES	GOOD	occ	MORRIS JEFFREY M & LORETTA	CAMDEN NJ
937	39	ES N 30TH 200 N HAYES AVE	VL	X	VL	CABRERA BEATRIZ	CAMDEN NJ
937	41	941 LOIS AVE	RES	FAIR	OCC	HERZ-LANE WOLFGANG D & MARGARET E	CAMDEN NJ
937	42	931 LOIS AVE	RES	GOOD	occ	MALDONADO JOAQUIN	CAMDEN NJ
937	43	WS LOIS 220 N HAYES AVE	RES	GOOD	OCC	CRUZ ELADIO	CAMDEN NJ
937	44	919 LOIS AVE	RES	GOOD	OCC	BERROA NANCI & RIVERA DOMINGO	CAMDEN NJ
937	45	913 LOIS AVE	VL	X	VL	JENKINS H T ET UX	CAMDEN NJ

BLOCK	Lot	STREET	USE	COND	O/V	OWNER_NAME	OWNER_CITY
937	46	WS LOIS AV 80 N HAYES AVE	SY	X	occ	ACOSTA CARLOS & MARIA	CAMDEN NJ
937	47	905 LOIS AVE	RES	GOOD	occ	FERNANDEZ PEDRO & FORTUNA NIDIA A	CAMDEN NJ
937	48	917 LOIS AVE	RES	GOOD	occ	CELADA GUILLERMO A & BERROA NELLY	CAMDEN NJ
937	49	918 NO 30TH ST	RES	FAIR	occ	CABRERA BEATRIZ	CAMDEN NJ
937	51	945 LOIS AVE	RES	FAIR	occ	HUYNH HUNG Q	CAMDEN NJ
937	53	914 NO 30TH ST	RES	FAIR	occ	TAVAREZ JOSE R	CAMDEN NJ
937	54	912 NO 30TH ST	RES	FAIR	occ	SUAREZ ARMANDO & ANNA	CAMDEN NJ
937	55	NE 30TH & HAYES AVE	VL	X	VL	BROOKS RONALD M & CARTER BARBARA	PHILADELPHIA PA
937	58	916 NO 30TH ST	RES	POOR	occ	MORRIS IVY	CAMDEN NJ
937	59	NW LOIS & HAYES AVE	GDN	X	occ	FERNANDEZ PEDRO & FORTUNA NIDIA A	CAMDEN NJ
937	61	ES N 30TH 240 N HAYES AVE	VL	X	VL	CITY OF CAMDEN	CAMDEN NJ
937	62	907 LOIS AVE	RES	GOOD	OCC	ACOSTA CARLOS & MARIA	CAMDEN NJ
937	63	ES N 30TH 80 N HAYES AVE	VL	X	VL	BROOKS RONALD M & CARTER BARBARA	PHILADELPHIA PA
937	64	ES N 30TH 60 N HAYES AVE	VL	X	VL	BROOKS RONALD M & CARTER BARBARA	PHILADELPHIA PA
937	65	WS LOIS 320 N HAYES AVE	VL	X	VL	HERZ-LANE WOLFGANG D & MARGARET E	CAMDEN NJ
937	67	WS LOIS 100 N HAYES AVE	VL	X	VL	CITY OF CAMDEN	CAMDEN NJ
937	70	ES N 30TH 360 N HAYES AVE	SY	X	occ	ALICEA LUIS	CAMDEN NJ
938	1	3052 RIVER AVE	RES	FAIR	OCC	SANCHEZ CARLOS & RIVERA SELENA	CAMDEN NJ
938	2	3054 RIVER AVE	RES	FAIR	OCC	PADILLA FELIX & FLORES ASTRID A	CAMDEN NJ
938	3	3060 RIVER AVE	RES	FAIR	OCC	TRINIDAD JOSE & LUZ	CAMDEN NJ
938	4	3062 RIVER AVE	RES	FAIR	occ	RODRIGUEZ, SYLVIA ETAL	CAMDEN, N J
938	5	ES LOIS 120 S RIVER AVE	SY	X	OCC	PEREZ EDWIN & HERNANDEZ AIDA LOPEZ	CAMDEN NJ
938	6	ES LOIS 220 N HAYES AVE	RES	GOOD	OCC	LOPEZ ALEJANDRO & EUGENIA RIVERA LO	CAMDEN NJ
938	11	920 LOIS AVE	RES	POOR	occ	WOODROW SUSIE A & STOUDT WILLIAM H	CAMDEN NJ
938	12	918 LOIS AVE	RES	FAIR	OCC	ROSARIO PEDRO M & CARCAMO DANIA E	CAMDEN NJ
938	13	916 LOIS AVE	RES	FAIR	OCC	MIRANDA CARMEN T	CAMDEN NJ
938	14	914 LOIS AVE	RES	FAIR	occ	BURGOS TINA	CAMDEN NJ

BLOCK	Lot	STREET	USE	COND	O/V	OWNER_NAME	OWNER_CITY
938	15	912 LOIS AVE	RES	FAIR	occ	LOPEZ LUIS	PATERSON NJ
938	16	ES LOIS 60 N HAYES AVE	SY	X	OCC	LOPEZ LUIS	PATTERSON NJ
938	18	902 LOIS AVE	RES	FAIR	occ	ERICKSON E ET UX	CAMDEN NJ
938	21	WS N 31ST 420 N HAYES AVE	VL	X	VL	CITY OF CAMDEN	CAMDEN NJ
938	22	939 NO 31ST ST	RES	FAIR	occ	CINTRON JR URBANO	CAMDEN NJ
938	23	937 NO 31ST ST	RES	FAIR	occ	PINO JULIO & MIGDALIA	CAMDEN NJ
938	24	WS N 31ST 320 N HAYES AVE	SY	X	OCC	PINO JULIO & MIGDALIA	CAMDEN NJ
938	25	929 NO 31ST ST	RES	FAIR	OCC	PRADO ROBERTO	CAMDEN NJ
938	27	927 NO 31ST ST	RES	POOR	VB	ADM OF VET AFFAIRS	CAMDEN NJ
938	28	923 NO 31ST ST	RES	FAIR	occ	NIEVES SARA	CAMDEN NJ
938	30	921 NO 31ST ST	RES	FAIR	OCC	ALICEA JAISA	CAMDEN NJ
938	31	919 NO 31ST ST	RES	FAIR	OCC	IRIZARRY WILLIAM CRUZ & CRUZ LEILA	CAMDEN NJ
938	32	WS N 31ST 160 N HAYES AVE	SY	X	occ	DE LEON JOSE	CAMDEN NJ
938	33	917 NO 31ST ST	RES	FAIR	OCC	DE LEON JOSE	CAMDEN NJ
938	34	915 NO 31ST ST	RES	FAIR	OCC	SORIANO MARIA	CAMDEN NJ
938	35	911 NO 31ST ST	RES	POOR	OCC	CHURCH JOHN	SICKLERVILLE NJ
938	36	WS N 31ST 80 N HAYES AVE	VL	X	VL	SECY OF HUD	CAMDEN NJ
938	37	WS N 31ST 60 N HAYES AVE	VL	X	VL	MCCABE THOMAS J	PENNSAUKEN NJ
938	38	905 NO 31ST ST	RES	POOR	VB	MCCABE THOMAS J	PENNSAUKEN NJ
938	39	901 NO 31ST ST	RES	POOR	VB	TRACY GERMAINE	CAMDEN NJ
938	82	944 LOIS AVE	RES	FAIR	occ	PEREZ EDWIN & HERNANDEZ AIDA LOPEZ	CAMDEN NJ
938	83	3068 RIVER AVE	RES	FAIR	OCC	ALVARADO PRUDENCIO P	CAMDEN NJ
938	84	REAR ES LOIS 175 N HAYES	SY	X	OCC	ROSARIO PEDRO M & CARCAMO DANIA E	CAMDEN NJ
938	85	936 LOIS AVE	RES	POOR	VB	FALCON GUILLERMO, EDWIN & PRISCILLA	CAMDEN NJ
938	86	930 LOIS ST	RES	FAIR	OCC	GIBSON MIA	CAMDEN NJ
939	41	3102 RIVER AVE	VL	X	VL	NUNEZ JOSE LUIS & JOSE MIGUEL	BLACKWOOD NJ
939	42	3106 RIVER AVE	RES	FAIR	occ	PAGAN ANGEL	CAMDEN NJ

BLOCK	Lot	STREET	USE	COND	O/V	OWNER_NAME	OWNER_CITY
939	43	3108 RIVER AVE	RES	POOR	occ	PLAZA MILAGROS & GARCIA BORINQUEN	CAMDEN NJ
939	44	SS RIVER 100 E 31ST ST	COM	FAIR	occ	PLAZA MILAGROS AKA PADILLA	CAMDEN NJ
939	45	3118-3120 RIVER AVE	COM	FAIR	occ	PLAZA MILAGROS AKA PADILLA	CAMDEN NJ
939	46	944 NO 31ST ST	RES	POOR	occ	CORDERO MIGUEL	CAMDEN NJ
939	47	936 NO 31ST ST	RES	GOOD	occ	MERCADO ERNIE & ROSAURA	CAMDEN NJ
939	48	932 NO 31ST ST	RES	FAIR	occ	BERROA FANCISCO	PENNSAUKEN NJ
939	49	928 NO 31ST ST	RES	FAIR	OCC	DURAN OVIDIO & MARIA D	CAMDEN NJ
939	50	924 NO 31ST ST	RES	FAIR	occ	LAZCANO YORDANYS	CAMDEN NJ
939	51	918 NO 31ST ST	RES	FAIR	occ	SYMS OSCAR NATHANIEL SR	CAMDEN NJ
939	52	912 NO 31ST ST	RES	POOR	occ	IBENECHE JANE	CAMDEN NJ
939	57	900 NO 31ST ST	RES	FAIR	occ	FERREIRA RUBEN D & RIVERA BIENVENID	CAMDEN NJ
939	59	943 BEIDEMAN AVE	RES	FAIR	occ	ESPINAL LUIS	PENNSAUKEN NJ
939	60	941 BEIDEMAN AVE	RES	FAIR	occ	JONES MERCHELLE	CAMDEN NJ
939	61	WS BEIDEMAN 400 N HAYES	VL	X	VL	JONES MERCHELLE	CAMDEN NJ
939	62	937 BEIDEMAN AVE	RES	FAIR	occ	BAEZ MARIA	CAMDEN NJ
939	64	935 BEIDEMAN AVE	RES	FAIR	occ	QUINONES PASCUAL & MARIA E	CAMDEN NJ
939	65	931 BEIDEMAN AVE	RES	FAIR	occ	PRATT STEVEN E	CAMDEN NJ
939	66	929 BEIDEMAN AVE	RES	FAIR	OCC	SABANDO JESUS & LIZETTE PACHECO	ATCO NJ
939	67	927 BEIDEMAN AVE	RES	POOR	occ	FORTUNA ALFREDO	ELIZABETH NJ
939	68	WS BEIDEMAN 240 N HAYES	VL	X	VL	CITY OF CAMDEN	CAMDEN NJ
939	70	WS BEIDEMAN 220 N HAYES	VL	X	VL	SUREN CELIA ET VIR	CAMDEN NJ
939	71	915 1/2 BEIDEMAN AVE	RES	FAIR	occ	MERRELL CHERYL	WILLINGBORO NJ
939	72	917 BEIDEMAN AVE	RES	FAIR	OCC	LOMBARDI ANTHONY	DELAIR NJ
939	73	915 BEIDEMAN AVE	RES	FAIR	OCC	RALITSA MANAGEMENT LLC	ELIZABETH NJ
939	74	913 1/2 BEIDEMAN AVE	RES	FAIR	OCC	PELLot ALEXANDER H	CAMDEN NJ
939	75	911 1/2 BEIDEMAN AVE	RES	FAIR	OCC	SANTOS FRANCISCO	CAMDEN NJ
939	76	911 BEIDEMAN AVE	RES	FAIR	occ	COLLAZO FRANCISCO & ELIZABETH	CAMDEN NJ

BLOCK	Lot	STREET	USE	COND	O/V	OWNER_NAME	OWNER_CITY
939	77	909 1/2 BEIDEMAN AVE	RES	FAIR	occ	SNYDER COLEEN	CAMDEN NJ
939	78	909 BEIDEMAN AVE	RES	FAIR	occ	RIVERA ROBERTO & MAGNA	CAMDEN NJ
939	79	WS BEIDEMAN 30 N HAYES	SY	x	occ	ESTEVEZ RAMONA C	CAMDEN NJ
939	80	901 BEIDEMAN AVE	RES	GOOD	occ	ESTEVEZ RAMONA C	CAMDEN NJ
939	81	3102 RIVER AVE	VL	X	VL	NUNEZ JOSE LUIS & JOSE MIGUEL	BLACKWOOD NJ
939	86	916 NO 31ST ST	RES	FAIR	occ	RAMOS FERNANDO	CAMDEN NJ
939	91	925 BEIDEMAN AVE	RES	FAIR	OCC	RODRIGUEZ BARBARA & LUIS	CAMDEN NJ
939	94	922 NO 31ST ST	RES	FAIR	OCC	HENRY KATHERINE	CAMDEN NJ
939	95	SS RIVER 120 E 31ST ST	COM	FAIR	occ	PLAZA MILAROS AKA PADILLA	CAMDEN NJ
939	96	913 BEIDEMAN AVE	RES	FAIR	occ	CANELO DONALD	PENNSAUKEN NJ
939	99	917 1/2 BEIDEMAN AVE	RES	FAIR	occ	SUREN CELIA ET AL	CAMDEN NJ
940	1	3150 RIVER AVE	RES	FAIR	occ	VAZQUEZ TEOFILO & AIDA	CAMDEN NJ
940	3	3156 RIVER AVE	COM	FAIR	occ	COOPER HEALTHCARE PROPERTIES INC	CAMDEN NJ
940	5	SS RIVER 80 E BEIDEMAN	VL	X	VL	COOPER HEALTHCARE PROPERTIES INC	CAMDEN NJ
940	6	SS RIVER 100 E BEIDEMAN	VL	X	VL	COOPER HEALTHCARE PROPERTIES INC	CAMDEN NJ
940	7	SS RIVER 120 E BEIDEMAN	VL	X	VL	PELLot CARMELO	PENNSAUKEN NJ
940	8	SS RIVER 140 E BEIDEMAN	VL	X	VL	PELLot CARMELO	PENNSAUKEN NJ
940	9	3184 RIVER AVE	VL	X	VL	PELLot CARMELO	PENNSAUKEN NJ
940	13	944 BEIDEMAN AVE	RES	FAIR	OCC	CASEY MATTHEW	CAMDEN NJ
940	15	938 BEIDEMAN AVE	RES	FAIR	occ	RAND CRAIG K	CAMDEN NJ
940	17	934 BEIDEMAN AVE	VL	X	VL	FARHAT MONEER D	PHILADELPHIA PA
940	22	ES BEIDEMAN 100 N HAYES	VL	X	VL	L LOPEZ CONSTRUCTION LLC	PATERSON NJ
940	23	906 BEIDEMAN AVE	RES	FAIR	occ	LOPEZ LUIS	PATTERSON NJ
940	26	902 BEIDEMAN AVE	VL	X	VL	FERNANDEZ JUAN D	BRONX NY
940	27	900 BEIDEMAN AVE	RES	FAIR	OCC	SANTANA JESUS	CAMDEN NJ
940	28	WS N 32ND 440 N HAYES	VL	X	VL	PELLot CARMELO	PENNSAUKEN NJ
940	29	941 NO 32ND ST	RES	POOR	VB	ROWAN J F ET UX	CAMDEN NJ

BLOCK	Lot	STREET	USE	COND	O/V	OWNER_NAME	OWNER_CITY
940	30	935 NO 32ND ST	RES	FAIR	OCC	CABRERE CARMEN D	CAMDEN NJ
940	31	931 NO 32ND ST	RES	FAIR	occ	BANKERS TRUST CO OF CALIF	IRVINE CA
940	33	929 NO 32ND ST	RES	FAIR	occ	PARRILLA ANA D	CAMDEN NJ
940	35	925 NO 32ND ST	RES	FAIR	occ	CALDERON ARIEL	CAMDEN NJ
940	37	WS N 32ND 180 N HAYES AVE	SY	X	occ	CALDERON ARIEL	CAMDEN NJ
940	81	907 NO 32ND ST	RES	FAIR	occ	PAGAN JUAN & VICTORIA	CAMDEN NJ
940	82	3175 HAYES AVE	RES	FAIR	OCC	ERVIN J F ET UX	CAMDEN NJ
940	83	917 NO 32ND ST	RES	FAIR	OCC	DESBA CARLOS I	CAMDEN NJ
940	84	WS N 32ND 80 N HAYES AVE	SY	X	occ	PAGAN JUAN & VICTORIA	CAMDEN NJ
940	85	932 BEIDEMAN AVE	VL	X	VL	RABER ZALMAN	LAKEWOOD NJ
940	90	ES BEIDEMAN 280 N HAYES	VL	X	VL	RABER ZALMAN	LAKEWOOD NJ
940	91	930 BEIDEMAN AVE	RES	POOR	occ	ROSADO OLGA I ET AL	CAMDEN NJ
940	93	920 BEIDEMAN AVE	RES	FAIR	occ	WIGFALL DIANNA ET VIR	CAMDEN NJ
940	97	ES BEIDEMAN 180 N HAYES	SY	X	occ	WIGFALL DIANNA ET VIR	CAMDEN NJ
941	41	3208 RIVER AVE	R/C	POOR	OCC	ZHENG JIN SHENG	CAMDEN NJ
941	42	3214 RIVER AVE	R/C	POOR	VB	IRIZARRY A	CAMDEN NJ
941	43	3216 RIVER AVE	R/C	FAIR	occ	MORALES IRIS B	CHERRY HILL NJ
941	44	3222 RIVER AVE	COM	GOOD	OCC	IRIZARRY ARLYN	CAMDEN NJ
941	47	942 NO 32ND ST	RES	FAIR	OCC	SERRANO MARIA S	CAMDEN NJ
941	48	940 NO 32ND ST	RES	FAIR	occ	VAZQUEZ JUAN & EILEEN	CAMDEN NJ
941	49	938 NO 32ND ST	RES	FAIR	occ	RODRIGUEZ JOSE & AWILDA	CAMDEN NJ
941	50	934 NO 32ND ST	RES	FAIR	OCC	MCKINNEY ISAAC & NATALIE	MELBOURNE FL
941	51	932 NO 32ND ST	RES	FAIR	OCC	UNIVERSITY OF MEDICINE & DENTISTRY	WESTMONT NJ
941	52	930 NO 32ND ST	RES	FAIR	OCC	TROCHE JOSE S SR	CAMDEN NJ
941	53	NW BERGEN & HAYES AVE	INST	FAIR	OCC	CAMDEN BOARD OF EDUCATION	CAMDEN NJ
941	64	963 BERGEN AVE	RES	FAIR	occ	ROSARIO RAFAEL	CAMDEN NJ
941	65	961 BERGEN AVE	RES	FAIR	OCC	IRIZARRY JOSE & LUMARY	CAMDEN NJ

BLOCK	Lot	STREET	USE	COND	O/V	OWNER_NAME	OWNER_CITY
941	66	959 BERGEN AVE	RES	FAIR	occ	ORTIZ NEREIDA	CAMDEN NJ
941	67	957 BERGEN AVE	RES	POOR	occ	CANELO DONALD JOSE	PENNSAUKEN NJ
941	68	WS BERGEN 360 N HAYES AVE	VL	X	VL	CANELO DONALD JOSE	PENNSAUKEN NJ
941	69	WS BERGEN 340 N HAYES AVE	VL	X	VL	CITY OF CAMDEN	CAMDEN NJ
941	70	WS BERGEN 320 N HAYES AVE	VL	X	VL	CITY OF CAMDEN	CAMDEN NJ
941	87	3200 RIVER AVE	R/C	POOR	VB	LEE DAE GIL ET UX FNA DAE KIL	CHERRY HILL NJ
941	88	3202 RIVER AVE	R/C	POOR	VB	LEE DAE KIL ET UX FNA DAE GIL	CHERRY HILL NJ
941	89	3204 RIVER AVE	VL	X	VL	AVERETTE MONIQUE	CLEMENTON NJ
941	96	944 NO 32ND ST	VL	X	VL	SERRANO MARIA S	CAMDEN NJ
941	98	3206 RIVER AVE	COM	POOR	VB	MARTINEZ NELIDA & ORTIZ MARTIN J	CAMDEN NJ
942	1	3250-3252 RIVER AVE	VL	X	VL	LAR-MAR REALTY CO	BOYNTON BEACH FL
942	2	SS RIVER 80 E BERGEN AVE	VL	X	VL	LAR-MAR REALTY CO	BOYNTON BEACH FL
942	3	3268 RIVER AVE	RES	FAIR	occ	LAGUAL DOMINGO & OZUNA MARIA	CAMDEN NJ
942	7	948 BERGEN AVE	RES	FAIR	occ	GOODRICH ALICE	CAMDEN NJ
942	8	946 BERGEN AVE	RES	FAIR	occ	RIVERA TEOFILO ET UX	CAMDEN NJ
942	9	942 BERGEN AVE	RES	FAIR	occ	ANDREWS BRUCE ET UX	CAMDEN NJ
942	10	940 BERGEN AVE	RES	FAIR	occ	JIMENEZ JULIAN A	CAMDEN NJ
942	11	938 BERGEN AVE	RES	FAIR	occ	MIXTER-MARTINEZ SAYDA A	CAMDEN NJ
942	12	936 BERGEN AVE	RES	FAIR	occ	LEIVA MIRNA CARMEN	CAMDEN NJ
942	13	934 BERGEN AVE	RES	FAIR	occ	JACKSON GEORGIA A	CAMDEN NJ
942	14	930 BERGEN AVE	RES	FAIR	occ	CRUZ IRMA	CAMDEN NJ
942	15	928 BERGEN AVE	RES	FAIR	occ	RIVERA NILDA D & SERRANO EUSEBIA	CAMDEN NJ
942	16	926 BERGEN AVE	RES	FAIR	OCC	PERALTA JANARO F	CAMDEN NJ
942	17	924 BERGEN AVE	RES	FAIR	OCC	CABA MARIA ALTAGRACIA	CAMDEN NJ
942	18	920 BERGEN AVE	RES	FAIR	OCC	RODRIGUEZ JUAN	CAMDEN NJ
942	19	918 BERGEN AVE	RES	FAIR	OCC	ROCCO LOU & ROCCO MARK	CAMDEN NJ
942	20	916 BERGEN AVE	RES	FAIR	occ	RIOS MIGUEL A ET ALS	CAMDEN NJ

BLOCK	Lot	STREET	USE	COND	O/V	OWNER_NAME	OWNER_CITY
942	22	908 BERGEN AVE	RES	FAIR	occ	HARTMAN INGRID	CAMDEN NJ
942	24	ES BERGEN 40 N HAYES AVE	VL	X	VL	HARTMAN INGRID	CAMDEN NJ
942	25	ES BERGEN 20 N HAYES AVE	VL	X	VL	CITY OF CAMDEN	CAMDEN NJ
942	26	NE BERGEN & HAYES AVE	VL	X	VL	CITY OF CAMDEN	CAMDEN N.J.
942	27	WS N 33RD 440 N HAYES AVE	VL	X	VL	LAGUAL DOMINGO & OZUNA MARIA	CAMDEN NJ
942	28	WS N 33RD 400 N HAYES AVE	VL	X	VL	LAWYER WAYNE R & DEBORAH R	CAMDEN NJ
942	29	957 NO 33RD ST	RES	FAIR	OCC	LAWYER WAYNE & MARGARET	CAMDEN NJ
942	32	941 NO 33RD ST	RES	GOOD	OCC	RUBERT ISMAEL & EVERLIDES	CAMDEN NJ
942	37	929 NO 33RD ST	RES	FAIR	occ	RIVERA DEBORAH	CAMDEN NJ
942	39	927 NO 33RD ST	RES	FAIR	occ	BROWN LYBRAND N	CAMDEN NJ
942	40	923 NO 33RD ST	RES	GOOD	occ	DURAN FERREL A	CAMDEN NJ
942	41	917 NO 33RD ST	RES	FAIR	occ	RIVERA JULIO	CAMDEN NJ
942	42	903 NO 33RD ST	RES	FAIR	occ	ESTREMERA WILFREDO & SALAS CARMEN L	CAMDEN NJ
942	100	WS N 33RD 80 N HAYES AVE	VL	X	VL	RIVERA JULIO	CAMDEN NJ
942	101	SS RIVER 120 E BERGEN	VL	X	VL	LAGUAL DOMINGO & OZUNA MARIA	CAMDEN NJ
942	102	922 BERGEN AVE	RES	FAIR	occ	HICKS ROLAND & BETTY D	COVINA CA
942	103	944 BERGEN AVE	RES	FAIR	occ	RIVERA TEOFILO & ANTOLINA	CAMDEN NJ
943	43	3306 RIVER AVE	RES	FAIR	OCC	NUNEZ DOMINGO A & NUNEZ ALEXANDER	CAMDEN NJ
943	45	3322 RIVER AVE	СОМ	POOR	VB	OFIG LLC	PENNSAUKEN NJ
943	47	962 NO 33RD ST	RES	POOR	occ	HILL MONROE	CAMDEN NJ
943	48	952 NO 33RD ST	RES	FAIR	occ	CARROLL DANIEL D SR	CAMDEN NJ
943	49	944 NO 33RD ST	RES	FAIR	OCC	KING DEBORAH C	CAMDEN NJ
943	51	ES N 33RD 280 N HAYES AVE	SY	X	occ	SECY OF HUD	HATBORO PA
943	52	ES N 33RD 260 N HAYES AVE	SY	Χ	OCC	VALDEZ FELICITA	CAMDEN NJ
943	53	934 NO 33RD ST	RES	FAIR	OCC	VALDEZ FELICITA	CAMDEN NJ
943	55	926 NO 33RD ST	RES	FAIR	OCC	RIVERA ORLANDO A	CAMDEN NJ
943	57	920 NO 33RD ST	RES	POOR	OCC	GUZMAN CARMEN M	PHILADELPHIA PA

BLOCK	Lot	STREET	USE	COND	O/V	OWNER_NAME	OWNER_CITY
943	59	916 NO 33RD ST	RES	POOR	occ	WIGFALL WANDA ET AL	PHILADELPHIA PA
943	61	910 NO 33RD ST	RES	FAIR	occ	BLACKWELL AMINATA & JAMES	CAMDEN NJ
943	64	902 NO 33RD ST	RES	FAIR	occ	BERRIOS SONIA N	CAMDEN NJ
943	66	953 NO 34TH ST	RES	FAIR	occ	MARTINEZ RAYMOND & OTERO CARMEN	CAMDEN NJ
943	71	WS N 34TH 340 N HAYES AVE	SY	X	occ	MARTINEZ RAMON ET UX	CAMDEN NJ
943	72	945 NO 34TH ST	RES	GOOD	occ	MARTINEZ RAMON ET UX	CAMDEN NJ
943	74	WS N 34TH 280 N HAYES AVE	SY	X	OCC	MARTINEZ RAMON ET UX	CAMDEN NJ
943	75	WS N 34TH 260 N HAYES AVE	SY	X	OCC	MARTINEZ RAMON ET UX	CAMDEN NJ
943	76	931 NO 34TH ST	RES	FAIR	occ	RIVERA MIQUEL A & ELIZABETH	CAMDEN NJ
943	79	925 NO 34TH ST	VL	X	VL	RIVERA ORLANDO A	CAMDEN NJ
943	81	WS N 34TH 140 N HAYES AVE	VL	X	VL	RIVERA ORLANDO A	CAMDEN NJ
943	82	917 NO 34TH ST	RES	FAIR	OCC	RAMIREZ EDWARD & ELIZABETH	CAMDEN NJ
943	84	911 NO 34TH ST	RES	FAIR	occ	MERCADO MANUEL	CAMDEN NJ
943	86	905 NO 34TH ST	RES	FAIR	OCC	RODRIGUEZ GLORIA M	CAMDEN NJ
943	88	901 NO 34TH ST	RES	FAIR	OCC	COLON CARMEN IRIS	CAMDEN NJ
943	90	REAR OF 3322 RIVER AVE	VL	X	VL	MARTELLI FRANK	CAMDEN NJ
943	94	960 NO 33RD ST	RES	FAIR	occ	CARSTARPHEN DOUGLAS	CAMDEN NJ
943	95	964 NO 33RD ST	RES	FAIR	OCC	WILSON WILLIAM H & BARBARA A	CAMDEN NJ
943	96	3304 RIVER AVE	RES	POOR	OCC	NUNEZ DOMINGO A & NUNEZ ALEXANDER	CAMDEN NJ
943	97	3302 RIVER AVE	RES	POOR	occ	NUNEZ DOMINGO A & NUNEZ ALEXANDER	CAMDEN NJ
943	98	3300 RIVER AVE	R/C	FAIR	occ	NUNEZ DOMINGO A & NUNEZ ALEXANDER	CAMDEN NJ
943	99	950 NO 33RD ST	RES	FAIR	OCC	RAMIREZ ARMANDO & LETICIA E	CAMDEN NJ
944	3	NE 34TH & HAYES AVE	IND	FAIR	occ	VIRGILS AUTO REPAIR LLC	PENNSAUKEN NJ
944	12	969 NO 36TH ST	RES	FAIR	occ	RIOS MARGARITA	CAMDEN NJ
944	13	915 NO 36TH ST	INST	FAIR	OCC	BETHEL CHURCH OF WORLD WIDE MISSION	PENNSAUKEN NJ
944	15	3408 RIVER AVE	MUL	FAIR	OCC	CRAMER HILL APTS	SOUTH ORANGE NJ
944	16	3404 RIVER AVE	RES	FAIR	occ	MERINO DAVID	CHERRRY HILL NJ

BLOCK	Lot	STREET	USE	COND	O/V	OWNER_NAME	OWNER_CITY
944	17	938-948 NO 34TH ST	INST	FAIR	occ	BETHEL CHURCH OF WORLD WIDE MISSION	PENNSAUKEN NJ
944	20	918 NO 34TH ST	RES	GOOD	occ	HERNANDEZ ANTONIO & CARMEN	CAMDEN NJ
944	21	952 NO 34TH ST	RES	GOOD	occ	KLEIN WILLIAM A	CAMDEN NJ
944	22	956 NO 34TH ST	RES	GOOD	occ	SAMUELS TROY D	PENNSAUKEN NJ
944	23	908 NO 34TH ST	RES	FAIR	occ	SANTIAGO JOSE R	CAMDEN NJ
944	28	912 NO 34TH ST	RES	FAIR	occ	MOLINA RAQUEL	CAMDEN NJ
944	30	933 NO 36TH ST	RES	GOOD	OCC	GONZALES ADA I	CAMDEN NJ
944	31	937 NO 36TH ST	RES	GOOD	OCC	ACEVEDO JOSE M & WIDALIS M	CAMDEN NJ
944	32	970 NO 35TH ST	RES	FAIR	occ	TRUJILLO FILOMENA ET VIR	CAMDEN NJ
944	33	967 NO 36TH ST	RES	FAIR	occ	JIMENEZ JULIAN	CAMDEN NJ
944	34	965 NO 36TH ST	RES	FAIR	OCC	RIVERA ANIBAL	PENNSAUKEN NJ
944	35	963 NO 36TH ST	RES	FAIR	OCC	TOBOLSKY NELSON	CHERRY HILL NJ
944	36	961 NO 36TH ST	RES	POOR	occ	COLON SONNY A & TEJADA YAJAIRA	CAMDEN NJ
944	37	959 NO 36TH ST	RES	FAIR	occ	GONZALEZ MARISOL	CAMDEN NJ
944	38	957 NO 36TH ST	RES	FAIR	OCC	ELLIS RICHARD	CAMDEN NJ
944	39	955 NO 36TH ST	RES	FAIR	OCC	GUTIERREZ GILBERT	CAMDEN NJ
944	40	953 NO 36TH ST	RES	FAIR	occ	JACKSON MICHAEL H & CHARMAINE ET AL	CLEMENTON NJ
944	41	951 NO 36TH ST	RES	FAIR	OCC	RODRIGUEZ JENNIFER	CAMDEN NJ
944	42	949 NO 36TH ST	RES	FAIR	OCC	KHALIL BASEM JUMAH & NAJIA B	PENNSAUKEN NJ
944	43	968 NO 35TH ST	RES	FAIR	OCC	ORTIZ MARILYN	CAMDEN NJ
944	44	966 NO 35TH ST	RES	FAIR	occ	LAGUAL RAYSA	CAMDEN NJ
944	45	964 NO 35TH ST	RES	FAIR	OCC	FERNANDEZ CARMEN	CAMDEN NJ
944	46	962 NO 35TH ST	RES	FAIR	OCC	NECO MAYRA	CAMDEN NJ
944	47	960 NO 35TH ST	RES	FAIR	OCC	SOTO CARMEN	CAMDEN NJ
944	48	958 NO 35TH ST	RES	FAIR	OCC	MARTINEZ DOMINGA	CAMDEN NJ
944	49	956 NO 35TH ST	RES	FAIR	OCC	GOFF J T JR ET UX	CAMDEN N.J.
944	50	954 NO 35TH ST	RES	FAIR	OCC	CURBELO ELIZABETH	CAMDEN NJ

BLOCK	Lot	STREET	USE	COND	O/V	OWNER_NAME	OWNER_CITY
944	51	952 NO 35TH ST	RES	FAIR	occ	RIVERA TEODONIO R	CAMDEN NJ
944	52	950 NO 35TH ST	RES	FAIR	occ	RIVERA MARISSA I	CAMDEN NJ
944	53	969 NO 35TH ST	RES	FAIR	occ	INGRAM FRANK M & RENEE M	CAMDEN NJ
944	54	967 NO 35TH ST	RES	FAIR	occ	IVARRONDO SANTOS ET UX	CAMDEN, N J
944	55	965 NO 35TH ST	RES	FAIR	occ	IRIZARRY ANGEL M & GRISEL	CAMDEN NJ
944	56	963 NO 35TH ST	RES	FAIR	occ	IBARRONDO SANTOS & CARMEN M	CAMDEN NJ
944	57	961 NO 35TH ST	RES	FAIR	OCC	MEDINA EVELYN	CAMDEN NJ
944	58	959 NO 35TH ST	RES	FAIR	OCC	WORRELL LAURA	CAMDEN NJ
944	59	957 NO 35TH ST	RES	FAIR	occ	LOPEZ ALFREDO ET UX	CAMDEN NJ
944	60	955 NO 35TH ST	RES	POOR	VB	PRATT EUGENE L	PALMYRA NJ
944	61	953 NO 35TH ST	RES	FAIR	OCC	COLEMAN D	CAMDEN NJ
944	62	951 NO 35TH ST	RES	FAIR	OCC	GREEN VICTORIA G	CAMDEN NJ
944	63	949 NO 35TH ST	RES	FAIR	occ	ANDUJAR GILBERT SR	ORLANDO FL
944	67	WS N 36TH 449 S RIVER AVE	ROW	X	OCC	CITY OF CAMDEN	CAMDEN N.J.
944	218	932 NO 34TH ST	VL	X	VL	BETHEL CHURCH OF WORLD WIDE MISSION	PENNSAUKEN NJ
946	2	912 NO 27TH ST	RES	POOR	VB	NGUYEN PHAT	CAMDEN NJ
946	3	910 NO 27TH ST	RES	POOR	VB	PRATT KEVIN D	CLEMENTON NJ
946	5	NE 27TH & HAYES AVE	INST	FAIR	OCC	DOMINION ALLIANCE OF PENTECOSTAL CH	NORFOLK VA
946	6	SS CONCORD 100 E 27TH ST	VL	X	VL	SPANISH PENTECOSTAL CH. OF CAMDEN	CAMDEN NJ
946	7	SS CONCORD 180 E 27TH ST	VL	X	VL	PAULS AUTO GLASS	CAMDEN NJ
946	8	SS CONCORD 220 E 27TH ST	SY	X	occ	CITY OF CAMDEN	CAMDEN NJ
946	9	2734 CONCORD AVE	RES	GOOD	OCC	SANCHEZ JOSE A & ALEJANDRINA	CAMDEN NJ
946	10	2738 CONCORD AVE	RES	FAIR	occ	ESTEVES DORIS	CAMDEN NJ
946	11	2740 CONCORD AVE	RES	POOR	occ	BANKS LENA M	CAMDEN NJ
946	12	2746 CONCORD AVE	RES	FAIR	occ	ASHLEY LINDA	CAMDEN NJ
946	13	2713 HAYES AVE	RES	FAIR	occ	VELASQUEZ ISABEL	CAMDEN NJ
946	14	2717 HAYES AVE	RES	FAIR	occ	NUNEZ WILLIAM R & ANA MARIA	CAMDEN NJ

BLOCK	Lot	STREET	USE	COND	O/V	OWNER_NAME	OWNER_CITY
946	15	2721 HAYES AVE	RES	GOOD	occ	MANGUAL NILDA	CAMDEN NJ
946	16	2727 HAYES AVE	RES	FAIR	occ	CEDENO RAFAEL & KYONGCHA	YONKERS NY
946	17	2729 HAYES AVE	RES	FAIR	occ	SERRANO AIDA	CAMDEN NJ
946	18	NS HAYES AV 80 W 28TH ST	VL	X	VL	DOOLEY JAMES & BRIDGET	CAMDEN NJ
946	19	2747 HAYES AVE	VL	X	VL	CAMDEN REDEVELOPMENT AGENCY	CAMDEN NJ
946	20	2749 HAYES AVE	RES	FAIR	occ	ROMAN MIRIAM	CAMDEN NJ
946	21	2751 HAYES AVE	RES	POOR	VB	ANGERSTEIN W P ET UX	CAMDEN NJ
946	53	SS CONCORD 140 E 27TH ST	VL	X	VL	FERNANDEZ MARCO D & VALDEZ JILMA A	CAMDEN NJ
946	54	2700 CONCORD AVE	VL	X	VL	CITY OF CAMDEN	CAMDEN NJ
946	55	2704 CONCORD AVE	VL	X	VL	ALVAREZ JOSE	CAMDEN NJ
946	58	908 NO 27TH ST	RES	POOR	occ	DDTWO LLC	CAMDEN, NJ
946	59	906 NO 27TH ST	RES	POOR	occ	LEBRON DIANNA ET AL	CAMDEN N.J.
946	60	918 NO 27TH ST	RES	FAIR	occ	ABED YOSIF Z	BORDENTOWN NJ
946	61	SS CONCORD 160 E 27TH ST	VL	X	VL	LIND CARL P	CAMDEN NJ
946	62	2715 HAYES AVE	RES	FAIR	occ	FERNANDEZ MARCO D & VALDEZ JILMA A	CAMDEN NJ
946	64	2711 HAYES AVE	RES	FAIR	occ	BATES JACQUELINE C	CAMDEN NJ
947	22	868 NO 27TH ST	R/C	FAIR	OCC	JIMINEZ RAMON	CAMDEN NJ
947	23	866 NO 27TH ST	RES	FAIR	OCC	HERNANDEZ MARIA	CAMDEN NJ
947	24	864 NO 27TH ST	RES	POOR	occ	MARTINEZ JACQUELINE	CAMDEN NJ
947	25	860 NO 27TH ST	SY	X	occ	CITY OF CAMDEN	CAMDEN N.J.
947	26	858 NO 27TH ST	RES	POOR	VB	LEVERETT NEUMAN	CAMDEN NJ
947	27	856 NO 27TH ST	RES	POOR	VB	PERKINS DOROTHY S	CAMDEN NJ
947	28	850 NO 27TH ST	R/C	FAIR	OCC	COLLADO MARIA E & CASTRO BETTY	CAMDEN NJ
947	29	2711 GARFIELD AVE	SY	X	OCC	RUIZ SANDRA I	CAMDEN NJ
947	29	2712 HAYES AVE	VL	X	VL	CITY OF CAMDEN	CAMDEN, NJ
947	30	2716 HAYES AVE	RES	GOOD	OCC	SALGADO LUIS ET UX	CAMDEN NJ
947	31	2718 HAYES AVE	RES	GOOD	OCC	CABA LUISA	CAMDEN NJ

BLOCK	Lot	STREET	USE	COND	O/V	OWNER_NAME	OWNER_CITY
947	32	SS HAYES AV 200 E 27TH ST	RES	FAIR	occ	PAGAN MARILUS	CAMDEN NJ
947	33	2724 HAYES AVE	SY	X	OCC	PAGAN MARILUS	CAMDEN NJ
947	34	SS HAYES AV 260 E 27TH ST	SY	X	occ	PAGAN MARILUS	CAMDEN NJ
947	35	2732 HAYES AVE	RES	FAIR	occ	ADM VET AFFAIRS	CAMDEN NJ
947	36	2734 HAYES AVE	RES	FAIR	occ	TAPPIA JOSE & FUENTES RUBEN	CAMDEN NJ
947	37	2738 HAYES AVE	RES	FAIR	occ	RENTZ KENNETH & RENTZ TIM	NEWTOWN PA
947	38	2740 HAYES AVE	RES	GOOD	occ	TAPPIA JOSE	CAMDEN NJ
947	40	2744 HAYES AVE	VL	X	VL	PEPETA HELEN ET VIR	CAMDEN NJ
947	41	2746 HAYES AVE	VL	X	VL	RUSI ERNESTO	CAMDEN NJ
947	42	2715 GARFIELD AVE	RES	FAIR	occ	RUIZ SANDRA I	CAMDEN NJ
947	43	2719 GARFIELD AVE	RES	GOOD	OCC	VILLA ELIODORO	CAMDEN NJ
947	45	2725 GARFIELD AVE	RES	GOOD	OCC	LAWRENCE CHERYLE D & ESTELLE	CAMDEN NJ
947	46	2729 GARFIELD AVE	RES	POOR	VB	BALTUSKONIS E L ET UX	CAMDEN NJ
947	47	2735 GARFIELD AVE	RES	FAIR	occ	RUIZ ESTERVINA	CAMDEN NJ
947	48	2737 GARFIELD AVE	RES	FAIR	OCC	LOPEZ ADRIAN & MARTINA	CAMDEN NJ
947	49	2741 GARFIELD AVE	RES	FAIR	OCC	LOPEZ ADRIAN & MARTINA	CAMDEN NJ
947	51	859 NO 28TH ST	RES	POOR	VB	PEPETA HELEN ET VIR	CAMDEN NJ
947	52	857 NO 28TH ST	RES	POOR	OCC	EDWARDS EMILY U	CAMDEN NJ
947	57	2723 GARFIELD AVE	RES	GOOD	OCC	MOJICA JOSE & DEFRANK REYNA	CAMDEN NJ
947	63	2731 GARFIELD AVE	RES	POOR	VB	PLAZA LUIS A ET AL	CAMDEN NJ
947	66	REAR 2746 HAYES AVE	RES	POOR	VB	PEPETA HELEN ET VIR	CAMDEN NJ
948	1	SE 27TH & GARFIELD AVE	INST	FAIR	OCC	CAMDEN CHURCH OF CHRIST	CAMDEN NJ
948	2	ES N 27TH 100 N ARTHUR	INST	FAIR	OCC	CCCOEO INC	CAMDEN NJ
948	3	804-806 NO 27TH ST	INST	FAIR	occ	CCCOEO INC	CAMDEN NJ
948	4	NE 27TH & ARTHUR AVE	INST	FAIR	OCC	CCCOEO INC	CAMDEN NJ
948	5	SS GARFIELD 100 E 27TH ST	VL	X	VL	NICHOLL WILLIAM J & BERNADETTE	CAMDEN NJ
948	6	2714 GARFIELD AVE	RES	FAIR	OCC	NICHOLL WILLIAM J & BERNADETTE	CAMDEN NJ

BLOCK	Lot	STREET	USE	COND	O/V	OWNER_NAME	OWNER_CITY
948	7	2724 GARFIELD AVE	RES	FAIR	occ	MARTINEZ ANGEL M	CAMDEN NJ
948	8	2726 GARFIELD AVE	RES	GOOD	occ	NIXON-CREAM CRYSTAL	CAMDEN NJ
948	10	2736 GARFIELD AVE	RES	POOR	occ	GROSSMICK WALTER C	CAMDEN NJ
948	12	813 NO 28TH ST	VL	X	VL	WILLIAMS JASPER H	CAMDEN NJ
948	13	811 NO 28TH ST	VL	X	VL	WILLIAMS JASPER H	CAMDEN NJ
948	14	2711 ARTHUR AVE	RES	POOR	occ	KUZNIASZ WALTER MICHAEL	CAMDEN NJ
948	15	2713 ARTHUR AVE	RES	POOR	OCC	ROBINSON CLEOPHUS A III	CAMDEN NJ
948	16	2717 ARTHUR AVE	RES	POOR	OCC	MOLINA ANTONIO & ANA	CAMDEN NJ
948	18	2723 ARTHUR AVE	RES	POOR	occ	POLANCO QUILVIO	CAMDEN NJ
948	20	2729 ARTHUR AVE	RES	FAIR	occ	CASTANEDA ERICK	CAMDEN NJ
948	21	2731 ARTHUR AVE	RES	FAIR	OCC	CRESPO MARIA	CAMDEN NJ
948	22	2737 ARTHUR AVE	RES	GOOD	OCC	BARBOSA NEREIDA	CAMDEN NJ
948	23	2739 ARTHUR AVE	RES	GOOD	occ	LOPEZ GLADYS	CAMDEN NJ
948	46	2743 ARTHUR AVE	RES	GOOD	occ	HAMMOND CONNIE	CAMDEN NJ
948	48	2744 GARFIELD AVE	RES	GOOD	OCC	WILLIAMS JASPER H	CAMDEN NJ
948	49	2725 ARTHUR AVE	RES	FAIR	OCC	BRYANT MARY	CAMDEN NJ
948	50	NS ARTHUR 270 E 27TH ST	SY	X	occ	CASTANEDA ERICK	CAMDEN NJ
948	54	2728 GARFIELD AVE	SY	X	OCC	NIXON-CREAM CRYSTAL	CAMDEN NJ
948	55	2730 GARFIELD AVE	SY	X	OCC	NIXON-CREAM CRYSTAL	CAMDEN NJ
948	56	2732 GARFIELD AVE	RES	FAIR	OCC	WILLIAMS JASPER	CAMDEN NJ
948	57	2734 GARFIELD AVE	RES	FAIR	occ	RUSSELL DONALD JR	CAMDEN NJ
948	66	SS GARFIELD 160 E 27TH ST	SY	X	OCC	MARTINEZ ANGEL M	CAMDEN NJ
949	2	2814 CONCORD AVE	RES	FAIR	OCC	WOMBLE LORRIE A	CLEMENTON NJ
949	3	2818 CONCORD AVE	RES	FAIR	occ	REYES ELMARIE L	CAMDEN NJ
949	4	2820 CONCORD AVE	RES	POOR	OCC	CORN H T ET UX	CAMDEN NJ
949	5	2826 CONCORD AVE	RES	FAIR	OCC	TORRES VICTOR ET UX	CAMDEN NJ
949	6	2830 CONCORD AVE	RES	FAIR	OCC	HAULSEY JAMES M & MARJORIE	CAMDEN NJ

BLOCK	Lot	STREET	USE	COND	O/V	OWNER_NAME	OWNER_CITY
949	7	SW CONCORD & 29TH ST	VL	X	VL	KHAN MOHAMED & EDWARDS WALTER J	RICHMOND HILL NY
949	10	NS HAYES 120 E 28TH ST	RES	GOOD	occ	HERNANDEZ JOSE I	CAMDEN NJ
949	11	2821 HAYES AVE	RES	FAIR	occ	MELENDEZ EVELYN	CAMDEN NJ
949	14	NS HAYES 300 E 28TH ST	VL	X	VL	KHAN MOHAMED & EDWARDS WALTER J	RICHMOND HILL NY
949	15	2837 HAYES AVE	VL	X	VL	KHAN MOHAMED & EDWARDS WALTER J	RICHMOND HILL NY
949	16	2839 HAYES AVE	VL	X	VL	KHAN MOHAMED & EDWARDS WALTER J	RICHMOND HILL NY
949	17	NS HAYES 60 W OF 29TH ST	VL	X	VL	KHAN MOHAMED & EDWARDS WALTER J	RICHMOND HILL NY
949	18	NS HAYES 40 W OF 29TH ST	VL	X	VL	KHAN MOHAMED & EDWARDS WALTER J	RICHMOND HILL NY
949	19	NW HAYES & 29TH ST	VL	X	VL	KHAN MOHAMED & EDWARDS WALTER J	RICHMOND HILL NY
949	54	900 NO 28TH ST	VL	X	VL	ROJAS MERCEDES	CAMDEN NJ
949	55	902 NO 28TH ST	VL	X	VL	CITY OF CAMDEN	CAMDEN NJ
949	56	904 NO 28TH ST	VL	X	VL	CITY OF CAMDEN	CAMDEN NJ
949	57	906 NO 28TH ST	VL	X	VL	MARTIN RICHARD	CAMDEN NJ
949	58	908 NO 28TH ST	VL	X	VL	HERNANDEZ SANDRA N	PENNSAUKEN NJ
949	59	910 NO 28TH ST	VL	X	VL	CARABELLO GLENDA & AMADOR	CAMDEN NJ
949	60	912 NO 28TH ST	VL	X	VL	COLLAZA JOSE & CARABALLO NANCY	CAMDEN NJ
949	61	914 NO 28TH ST	VL	X	VL	TUTEN RUTH	LINDENWOLD NJ
949	62	916 NO 28TH ST	VL	X	VL	LOGAN BETTY	LINDENWOLD NJ
949	63	918 NO 28TH ST	VL	X	VL	ROBLES JEANNETTE & ALMODOVAR CARMEN	CAMDEN NJ
949	64	920 NO 28TH ST	VL	X	VL	RAMOS PAULINO	CAMDEN NJ
949	65	922 NO 28TH ST	VL	X	VL	FIRPI FRANCES	CAMDEN NJ
949	66	924 NO 28TH ST	VL	X	VL	RODRIQUEZ WILLIAM	CAMDEN NJ
949	67	926 NO 28TH ST	VL	X	VL	DAVIS WILL & ERVIN GLORIA	CAMDEN NJ
949	69	2805 HAYES AVE	RES	GOOD	occ	GUZMAN EDWIN & LATORRE MARIA	CAMDEN NJ
949	71	2823 HAYES AVE	RES	FAIR	occ	CABA LUISA A	CAMDEN NJ
949	72	2825 HAYES AVE	RES	FAIR	occ	ALVAREZ ORLANDO A	CAMDEN NJ
949	73	2827 HAYES AVE	RES	FAIR	OCC	KEOGHAN MARTIN	COLLINGSWOOD NJ

BLOCK	Lot	STREET	USE	COND	O/V	OWNER_NAME	OWNER_CITY
949	74	2829 HAYES AVE	VL	X	VL	FERRELL KEITH J	CAMDEN NJ
949	76	2806 CONCORD AVE	RES	FAIR	occ	SABANDO JESUS A & SABANDO LIZETTE D	ATCO NJ
949	77	2808 CONCORD AVE	RES	FAIR	OCC	SABANDO JESUS A & SABANDO LIZETTE D	ATCO NJ
949	78	2812 CONCORD AVE	RES	FAIR	OCC	WOMBLE LORRIE A	CLEMENTON NJ
950	20	2800 HAYES AVE	VL	X	VL	RODRIGUEZ JOSEFINA	CAMDEN NJ
950	21	2802 HAYES AVE	RES	POOR	VB	GUERRERO ERNESTO	CAMDEN NJ
950	22	2804 HAYES AVE	VL	X	VL	DEJESUS ANGEL LUIS MONTES	COAMO PUERTO RICO
950	23	2806 HAYES AVE	RES	POOR	VB	WALKER RETA L	CAMDEN NJ
950	24	2808 HAYES AVE	RES	FAIR	occ	BELL NORMA JEAN	ATLANTIC CITY NJ
950	25	2812 HAYES AVE	RES	FAIR	occ	RIVERA JOHNNY	CAMDEN NJ
950	26	2816 HAYES AVE	RES	FAIR	occ	NGUYEN KIET T	CHERRY HILL NJ
950	27	2818 HAYES AVE	RES	FAIR	occ	NGUYEN LOC T	CHERRY HILL NJ
950	28	2824 HAYES AVE	RES	GOOD	occ	DONALDSON DAWN M	CAMDEN NJ
950	29	2828 HAYES AVE	RES	POOR	occ	STARKEY KATHERINE & JOHNSON JAMES G	CAMDEN NJ
950	30	2830 HAYES AVE	RES	FAIR	occ	GONZALEZ EDUARDO	CAMDEN NJ
950	31	2834 HAYES AVE	VL	X	VL	KHAN MOHAMED & EDWARDS WALTER J	RICHMOND HILL NY
950	32	857 NO 29TH ST	VL	X	VL	CROSSRDS INTERNAT'L TRADING ET AL	RIDGEFIELD PARK NJ
950	33	858 NO 28TH ST	RES	FAIR	occ	RUIZ NORMA	CAMDEN NJ
950	34	2805 GARFIELD AVE	VL	X	VL	CAMDEN REDEVELOPMENT AGENCY	CAMDEN NJ
950	35	2807 GARFIELD AVE	VL	X	VL	CAMDEN REDEVELOPMENT AGENCY	CAMDEN NJ
950	36	2809 GARFIELD AVE	VL	X	VL	FRANCIS ALFRED T	MEDFORD LAKE NJ
950	37	NS GARFIELD 100 E 28TH ST	VL	X	VL	DELVALLE GEORGINA	CAMDEN NJ
950	38	2819 GARFIELD AVE	RES	GOOD	OCC	DELVALLE GEORGINA	COLLINGSWOOD NJ
950	39	2821 GARFIELD AVE	RES	GOOD	OCC	ROJAS MERCEDES	CAMDEN NJ
950	41	2831 GARFIELD AVE	RES	GOOD	OCC	ALSTON DOROTHY A	CAMDEN NJ
950	42	2833 GARFIELD AVE	RES	GOOD	OCC	MOLINA ANTONIO & ANA MARIA	CAMDEN NJ
950	43	2835 GARFIELD AVE	RES	GOOD	occ	BEY TAU GEMINI HASHIM ET AL	PENNSAUKEN NJ

BLOCK	Lot	STREET	USE	COND	O/V	OWNER_NAME	OWNER_CITY
950	44	2837 GARFIELD AVE	RES	FAIR	occ	DATIL ZAIDA	CAMDEN NJ
950	45	2839 GARFIELD AVE	RES	FAIR	occ	LEWIS ALBERT W	CAMDEN NJ
950	46	2841 GARFIELD AVE	RES	POOR	VB	QUINONES GEORGINA	COLLINGSWOOD NJ
950	48	2845 GARFIELD AVE	VL	X	VL	CITY OF CAMDEN	CAMDEN NJ
950	49	NW GARFIELD & 29TH ST	VL	X	VL	STRZELCZYK ANTHONY J	CAMDEN NJ
950	50	2820 HAYES AVE	RES	FAIR	occ	CABA FRANCISCO B	CAMDEN NJ
950	51	2823 GARFIELD AVE	RES	FAIR	OCC	TROCHE JOSE S SR	CAMDEN NJ
950	52	2827 GARFIELD AVE	RES	FAIR	OCC	CRAWFORD ROBERT M & EVELYN	CAMDEN NJ
950	53	2829 GARFIELD AVE	RES	GOOD	occ	DEL TIO SYLVIA	CAMDEN NJ
950	75	2832 HAYES AVE	RES	FAIR	occ	PHAM TIEN MINH	CAMDEN NJ
951	1	2800 GARFIELD AVE	RES	GOOD	occ	CRAMER HILL COMMUNITY DEVELOPMENT C	CAMDEN NJ
951	3	2804 GARFIELD AVE	RES	FAIR	occ	SHANKS ROBERT L	CAMDEN NJ
951	4	2806 GARFIELD AVE	RES	POOR	occ	ROMAN JESSICA	CAMDEN NJ
951	5	2808 GARFIELD AVE	RES	GOOD	occ	KAIGHN'S REALTY LLC	CAMDEN NJ
951	6	2810 GARFIELD AVE	VL	X	VL	LAPP HELEN	CAMDEN NJ
951	7	2812 GARFIELD AVE	RES	FAIR	occ	WILLIAMS CYNTHIA	CAMDEN NJ
951	8	2814 GARFIELD AVE	RES	FAIR	occ	ROMAN GEORGE L JR	PENNSAUKEN NJ
951	9	2816 GARFIELD AVE	RES	FAIR	OCC	DIGGS MARK A	PENNSAUKEN NJ
951	10	2818 GARFIELD AVE	RES	FAIR	OCC	ROBLEDO RODOLFO A ET UX	CAMDEN NJ
951	11	2820 GARFIELD AVE	VL	X	VL	LUCAS PAUL B	CINNAMINSON NJ
951	12	2822 GARFIELD AVE	VL	X	VL	SHUE BRIAN & WORRICK ROBERT	PENNSAUKEN NJ
951	13	2824 GARFIELD AVE	VL	X	VL	LUCASH CORPORATION	CINNAMINSON NJ
951	14	2826 GARFIELD AVE	VL	X	VL	LEBON, KENNETH	CAMDEN NJ
951	15	SS GARFIELD 260 W 29TH ST	SY	X	OCC	MATOS FRANCISCO E & ROJAS JESSICA	CAMDEN NJ
951	16	2834 GARFIELD AVE	RES	POOR	VB	MATOS FRANCISCO E & ROJAS JESSICA	CAMDEN NJ
951	17	2836 GARFIELD AVE	RES	FAIR	OCC	DATIL JOSE J	CAMDEN NJ
951	18	2840 GARFIELD AVE	RES	FAIR	occ	JIMENEZ REINALDO	CAMDEN NJ

BLOCK	Lot	STREET	USE	COND	O/V	OWNER_NAME	OWNER_CITY
951	19	821 NO 29TH ST	RES	GOOD	occ	BLAKNEY ADRIENNE A	CAMDEN NJ
951	19	825 NO 29TH ST	RES	GOOD	occ	ROBINSON DAWN M	CAMDEN NJ
951	19	2853 ARTHUR AVE	RES	GOOD	occ	TARTE BECOLIA A	CAMDEN NJ
951	20	2801 ARTHUR AVE	RES	FAIR	occ	LAMB MAISHA K	CAMDEN NJ
951	21	2805 ARTHUR AVE	RES	FAIR	occ	FERNANDEZ GILBERTO & SANTIA	CAMDEN NJ
951	23	2815 ARTHUR AVE	RES	FAIR	occ	CORTES MARY	CAMDEN NJ
951	24	2817 ARTHUR AVE	RES	FAIR	OCC	CORTES MARY	CAMDEN NJ
951	25	2821 ARTHUR AVE	RES	GOOD	OCC	BALTODANO ELAIDIO	CAMDEN NJ
951	27	2833 ARTHUR AVE	RES	GOOD	occ	ARNDT NANCY JEAN	CAMDEN NJ
951	27	2829 ARTHUR AVE	RES	GOOD	occ	ZEIGLER CHARLES & JUANITA	CAMDEN NJ
951	28	2845 ARTHUR AVE	RES	GOOD	OCC	SERRANO EMILIANO & MARIA C	CAMDEN NJ
951	28	2841 ARTHUR AVE	RES	GOOD	occ	HOBBS MAMIE L	CAMDEN NJ
951	28	2849 ARTHUR AVE	RES	GOOD	occ	BROOKS FRANCES A	CAMDEN NJ
951	58	SS GARFIELD 240 W 29TH ST	SY	X	occ	MATOS FRANCISCO E & ROJAS JESSICA	CAMDEN NJ
951	59	NS ARTHUR 240 E 28TH ST	SY	X	OCC	BALTODANO ELAIDIO	CAMDEN NJ
951	62	2803 ARTHUR AVE	RES	FAIR	occ	PAGAN ELIZABETH	CAMDEN NJ
951	63	2807 ARTHUR AVE	RES	FAIR	occ	RIVERA JEROME & BALTODANO WENDY	CAMDEN NJ
951	64	2809 ARTHUR AVE	RES	FAIR	OCC	CHEVEREZ HIRAM & BRENDA	CAMDEN NJ
952	12	SS HAYES 29TH TO REEVES	PARK	X	OCC	CAMDEN COUNTY PARK COMMISSION	HADDON HTS NJ
953	1	SE REEVES & HAYES AVE	VL	X	VL	WIGFALL JOHN & PATRICIA	CAMDEN NJ
953	2	ES REEVES 20 S HAYES AVE	VL	X	VL	CITY OF CAMDEN	CAMDEN N.J.
953	5	ES REEVES 80 S HAYES AVE	VL	X	VL	ESTEVEZ LUCIANO	CAMDEN NJ
953	6	ES REEVES 100 S HAYES AVE	VL	X	VL	ESTEVEZ LUCIANO	CAMDEN NJ
953	7	ES REEVES 120 S HAYES AVE	VL	X	VL	NJ AMERICAN WATER CO	CHERRY HILL NJ
953	8	ES REEVES 140 S HAYES AVE	VL	X	VL	UBARRY WILFREDO & MINERVA	CAMDEN NJ
953	9	ES REEVES 160 S HAYES AVE	VL	X	VL	UBARRY WILFREDO & MINERVA	CAMDEN NJ
953	10	ES REEVES 180 S HAYES AVE	VL	X	VL	ARUFFO G J ET UX	PHILADELPHIA PA

BLOCK	Lot	STREET	USE	COND	O/V	OWNER_NAME	OWNER_CITY
953	11	ES REEVES 200 S HAYES AVE	VL	X	VL	ARUFFO GJ ET UX	PHILADELPHIA PA
953	12	ES REEVES 220 S HAYES AVE	VL	X	VL	RUIZ JORGE D & RUTH E	CAMDEN NJ
953	13	ES REEVES 240 S HAYES AVE	VL	X	VL	RUIZ JORGE D & RUTH E	CAMDEN NJ
953	14	ES REEVES 260 S HAYES AVE	VL	X	VL	CITY OF CAMDEN	CAMDEN NJ
953	17	ES REEVES 320 S HAYES AVE	VL	X	VL	N.J. AMERICAN WATER CO	CHERRY HILL NJ
953	18	ES REEVES 340 S HAYES AVE	VL	X	VL	CITY OF CAMDEN	CAMDEN N.J.
953	24	ES REEVES 460 S HAYES AVE	VL	X	VL	JACKSON EARNEST W ET AL	CAMDEN NJ
953	25	ES REEVES 480 S HAYES AVE	VL	X	VL	JACKSON EARNEST W ET AL	CAMDEN NJ
953	26	ES REEVES 500 S HAYES AVE	VL	X	VL	CITY OF CAMDEN	CAMDEN N.J.
953	31	SW 30TH & HAYES AVE	SY	X	occ	WIGFALL JOHN & PATRICIA	CAMDEN NJ
953	32	881 NO 30TH ST	RES	GOOD	occ	WIGFALL JOHN & PATRICIA	CAMDEN NJ
953	33	WS N 30TH 60 S HAYES AVE	SY	X	occ	WIGFALL JOHN & PATTRICIA	CAMDEN NJ
953	34	871 NO 30TH ST	RES	GOOD	occ	ESTEVEZ MARCOS A	CAMDEN, NJ
953	36	865 NO 30TH ST	RES	GOOD	occ	UBARRY WILFREDO & MINERVA	DES MOINES IA
953	39	857 NO 30TH ST	RES	GOOD	occ	RAMOS SHEILA	CAMDEN NJ
953	41	839 NO 30TH ST	RES	GOOD	occ	RUIZ JORGE D & RUTH E	CAMDEN NJ
953	43	833 NO 30TH ST	RES	GOOD	occ	COLON JOSE L JR & JEANETTE	CAMDEN NJ
953	45	827 NO 30TH ST	RES	GOOD	occ	MORRIS KENNETH L ET-UX	CAMDEN NJ
953	47	821 NO 30TH ST	RES	GOOD	occ	RODRIGUEZ JOSE R	CAMDEN NJ
953	49	815 NO 30TH ST	RES	GOOD	occ	SOTO SALVADOR & GLADYS	CAMDEN NJ
953	51	809 NO 30TH ST	RES	GOOD	occ	TAYLOR ALESHA T	CAMDEN NJ
953	53	803 NO 30TH ST	RES	GOOD	occ	JACKSON EARNEST W ET AL	CAMDEN NJ
953	55	797 NO 30TH ST	RES	GOOD	occ	GONZALEZ DANIEL & MARIA I	CAMDEN NJ
953	57	791 NO 30TH ST	RES	GOOD	occ	COLON SYLVIA	CAMDEN NJ
953	59	WS N 30TH 580 S HAYES AVE	VL	X	VL	COLON SYLVIA	CAMDEN NJ
953	60	NS CLEVELAND-REEVES/30TH	VL	X	VL	N.J. AMERICAN WATER CO	CHERRY HILL NJ
954	62	SE 30TH & HAYES AVE	VL	X	VL	WILSON & WILSON INC	CAMDEN NJ

BLOCK	Lot	STREET	USE	COND	O/V	OWNER_NAME	OWNER_CITY
954	63	ES N 30TH 20 S HAYES AVE	VL	X	VL	WILSON & WILSON ASSOCIATES	CAMDEN NJ
954	64	864 NO 30TH ST	RES	GOOD	occ	BURGOS UBALDO & BURGOS MAGDALENA	CAMDEN NJ
954	66	858 NO 30TH ST	RES	GOOD	occ	VASQUEZ MYRNA	CAMDEN NJ
954	68	852 NO 30TH ST	RES	GOOD	OCC	PERALTA EDILIO & DIANA	CAMDEN NJ
954	70	846 NO 30TH ST	RES	FAIR	OCC	SOTO EDDIE B	DES MOINES IA
954	72	840 NO 30TH ST	RES	GOOD	OCC	STEVENSON MARLEENE	CAMDEN NJ
954	74	834 NO 30TH ST	RES	GOOD	OCC	ARROLIGA RUBEN JR	CAMDEN NJ
954	76	828 NO 30TH ST	RES	GOOD	occ	RODRIGUEZ LUZ M & MARTINEZ RUBEN	CAMDEN NJ
954	78	822 NO 30TH ST	RES	GOOD	occ	TORRES VICTORIA & GONZALEZ EMILIO	CAMDEN NJ
954	80	816 NO 30TH ST	RES	GOOD	occ	SANTOS JOSUE	CAMDEN NJ
954	82	810 NO 30TH ST	RES	GOOD	occ	MENDEZ ANNA C	CAMDEN NJ
954	84	804 NO 30TH ST	RES	FAIR	occ	HARPER WILLIAM	CAMDEN NJ
954	86	798 NO 30TH ST	RES	GOOD	occ	TROCHE EDUARDO ET UX	CAMDEN NJ
954	88	792 NO 30TH ST	RES	FAIR	occ	GONZALES DANIEL & MARIA I	CAMDEN NJ
954	90	786 NO 30TH ST	RES	FAIR	occ	MENDEZ MIGUEL A & ANNA C	CAMDEN NJ
954	92	ES N 30TH 600 S HAYES AVE	SY	X	occ	MENDEZ MIGUEL A & ANNA C	CAMDEN NJ
954	93	889 LOIS AVE	RES	GOOD	occ	RIVERA ROBERTO & JUANITA	CAMDEN NJ
954	95	885 LOIS AVE	RES	GOOD	occ	MARTINEZ ARCADIO J & ALVAREZ REINA	CAMDEN NJ
954	97	875 LOIS AVE	RES	GOOD	occ	WILSON JOHN ET UX	CAMDEN NJ
954	99	869 LOIS AVE	RES	FAIR	occ	JACKSON WILLIE	CAMDEN NJ
954	101	863 LOIS AVE	RES	FAIR	occ	AGUILAR ANSELMO	CAMDEN NJ
954	103	857 LOIS AVE	RES	GOOD	occ	ACEVEDO RUBEN D	CAMDEN NJ
954	105	WS LOIS 240 S HAYES AVE	RES	GOOD	occ	SANTOS JORGE H	CAMDEN NJ
954	106	847 LOIS AVE	RES	GOOD	OCC	SANTOS JORGE H	CAMDEN NJ
954	108	841 LOIS AVE	RES	FAIR	OCC	KELLEY D M ET UX	CAMDEN NJ
954	110	835 LOIS AVE	RES	GOOD	occ	MENDEZ DAVID III	CAMDEN NJ
954	112	829 LOIS AVE	RES	GOOD	OCC	VALLEJO MARIA	CAMDEN NJ

BLOCK	Lot	STREET	USE	COND	O/V	OWNER_NAME	OWNER_CITY
954	114	823 LOIS AVE	RES	GOOD	occ	KOHLMYER ROSE, SLIM MARLEEN ET AL	CAMDEN NJ
954	116	819 LOIS AVE	RES	FAIR	occ	D'AMICO PATRICK & PATRICIA	CAMDEN NJ
954	117	817 LOIS AVE	RES	GOOD	occ	D'AMICO PATRICK & PATRICIA	CAMDEN NJ
954	118	815 LOIS AVE	RES	GOOD	occ	LOPEZ RIGOBERTO & MARIA	CAMDEN NJ
954	120	807 LOIS AVE	VL	X	VL	CITY OF CAMDEN	CAMDEN N.J.
954	123	NE CLEVELAND & 30TH ST	VL	X	VL	CITY OF CAMDEN	CAMDEN NJ
954	127	NS CLEVELAND 80 E 30TH ST	VL	X	VL	CITY OF CAMDEN	CAMDEN N.J.
954	128	NS CLEVELAND 100 E 30TH	VL	X	VL	CITY OF CAMDEN	CAMDEN N.J.
954	129	NS CLEVELAND 120 E 30TH	VL	X	VL	CITY OF CAMDEN	CAMDEN N.J.
954	130	NS CLEVELAND 15 W LOIS	VL	X	VL	CITY OF CAMDEN	CAMDEN N.J.
954	131	NW CLEVELAND & LOIS AVE	VL	X	VL	CITY OF CAMDEN	CAMDEN N.J.
955	1	892 LOIS AVE	RES	GOOD	occ	TAYLOR WILLIE M	CAMDEN NJ
955	3	876 LOIS AVE	SY	X	occ	TAYLOR WILLIE M	CAMDEN N.J.
955	5	ES LOIS 80 S HAYES AVE	SY	X	occ	TAYLOR WILLIE M	CAMDEN N.J.
955	6	ES LOIS 100 S HAYES AVE	SY	X	occ	CAMACHO LUZ D	CAMDEN NJ
955	7	864 LOIS AVE	RES	GOOD	occ	VARGAS MARISOL	CAMDEN NJ
955	9	ES LOIS 160 S HAYES AVE	VL	X	VL	BROOKS RONALD M & CARTER BARBARA	PHILADELPHIA PA
955	10	ES LOIS 180 S HAYES AVE	VL	X	VL	BROOKS RONALD M & CARTER BARBARA	PHILADELPHIA PA
955	11	856 LOIS AVE	RES	POOR	VB	JAPA MIOOSOTTY	CAMDEN NJ
955	13	850 LOIS AVE	RES	FAIR	occ	ROMAN JAVIER	CAMDEN NJ
955	15	ES LOIS 280 S HAYES AVE	SY	X	occ	ROMAN JAVIER	CAMDEN NJ
955	16	ES LOIS AV 300 S HAYES	SY	X	OCC	HARRISON ANNETTE	CAMDEN NJ
955	17	ES LOIS 320 S HAYES AVE	INST	GOOD	OCC	CAMDEN COUNTY IMPROVEMENT AUTHORITY	CHERRY HILL NJ
955	21	820 LOIS AVE	INST	GOOD	occ	CAMDEN COUNTY IMPROVEMENT AUTHORITY	CHERRY HILL NJ
955	31	WS N 31ST 40 S HAYES AVE	GDN	X	OCC	TAYLOR WILLIE M	CAMDEN N.J.
955	32	WS N 31ST 100 S HAYES AVE	INST	GOOD	OCC	CAMDEN COUNTY IMPROVEMENT AUTHORITY	CHERRY HILL NJ
955	33	WS N 31ST 120 S HAYES AVE	INST	GOOD	occ	CAMDEN COUNTY IMPROVEMENT AUTHORITY	CHERRY HILL NJ

BLOCK	Lot	STREET	USE	COND	O/V	OWNER_NAME	OWNER_CITY
955	34	WS N 31ST 140 S HAYES AVE	INST	GOOD	occ	CAMDEN COUNTY IMPROVEMENT AUTHORITY	CHERRY HILL NJ
955	35	WS N 31ST 160 S HAYES AVE	INST	GOOD	occ	CAMDEN COUNTY IMPROVEMENT AUTHORITY	CHERRY HILL NJ
955	36	WS N 31ST 180 S HAYES AVE	INST	GOOD	occ	CAMDEN COUNTY IMPROVEMENT AUTHORITY	CHERRY HILL NJ
955	37	WS N 31ST 200 S HAYES AVE	INST	GOOD	occ	CAMDEN COUNTY IMPROVEMENT AUTHORITY	CHERRY HILL NJ
955	38	WS N 31ST 220 S HAYES AVE	INST	GOOD	occ	CAMDEN COUNTY IMPROVEMENT AUTHORITY	CHERRY HILL NJ
955	39	WS N 31ST 240 S HAYES AVE	INST	GOOD	occ	CAMDEN COUNTY IMPROVEMENT AUTHORITY	CHERRY HILL NJ
955	40	WS N 31ST 260 S HAYES AVE	INST	GOOD	OCC	CAMDEN COUNTY IMPROVEMENT AUTHORITY	CHERRY HILL NJ
955	41	WS N 31ST 280 S HAYES AVE	INST	GOOD	OCC	CAMDEN COUNTY IMPROVEMENT AUTHORITY	CHERRY HILL NJ
955	42	WS N 31ST 300 S HAYES AVE	INST	GOOD	occ	CAMDEN COUNTY IMPROVEMENT AUTHORITY	CHERRY HILL NJ
955	43	WS N 31ST 320 S HAYES AVE	INST	GOOD	occ	CAMDEN COUNTY IMPROVEMENT AUTHORITY	CHERRY HILL NJ
955	44	WS N 31ST 340 S HAYES AVE	INST	GOOD	occ	CAMDEN COUNTY IMPROVEMENT AUTHORITY	CHERRY HILL NJ
955	45	WS N 31ST 360 S HAYES AVE	INST	GOOD	occ	CAMDEN COUNTY IMPROVEMENT AUTHORITY	CHERRY HILL NJ
955	46	WS N 31ST 380 S HAYES AVE	INST	GOOD	occ	CAMDEN COUNTY IMPROVEMENT AUTHORITY	CHERRY HILL NJ
955	56	3053 CLEVELAND AVE	RES	FAIR	occ	DEJESUS ELIEZER	CAMDEN NJ
955	57	3055 CLEVELAND AVE	RES	FAIR	occ	HERNANDEZ MILAGROS	CAMDEN NJ
955	58	NS CLEVELAND 89 E LOIS	SY	X	occ	HERNANDEZ MILAGROS	CAMDEN NJ
955	59	NS CLEVELAND 109 E LOIS	SY	X	occ	HERNANDEZ MILAGROS	CAMDEN NJ
955	60	NS CLEVELAND 129 E LOIS	SY	X	occ	HERNANDEZ MILAGROS	CAMDEN NJ
955	63	NW CLEVELAND & 31ST ST	INST	GOOD	occ	N.J. AMERICAN WATER CO	CHERRY HILL NJ
956	93	879 BEIDEMAN AVE	INST	GOOD	occ	BEIDEMAN MANAGEMENT CO INC	CAMDEN NJ
957	1	888 BEIDEMAN AVE	RES	FAIR	occ	BORRERO OTILIO ET UX	CAMDEN NJ
957	3	884 BEIDEMAN AVE	RES	FAIR	occ	STILL DANA	CAMDEN NJ
957	4	882 BEIDEMAN AVE	RES	GOOD	occ	FIGUEROA JOSE	CAMDEN NJ
957	6	876 BEIDEMAN AVE	RES	GOOD	OCC	UBARRY MONIQUE E	CAMDEN NJ
957	8	874 BEIDEMAN AVE	RES	GOOD	occ	PLAZA MICHELLE	CAMDEN NJ
957	9	866 BEIDEMAN AVE	RES	POOR	occ	FORD ALFRED ET UX	CAMDEN NJ
957	10	864 BEIDEMAN AVE	RES	FAIR	OCC	LEWIS ALFONSO & DORIS	CAMDEN NJ

BLOCK	Lot	STREET	USE	COND	O/V	OWNER_NAME	OWNER_CITY
957	11	860 BEIDEMAN AVE	RES	FAIR	occ	JAPA MIOSOOTYS	CAMDEN NJ
957	12	858 BEIDEMAN AVE	RES	FAIR	occ	PARKER SYLVESTER JR ET UX	CAMDEN NJ
957	13	854 BEIDEMAN AVE	RES	FAIR	occ	BRAMBLE SHIRLEY	CAMDEN NJ
957	14	852 BEIDEMAN AVE	RES	FAIR	occ	LIEBRAND JOSEPHINE	CAMDEN NJ
957	15	848 BEIDEMAN AVE	RES	FAIR	occ	INTERFAITH HOMELESS OUTREACH COUNCI	CHERRY HILL NJ
957	16	846 BEIDEMAN AVE	RES	POOR	occ	OTERO MARIA C & ALVARADO ANA	CAMDEN NJ
957	17	ES BEIDEMAN 270N CLEVELND	SY	X	OCC	GONZALEZ RAMON A	CAMDEN NJ
957	18	ES BEIDEMAN 250N CLEVELND	SY	X	OCC	GONZALEZ RAMON A	CAMDEN NJ
957	19	832 BEIDEMAN AVE	RES	GOOD	occ	GONZALEZ RAMON A	CAMDEN NJ
957	20	830 BEIDEMAN AVE	RES	GOOD	occ	TORRES EVELYN	CAMDEN NJ
957	21	826 BEIDEMAN AVE	RES	GOOD	occ	SANTIAGO JORGE	CAMDEN NJ
957	22	824 BEIDEMAN AVE	RES	GOOD	occ	ROBINSON MAURICE T & BETTY A	CAMDEN NJ
957	23	822 BEIDEMAN AVE	RES	GOOD	occ	ALICEA JORGE & MEDINA RUTH C	CAMDEN NJ
957	24	820 BEIDEMAN AVE	RES	GOOD	occ	BOWEN KEVIN	YONKERS NY
957	25	ES BEIDEMAN 103N CLEVELND	VL	X	VL	CITY OF CAMDEN	CAMDEN N.J.
957	26	SW 32ND & HAYES AVE	SY	X	occ	BERRIOS CECILIA & RIOS JOSE A	CAMDEN NJ
957	27	859 NO 32ND ST	RES	GOOD	occ	BERRIOS CECILIA & RIOS JOSE A	CAMDEN NJ
957	28	851 NO 32ND ST	SY	X	OCC	LONG KENNETH B	CHERRY HILL NJ
957	29	845 NO 32ND ST	RES	FAIR	occ	MORRISON DANIEL W & CONSEJO CUAL	CAMDEN NJ
957	30	WS N 32ND 240 S HAYES AVE	SY	X	occ	SULDON ERICA	CAMDEN NJ
957	31	835 NO 32ND ST	RES	FAIR	occ	SULDON ERICA	CAMDEN NJ
957	32	823 NO 32ND ST	RES	POOR	VB	ALICEA FRANCISCO	CAMDEN NJ
957	33	817 NO 32ND ST	RES	FAIR	OCC	VASQUEZ MIGUEL	CAMDEN NJ
957	34	813 NO 32ND ST	RES	POOR	VB	DI MATTESA PHILIP & EDITH	CAMDEN N.J.
957	35	810 BEIDEMAN AVE	RES	GOOD	OCC	SANCHEZ EULALIA	CAMDEN NJ
957	36	808 BEIDEMAN AVE	RES	FAIR	OCC	GARCIA JUAN & TORRES MARIA	CAMDEN NJ
957	37	806 BEIDEMAN AVE	RES	FAIR	OCC	COLON LUIS J	CAMDEN NJ

BLOCK	Lot	STREET	USE	COND	O/V	OWNER_NAME	OWNER_CITY
957	38	804 BEIDEMAN AVE	RES	FAIR	occ	BRISBON IVAN & BOGGS NAKIRA	ELGIN IL
957	39	802 BEIDEMAN AVE	RES	FAIR	occ	RUIZ ANGEL	CAMDEN NJ
957	40	811 NO 32ND ST	RES	FAIR	occ	FORTUNA FAUSTO ALCADIO	CAMDEN NJ
957	41	809 NO 32ND ST	RES	FAIR	occ	REA JAMES	CAMDEN NJ
957	42	807 NO 32ND ST	RES	FAIR	occ	BAEZ JESUS M JR	CAMDEN NJ
957	43	805 NO 32ND ST	RES	FAIR	occ	LOPEZ ALBERTO L BURGOS	CAMDEN NJ
957	44	803 NO 32ND ST	RES	FAIR	occ	BANKERS TRUST COMPANY OF CALIF	IRVINE CA
957	92	WS N 32ND 220 S HAYES AVE	SY	X	occ	MORRISON DANIEL W & CONSEJO CUAL	PENNSAUKEN NJ
957	93	815 NO 32ND ST	RES	POOR	VB	ROMAN JOSE ET UX	CAMDEN NJ
957	94	825 NO 32ND ST	RES	POOR	occ	TREMINIO ROSENDO S	CAMDEN NJ
957	95	821 NO 32ND ST	RES	FAIR	OCC	BERRIOS CARLOS M	CAMDEN NJ
957	96	819 NO 32ND ST	RES	FAIR	occ	ESTEVEZ SANDRA	CAMDEN NJ
957	97	801 NO 32ND ST	RES	FAIR	occ	BORRERO LUZ M	CAMDEN NJ
957	98	800 BEIDEMAN AVE	RES	FAIR	OCC	HERNANDEZ JOSE R & CANDIDA L	CAMDEN NJ
957	99	829 NO 32ND ST	RES	FAIR	OCC	SULDON JUDITH E ET VIR	CAMDEN NJ
957	100	827 NO 32ND ST	RES	FAIR	occ	CHORZELEWSKI HELEN ET VIR	CAMDEN NJ
957	101	833 NO 32ND ST	RES	FAIR	occ	JOHNSON DARLENE HUNT	CAMDEN NJ
957	102	862 BEIDEMAN AVE	RES	FAIR	OCC	ULLOA MANUEL & LISA	CAMDEN NJ
957	103	856 BEIDEMAN AVE	RES	FAIR	OCC	CHAVES HERIBERTO	CAMDEN NJ
957	104	850 BEIDEMAN AVE	RES	FAIR	occ	CORTES JOHANA L	CAMDEN NJ
958	45	SE N 32ND & HAYES AVE	VL	X	VL	CAMDEN BOARD OF EDUCATION	CAMDEN NJ
958	46	858 NO 32ND ST	VL	X	VL	CAMDEN BOARD OF EDUCATION	CAMDEN NJ
958	47	852 NO 32ND ST	VL	X	VL	RAMOS JAVIER	CAMDEN NJ
958	48	846 NO 32ND ST	RES	FAIR	occ	CANTILLANO WILBER & MIRANDA ROSA	CAMDEN NJ
958	49	840 NO 32ND ST	RES	POOR	occ	PADILLA LUIS A & DAVA J	CAMDEN NJ
958	50	838 NO 32ND ST	RES	FAIR	OCC	TOBOLSKY NELSON	CHERRY HILL NJ
958	51	834 NO 32ND ST	RES	FAIR	OCC	GREEN VICTOR C	LAWNSIDE NJ

BLOCK	Lot	STREET	USE	COND	O/V	OWNER_NAME	OWNER_CITY
958	52	832 NO 32ND ST	RES	FAIR	occ	STREATER SHANE B	CAMDEN NJ
958	53	830 NO 32ND ST	RES	FAIR	occ	MILLER GEORGE C ET AL	CAMDEN NJ
958	54	828 NO 32ND ST	RES	FAIR	occ	COLLAZO JR WILLIAM M	CAMDEN NJ
958	55	826 NO 32ND ST	RES	GOOD	occ	BRISCOE MYRON ET UX	CAMDEN NJ
958	56	824 NO 32ND ST	RES	GOOD	occ	FORTUNA SIMEON	CAMDEN NJ
958	57	822 NO 32ND ST	RES	GOOD	occ	CORSINO JUSTINO	CAMDEN NJ
958	58	820 NO 32ND ST	RES	GOOD	OCC	GONZALEZ YESSENIA E	CAMDEN NJ
958	59	818 NO 32ND ST	RES	POOR	OCC	RODGERS BRANDI	CAMDEN NJ
958	60	863 BERGEN AVE	RES	FAIR	occ	SOLDEVILA CONCEPCION ET ALS	CAMDEN NJ
958	63	WS BERGEN 438 N CLEVELAND	SY	X	occ	SOLDEVILA CONCEPCION ET ALS	CAMDEN NJ
958	64	WS BERGEN 418 N CLEVELAND	SY	X	OCC	SOLDEVILA CONCEPCION ET ALS	CAMDEN NJ
958	68	843 BERGEN AVE	RES	FAIR	occ	GARCIA CARMEN	CAMDEN NJ
958	70	WS BERGEN 298 N CLEVELAND	SY	X	occ	PEGUES LIZZIE M	CAMDEN NJ
958	71	WS BERGEN 278 N CLEVELAND	SY	X	OCC	PEGUES LIZZIE M	CAMDEN NJ
958	72	WS BERGEN 258 N CLEVELAND	SY	X	OCC	PEGUES LIZZIE M	CAMDEN NJ
958	73	833 BERGEN AVE	RES	GOOD	occ	PEGUES LIZZIE MAE	CAMDEN NJ
958	75	WS BERGEN 198 N CLEVELAND	SY	X	occ	PEGUES LIZZIE MAE	CAMDEN NJ
958	76	WS BERGEN 178 N CLEVELAND	VL	X	VL	COLLAZO JR WILLIAM M	CAMDEN NJ
958	77	WS BERGEN 158 N CLEVELAND	VL	X	VL	CITY OF CAMDEN	CAMDEN N.J.
958	78	WS BERGEN 138 N CLEVELAND	VL	X	VL	CITY OF CAMDEN	CAMDEN N.J.
958	79	WS BERGEN 118 N CLEVELAND	VL	X	VL	CITY OF CAMDEN	CAMDEN N.J.
958	80	WS BERGEN 102 N CLEVELAND	VL	X	VL	CITY OF CAMDEN	CAMDEN NJ
958	81	816 NO 32ND ST	RES	FAIR	OCC	DOMINGUEZ KELVIN R	PENNSAUKEN NJ
958	82	814 NO 32ND ST	RES	FAIR	OCC	FLORES RICARDO & COLLAZO JUAN	CAMDEN NJ
958	83	812 NO 32ND ST	RES	POOR	VB	SESSIONS VANDER	FREEPORT NY
958	84	810 NO 32ND ST	RES	POOR	OCC	DANCE TYRONE	CAMDEN NJ
958	85	808 NO 32ND ST	RES	FAIR	OCC	PARKER ANGELO R & MEARLIN	CAMDEN NJ

BLOCK	Lot	STREET	USE	COND	O/V	OWNER_NAME	OWNER_CITY
958	86	NS CLEVELAND 109 E 32ND	VL	X	VL	N.J. AMERICAN WATER CO	CHERRY HILL NJ
958	87	NS CLEVELAND 129 E 32ND	VL	X	VL	N.J. AMERICAN WATER CO	CHERRY HILL NJ
958	88	NS CLEVELAND 149 E 32ND	VL	X	VL	N.J. AMERICAN WATER CO	CHERRY HILL NJ
958	89	NS CLEVELAND 169 E 32ND	VL	X	VL	N.J. AMERICAN WATER CO	CHERRY HILL NJ
958	90	NW CLEVELAND & BERGEN AVE	VL	X	VL	N.J. AMERICAN WATER CO	CHERRY HILL NJ
959	1	SE BERGEN & HAYES AVE	VL	X	VL	PARKER EMANUEL R & MABINE BETTY J	CAMDEN NJ
959	2	860 BERGEN AVE	RES	FAIR	OCC	LOPEZ LUIS A & MADELINE	CAMDEN NJ
959	4	ES BERGEN 388 N CLEVELAND	SY	X	OCC	LOPEZ LUIS A & MADELINE	CAMDEN NJ
959	5	840 BERGEN AVE	RES	GOOD	occ	TORRES RICHARD	CAMDEN NJ
959	6	836 BERGEN AVE	RES	GOOD	occ	CORIANO ENRIQUE	CAMDEN NJ
959	7	ES BERGEN 328 N CLEVELAND	RES	GOOD	occ	CCCOEO INC	CAMDEN NJ
959	8	ES BERGEN 308 N CLEVELAND	RES	GOOD	occ	CCCOEO INC	CAMDEN NJ
959	9	ES BERGEN 288 N CLEVELAND	RES	GOOD	occ	CCCOEO INC	CAMDEN NJ
959	15	863 NO 33RD ST	RES	FAIR	occ	PARKER EMANUEL R ET UX	CAMDEN NJ
959	18	859 NO 33RD ST	RES	FAIR	occ	COLON HAYDE M	CAMDEN NJ
959	19	857 NO 33RD ST	RES	FAIR	occ	MURRAY TERESA C ET VIR	CAMDEN NJ
959	20	WS N 33RD 100 S HAYES AVE	SY	X	occ	MURRAY GEORGE ET UX	CAMDEN NJ
959	21	WS N 33RD 140 S HAYES AVE	SY	X	occ	GAMBOA TIRCIO, JANERITXIA & OMAR	KISSIMMEE FLA
959	22	835 NO 33RD ST	RES	GOOD	occ	GAMBOA TIRCIO O, JANERITXIA & OMAR	ORLANDO FLA
959	24	WS N 33RD 220 S HAYES AVE	INST	FAIR	occ	CONGREGATION OF YAHWEH INC	CAMDEN NJ
959	27	803 NO 33RD ST	INST	FAIR	occ	CONGREGATION OF YAHWEH INC	CAMDEN NJ
959	44	800 BERGEN AVE	INST	FAIR	occ	CONGREGATION OF YAHWEH INC	CAMDEN NJ
960	29	830 NO 33RD ST	RES	FAIR	OCC	QUILES WANDA & CARABALLO YASHIRA M	CAMDEN NJ
960	30	856 NO 33RD ST	RES	FAIR	OCC	LINGO KYISHA	CAMDEN NJ
960	31	838 NO 33RD ST	RES	GOOD	OCC	DIAZ FELIPE & NILDA	CAMDEN NJ
960	32	ES N 33RD 64 S HAYES AVE	SY	X	OCC	PORTILLO DANIEL	CAMDEN NJ
960	33	848 NO 33RD ST	RES	GOOD	occ	PORTILLO DANIEL	CAMDEN NJ

BLOCK	Lot	STREET	USE	COND	O/V	OWNER_NAME	OWNER_CITY
960	34	ES N 33RD 128 S HAYES AVE	SY	Χ	OCC	PORTILLO DANIEL	CAMDEN NJ
960	35	ES N 33RD 192 S HAYES AVE	SY	X	occ	DIAZ FELIPE & NILDA	CAMDEN NJ
960	36	NE 33RD & CLEVELAND AVE	VL	X	VL	N.J. AMERICAN WATER CO	CHERRY HILL NJ
960	37	3322 HAYES AVE	RES	FAIR	occ	LOPEZ JOSEPHINA & NIEVES JESUS	CAMDEN NJ
960	38	831 NO 34TH ST	RES	GOOD	occ	CEDANO IRENO VALERIO & CEDANO ELVIS	JACKSONVILLE FLA
960	39	ES N 33RD 137 N CLEVELAND	SY	X	occ	CARABALLO AMADOR	CAMDEN NJ
960	40	815 NO 34TH ST	RES	POOR	VB	BUONANNO JOSEPH	PENNSAUKEN NJ
960	41	837 NO 34TH ST	RES	FAIR	OCC	RODRIGUEZ MAGDALENA CARMONA & BENIT	CAMDEN NJ
960	42	NW 34TH & CLEVELAND AVE	VL	X	VL	N.J. AMERICAN WATER CO	CHERRY HILL NJ
960	43	WS N 34TH 170 S HAYES AVE	VL	X	VL	CEDENO YRENO V	HASBROUCK HTS NJ
960	49	WS N 34TH 150 S HAYES AVE	VL	X	VL	CEDENO YRENO V	HASBROUCK HTS NJ
960	50	WS N 34TH 250 S HAYES AVE	VL	X	VL	CITY OF CAMDEN	CAMDEN N.J.
961	4	832 NO 34TH ST	RES	GOOD	occ	PICHARDO ALBERTO	CAMDEN NJ
961	5	822 NO 34TH ST	RES	FAIR	OCC	MARTINEZ, WILLIAM	CAMDEN NJ
961	6	820 NO 34TH ST	RES	GOOD	occ	ROMAN AUGUSTO & PAULINA	CAMDEN NJ
961	7	818 NO 34TH ST	RES	FAIR	occ	CAMBROOK ASSOCIATES	CAMDEN NJ
961	8	816 NO 34TH ST	RES	FAIR	occ	PEREZ ROMELIA	CLYDE HILL WA
961	9	814 NO 34TH ST	RES	POOR	VB	SIKKING JOHN H	DEPTFORD NJ
961	10	812 NO 34TH ST	RES	POOR	VB	HOHNEY WILLIAM O	CAMDEN NJ
961	11	NE 34TH & AMBOY RR	VL	X	VL	CITY OF CAMDEN	CAMDEN N.J.
961	14	NW 36TH & AMBOY RR	VL	X	VL	PEOPLEMOVER INC	MONMOUTH JUNCTION N
961	24	836 NO 34TH ST	RES	GOOD	OCC	JUSINO MAGDA	CAMDEN NJ
961	25	828 NO 34TH ST	RES	GOOD	OCC	MORRIS DONALD	CAMDEN NJ
961	27	SE 34TH & HAYES AVE	SY	X	OCC	JUSINO MAGDA Z	CAMDEN NJ
961	29	ES N 34TH 105 N PENNA RR	VL	Х	VL	CITY OF CAMDEN	CAMDEN NJ
962	25	768 NO 27TH ST	RES	FAIR	OCC	NIEVES FELIX JR ET UX	CAMDEN NJ
962	26	764 NO 27TH ST	RES	POOR	VB	RODRIGUEZ ALFREDO	CAMDEN NJ

BLOCK	Lot	STREET	USE	COND	O/V	OWNER_NAME	OWNER_CITY
962	27	760 NO 27TH ST	RES	POOR	occ	JAPA LUIS	CAMDEN NJ
962	28	758 NO 27TH ST	RES	GOOD	occ	DO KIMOANH	CAMDEN NJ
962	29	NE 27TH & CLEVELAND AVE	SY	X	occ	DO KIMOANH	CAMDEN NJ
962	30	SS ARTHUR 100 E 27TH ST	VL	X	VL	NEIVES FELIX ET UX	CAMDEN NJ
962	31	2714 ARTHUR AVE	RES	FAIR	occ	DEANER ARTHUR ET UX	CAMDEN NJ
962	32	2720 ARTHUR AVE	RES	GOOD	occ	CHRISTIAN MINISTRIES INC	CAMDEN N.J.
962	34	2730 ARTHUR AVE	RES	GOOD	OCC	BANKERS TRUST COMPANY TR	NEW YORK NY
962	35	2732 ARTHUR AVE	RES	FAIR	OCC	RIVERA ANGELIQUE A	CAMDEN NJ
962	36	2738 ARTHUR AVE	RES	GOOD	occ	EMERIC, GLADYS	CAMDEN NJ
962	37	2740 ARTHUR AVE	RES	GOOD	occ	EMERIC GLADYS	CAMDEN NJ
962	38	2744 ARTHUR AVE	RES	GOOD	OCC	FIGUEROA REYNOLDO ET UX	KISSIMMEE FLA
962	39	2711 CLEVELAND AVE	RES	FAIR	OCC	2711 CLEVELAND AVE LLC	LAKEWOOD NJ
962	40	2723 CLEVELAND AVE	RES	FAIR	occ	TORRES SANDY, NUNEZ ANA MARIA & TOR	CAMDEN NJ
962	41	2725 CLEVELAND AVE	VL	X	VL	DICKERSON W ET UX	CAMDEN NJ
962	42	2731 CLEVELAND AVE	RES	FAIR	OCC	SANTIAGO FREDDY & ILEANA	CAMDEN NJ
962	43	2741 CLEVELAND AVE	RES	GOOD	OCC	GUILLEN VILMA ET VIR	CAMDEN, NJ
962	43	2737 CLEVELAND AVE	RES	GOOD	occ	LUGO DANIEL & GLORIA	CAMDEN NJ
962	43	2743 CLEVELAND AVE	RES	GOOD	OCC	MUNDELL CLIFFORD	CAMDEN NJ
962	45	2747 CLEVELAND AVE	RES	GOOD	OCC	RIVERA ANA MARIA	CAMDEN NJ
962	51	2746 ARTHUR AVE	RES	GOOD	OCC	MALDONADO ABIGAIL	CAMDEN NJ
962	52	2748 ARTHUR AVE	RES	POOR	occ	MORGAN F	CAMDEN NJ
962	53	2750 ARTHUR AVE	RES	POOR	OCC	ALFORD MARY	CAMDEN NJ
962	58	2715 CLEVELAND AVE	RES	POOR	OCC	PEREZ NANCY	CAMDEN NJ
962	59	2709 CLEVELAND AVE	SY	Χ	occ	DO KIMOANH	CAMDEN NJ
962	60	2707 CLEVELAND AVE	SY	Χ	OCC	DO KIMOANH	CAMDEN NJ
962	62	2713 CLEVELAND AVE	RES	FAIR	OCC	RIVERA PEDRO ET UX	CAMDEN NJ
962	63	766 NO 27TH ST	RES	POOR	VB	RODRIGUEZ ALFREDO	CAMDEN NJ

BLOCK	Lot	STREET	USE	COND	O/V	OWNER_NAME	OWNER_CITY
962	65	2717 CLEVELAND AVE	RES	POOR	occ	EDELMAYER PHILIP III	CAMDEN NJ
963	1	718 NO 27TH ST	RES	FAIR	occ	TORRES DIMOROSO & CAMACHO PABLO	CAMDEN NJ
963	2	714 NO 27TH ST	RES	POOR	VB	KELLY, M J ET UX	CAMDEN, N J
963	3	712 NO 27TH ST	RES	POOR	VB	KELLY MILTON ET UX	CAMDEN NJ
963	4	706 NO 27TH ST	RES	FAIR	occ	SHANDS M ET AL	CAMDEN NJ
963	5	702 NO 27TH ST	RES	FAIR	occ	NIEVES MIRIAM	CAMDEN NJ
963	6	SS CLEVELAND 100 E 27TH	VL	X	VL	KELLY MILTON	CAMDEN NJ
963	7	2714 CLEVELAND AVE	RES	POOR	VB	VALDEZ LUIS	PENNSAUKEN NJ
963	8	2716 CLEVELAND AVE	RES	POOR	VB	FERNANDEZ ANGELA Y	CAMDEN NJ
963	10	2722 CLEVELAND AVE	RES	FAIR	occ	JIMENEZ JEANETTE	CAMDEN NJ
963	11	2724 CLEVELAND AVE	RES	FAIR	occ	MARTINEZ NORMA I	CAMDEN NJ
963	12	SS CLEVELAND 260 E 27TH	RES	FAIR	occ	MARTINEZ NORMA I	CAMDEN NJ
963	14	2738 CLEVELAND AVE	RES	FAIR	occ	MARTINEZ MIRNA	CAMDEN NJ
963	15	2740 CLEVELAND AVE	RES	POOR	occ	SANTORODRIGUEZ WASCAR A	CAMDEN NJ
963	16	723 NO 28TH ST	RES	FAIR	occ	TREN VIEN V & QUAN LIEN	CAMDEN NJ
963	17	721 NO 28TH ST	RES	FAIR	occ	STANARD ARTHUR ET UX	CAMDEN NJ
963	18	715 NO 28TH ST	RES	FAIR	occ	VEGA IRIS	CAMDEN NJ
963	19	713 NO 28TH ST	RES	POOR	occ	ULRICH WILLIAM & MARGARET	CAMDEN NJ
963	20	2709 SHERMAN AVE	RES	POOR	VB	BURPULIS STAMATIOS N & MARIANNE S	CHERRYHILL NJ
963	21	2717 SHERMAN AVE	RES	FAIR	occ	CARCASSES ADELA	CAMDEN NJ
963	22	2721 SHERMAN AVE	RES	GOOD	occ	RINCON JOSE L	CAMDEN NJ
963	23	2723 SHERMAN AVE	VL	X	VL	FRICKE WALTER	CHERRY HILL NJ
963	24	2725 SHERMAN AVE	VL	X	VL	CITY OF CAMDEN	CAMDEN NJ
963	25	NS SHERMAN 260 E 27TH ST	VL	X	VL	REDMOND DAMON L	VOORHEES NJ
963	26	2731 SHERMAN AVE	VL	X	VL	REDMOND DAMON L	VOORHEES NJ
963	27	2733 SHERMAN AVE	VL	X	VL	REDMOND DAMON L	VOORHEES NJ
963	28	NS SHERMAN 340 E 27TH ST	VL	X	VL	SANCHEZ AURELIO A JR	CAMDEN NJ

BLOCK	Lot	STREET	USE	COND	O/V	OWNER_NAME	OWNER_CITY
963	29	2737 SHERMAN AVE	RES	FAIR	occ	SANCHEZ AURELIO A JR	CAMDEN NJ
963	30	NS SHERMAN 380 E 27TH ST	SY	X	occ	SANCHEZ AURELIO A JR	CAMDEN NJ
963	31	2745 SHERMAN AVE	RES	FAIR	occ	CARRERO, C ETUX	SEBRING FL
963	67	NS SHERMAN 400 E 27TH ST	SY	X	occ	SANCHEZ AURELIO A JR	CAMDEN NJ
963	68	2730 CLEVELAND AVE	RES	GOOD	occ	COLLAZO BLANCA I	CAMDEN NJ
963	69	2732 CLEVELAND AVE	RES	FAIR	occ	ROMAS YESSICA & CRUZ NEILDA	CAMDEN NJ
963	71	708 NO 27TH ST	RES	FAIR	OCC	MACK ARLENE E	CAMDEN NJ
963	72	SS CLEVELAND 280 E 27TH	SY	X	OCC	RIERA JULIO A & COLLAZO BLANCA I	CAMDEN NJ
963	73	709 NO 28TH ST	VL	X	VL	HALL TYRONE	CAMDEN NJ
963	75	SS CLEVELAND 340 E 27TH	SY	X	occ	ROMAS YESSICA & CRUZ NEILDA	CAMDEN NJ
964	32	SS SHERMAN 376 W 27TH ST	ROW	X	occ	NJ TRANSIT CORP	NEWARK, NJ
964	39	2710 SHERMAN AVE	RES	POOR	VB	SOLDIER OF THE CROSS OF CHRIST INT	CAMDEN NJ
964	40	2716 SHERMAN AVE	VL	X	VL	OCASIO RAMONA ET AL	CAMDEN NJ
964	42	2722 SHERMAN AVE	COM	FAIR	occ	MFIG LLC	PENNSAUKEN NJ
964	44	2728 SHERMAN AVE	RES	FAIR	occ	MELVINS ANGELO A	CAMDEN NJ
964	45	SS SHERMAN 300 E 27TH ST	SY	X	occ	CAJIGAS MANUEL & HAYDEE	CAMDEN NJ
964	46	2734 SHERMAN AVE	RES	FAIR	occ	CAJIGAS MANUEL & HAYDEE	CAMDEN NJ
964	47	2738 SHERMAN AVE	RES	FAIR	OCC	LOPEZ JOSE L & LOPEZ MARITZA I	CAMDEN NJ
964	48	2744 SHERMAN AVE	RES	POOR	VB	JIMENEZ ARMANDO JR	CAMDEN NJ
964	50	2746 SHERMAN AVE	RES	FAIR	occ	MCCRAY ANTHONY L	CAMDEN NJ
964	60	REAR 2734 SHERMAN AVE	VL	X	VL	CITY OF CAMDEN	CAMDEN NJ
965	30	2802 ARTHUR AVE	RES	GOOD	OCC	ROSS SANDRA C	CAMDEN NJ
965	31	2808 ARTHUR AVE	VL	X	VL	MIGNONE DONALD	CAMDEN NJ
965	32	2810 ARTHUR AVE	VL	Χ	VL	ACEVEDO IRIS M	CAMDEN NJ
965	33	2812 ARTHUR AVE	VL	Χ	VL	PAREDES JOHN & MUNERA YAMILE	MIAMI FLA
965	34	2814 ARTHUR AVE	RES	GOOD	OCC	MARTINEZ ENIDZA ET ALS	CAMDEN NJ
965	35	2818 ARTHUR AVE	VL	X	VL	MARTINEZ ISRAEL	CAMDEN NJ

BLOCK	Lot	STREET	USE	COND	O/V	OWNER_NAME	OWNER_CITY
965	36	2820 ARTHUR AVE	VL	X	VL	COLLINS MELVIN ET UX	CAMDEN NJ
965	37	2822 ARTHUR AVE	RES	FAIR	occ	WILSON JAMES HOWARD & WILSON KESHA	CAMDEN NJ
965	38	2824 ARTHUR AVE	SY	X	occ	CITY OF CAMDEN	CAMDEN N.J.
965	39	2826 ARTHUR AVE	RES	GOOD	occ	ROWE LINDA D	CAMDEN NJ
965	40	2828 ARTHUR AVE	RES	GOOD	occ	MEDINA HECTOR M & SUSANA	CAMDEN NJ
965	41	2832 ARTHUR AVE	RES	GOOD	occ	BERRY LISA A	CAMDEN NJ
965	42	2838 ARTHUR AVE	RES	GOOD	occ	GILLESPIE TANYA L	CAMDEN NJ
965	43	2842 ARTHUR AVE	RES	GOOD	occ	BLACK DESSORY M	CAMDEN NJ
965	43	2846 ARTHUR AVE	RES	GOOD	occ	HUNT BARBARA	CAMDEN NJ
965	44	2801 CLEVELAND AVE	RES	GOOD	occ	ORTIZ CARLOS M	CAMDEN NJ
965	45	2805 CLEVELAND AVE	R/C	FAIR	OCC	HAMMOND JEAN	CAMDEN NJ
965	47	NS CLEVELAND 80 E 28TH ST	RES	GOOD	OCC	CRUZ MANUEL	CAMDEN NJ
965	48	2811 CLEVELAND AVE	SY	X	occ	CRUZ MANUEL	CAMDEN NJ
965	49	2813 CLEVELAND AVE	RES	GOOD	OCC	GARCIA HUGO E & CABRERA IVANIA A	CAMDEN NJ
965	51	NS CLEVELAND 160 E 28TH	SY	X	OCC	JOHNSON JAMES M ET UX	CAMDEN, N J
965	52	2825 CLEVELAND AVE	RES	GOOD	OCC	CRUZ ANGEL L & SONIA	CAMDEN NJ
965	53	2827 CLEVELAND AVE	SY	X	occ	HERNANDEZ TOMAS	CAMDEN NJ
965	54	2829 CLEVELAND AVE	RES	FAIR	OCC	HERNANDEZ TOMAS	CAMDEN NJ
965	55	2835 CLEVELAND AVE	RES	FAIR	OCC	ORTIZ JUAN	CAMDEN NJ
965	56	2845 CLEVELAND AVE	VL	X	VL	DOZIER J	PENNSAUKEN NJ
965	57	2837 CLEVELAND AVE	RES	FAIR	occ	YOUSSEF MAGDI	CAMDEN NJ
965	60	758 NO 28TH ST	SY	X	OCC	CITY OF CAMDEN	CAMDEN NJ
965	61	NS CLEVELAND 180 E 28TH	SY	X	OCC	SECY OF HUD	HATBORO PA
966	1	2800 CLEVELAND AVE	VL	X	VL	TRAN VIEN V	CAMDEN NJ
966	2	2806 CLEVELAND AVE	RES	FAIR	OCC	ESPINAL JOSE L	CAMDEN NJ
966	3	2808 CLEVELAND AVE	RES	FAIR	OCC	SANCHEZ RAMON ET ALS	CAMDEN NJ
966	4	2810 CLEVELAND AVE	RES	FAIR	OCC	HARK JEFFREY S	CHERRY HILL NJ

BLOCK	Lot	STREET	USE	COND	O/V	OWNER_NAME	OWNER_CITY
966	5	2814 CLEVELAND AVE	RES	GOOD	occ	BAGBY TRACY L	CAMDEN NJ
966	6	2818 CLEVELAND AVE	RES	GOOD	occ	REYES ISIDORO & CARMEN A	CAMDEN NJ
966	7	SS CLEVELAND 223 E 28TH	VL	X	VL	GUZMAN EDWIN & SONIA	CAMDEN NJ
966	9	SS CLEVELAND 113 W 29TH	SY	X	occ	GUIDO KARIN	CAMDEN NJ
966	10	2838 CLEVELAND AVE	RES	GOOD	occ	RIVERA ROBERTO & MARGARITA	CAMDEN NJ
966	11	2840 CLEVELAND AVE	RES	GOOD	occ	SANTANA GILBERTO JR & VIKKIKAIG	CAMDEN NJ
966	12	SW CLEVELAND & 29TH ST	SY	X	OCC	SANTANA GILBERTO & VIKKIKAIG	CAMDEN NJ
966	13	710 NO 28TH ST	RES	POOR	OCC	TRAN VIEN V	CAMDEN NJ
966	14	NS SHERMAN 60 E 28TH ST	VL	X	VL	SANCHEZ RAMON	CAMDEN NJ
966	15	NS SHERMAN 100 E 28TH ST	VL	X	VL	KHAN MOHAMED & EDWARDS WALTER J	RICHMOND HILL, NY
966	16	NS SHERMAN 120 E 28TH ST	IND	FAIR	occ	FORTUNA JOSE JR	CAMDEN NJ
966	17	2821 SHERMAN AVE	RES	FAIR	occ	ORR JASON J	FRANKLINVILLE NJ
966	18	2823 SHERMAN AVE	RES	FAIR	occ	TRAN HOANH	CAMDEN NJ
966	19	2831 SHERMAN AVE	RES	FAIR	occ	HERNANDEZ SHEILA & MORALES NILSA	CAMDEN NJ
966	20	2833 SHERMAN AVE	RES	FAIR	OCC	TORRES IVETTE	CAMDEN NJ
966	21	2839 SHERMAN AVE	RES	FAIR	occ	TRAN DE	CAMDEN NJ
966	22	2843 SHERMAN AVE	RES	FAIR	occ	XA LIEN PHUNG	CAMDEN NJ
966	23	2845 SHERMAN AVE	RES	FAIR	occ	ABED ABED	CAMDEN NJ
966	29	2826 CLEVELAND AVE	RES	FAIR	OCC	GUZMAN EDWIN & SONIA	CAMDEN NJ
966	30	2828 CLEVELAND AVE	RES	FAIR	occ	ROCCO LOUIS N & ROCCO MARK	PHILADELPHIA PA
966	31	2830 CLEVELAND AVE	RES	FAIR	occ	TOOMER GLENN	CAMDEN NJ
966	32	2832 CLEVELAND AVE	RES	FAIR	OCC	GUIDO KARIN	CAMDEN NJ
966	35	NS SHERMAN 280 E 28TH ST	RES	FAIR	OCC	HERNANDEZ SHEILA & MORALES NILSA	CAMDEN NJ
966	36	NS SHERMAN 200 E 28TH ST	SY	X	occ	ORR JASON J	FRANKLINVILLE NJ
967	24	2800 SHERMAN AVE	RES	POOR	occ	ONEILL PAULINE F	CAMDEN NJ
967	25	2804 SHERMAN AVE	RES	GOOD	occ	GARCIA ALFREDO	CAMDEN NJ
967	26	2806 SHERMAN AVE	RES	GOOD	OCC	BARKSDALE GARY V & EDITH D	CAMDEN NJ

BLOCK	Lot	STREET	USE	COND	O/V	OWNER_NAME	OWNER_CITY
967	27	SS SHERMAN 114 E 28TH ST	VL	Χ	VL	BARKSDALE GARY V & EDITH D	CAMDEN NJ
967	28	SS SHERMAN 260 E 28TH ST	VL	X	VL	BARKSDALE GARY V & EDITH D	CAMDEN NJ
968	2	2907 CLEVELAND AVE	VL	X	VL	SNYDER WILLARD ET UX	CAMDEN NJ
968	3	2911 CLEVELAND AVE	VL	X	VL	N.J. AMERICAN WATER CO	CHERRY HILL NJ
968	4	2913 CLEVELAND AVE	VL	X	VL	N.J. AMERICAN WATER CO	CHERRY HILL NJ
968	5	2915 CLEVELAND AVE	IND	FAIR	occ	N J AMERICAN WATER CO	CHERRY HILL NJ
968	6	NW CLEVELAND & REEVES AVE	VL	X	VL	NJ. AMERICAN WATER CO	CHERRY HILL NJ
968	15	SS ARTHUR 100 E 29TH ST	IND	FAIR	OCC	CITY OF CAMDEN	CAMDEN N.J.
968	16	SS ARTHUR 254 E 29TH ST	IND	FAIR	occ	N.J. AMERICAN WATER CO	CHERRY HILL NJ
968	17	798 NO 29TH ST	RES	FAIR	occ	SCHAFER ALAN R	BARRINGTON NJ
968	18	ES 29TH 100 N CLEVELAND	VL	X	VL	CITY OF CAMDEN	CAMDEN N.J.
969	7	712 NO 29TH ST	RES	FAIR	occ	HOLLAND WALTER	CAMDEN NJ
969	8	SS CLEVELAND 60 E 29TH	SY	X	occ	HOLLAND WALTER	CAMDEN NJ
969	9	2910 CLEVELAND AVE	SY	X	occ	LANGSTON B T ET UX	CAMDEN NJ
969	10	SS CLEVELAND 120 E 29TH	IND	FAIR	OCC	NEW JERSEY AMERICAN WATER CO	CHERRY HILL NJ
969	11	SW CLEVELAND & REEVES	IND	FAIR	occ	NEW JERSEY AMERICAN WATER CO	CHERRY HILL NJ
969	12	710 NO 29TH ST	RES	FAIR	OCC	SVIBEN MICHAEL F ET UX	CAMDEN NJ
969	13	706 NO 29TH ST	RES	FAIR	OCC	MOLINA MIRIAM	CAMDEN NJ
969	14	NE 29TH & AMBOY RR	VL	X	VL	CITY OF CAMDEN	CAMDEN N.J.
970	61	SE CLEVELAND & REEVES AVE	VL	X	VL	N J AMERICAN WATER CO	CHERRY HILL NJ

APPENDIX C: STUDY TEAM RESUMES

EDWARD V. KOLLING, PP, AICP, CLA

DIRECTOR OF PLANNING SERVICES

FIELDS OF SPECIALIZATION

Land-Use and Redevelopment Planning
Smart Growth & Transit Oriented Development
Brownfield Redevelopment
Urban Design, Concept Plans & Landscape Architecture
Variance Reports
Expert Testimony



PROFESSIONAL CREDENTIALS

8.5. (Land Management & Planning/Landscape Architecture (Rutgers University), 1974 Licensed Professional Planner - State of New Jersey, 1984 Licensed Landscape Architect - State of New Jersey, 1985 Member - American Institute of Certified Planners Member - American Society of Landscape Architects Member - American Planning Association Member - New Jersey Planning Officials

PROFESSIONAL EXPERIENCE

Mr. Kolling is a principal with the firm of Dresdner Robin, and the Director for Planning Services. Throughout his career, Mr. Kolling has demonstrated extensive skill and experience as a planner and design professional. He has excellent management and organizational skills as evidenced by the positions of responsibility he has field in both the public and private sectors. His experience includes project coordination; preparation of redevelopment plans, grant applications and development applications; testimony and presentations to Planning Boards and Boards of Adjustment throughout the State; design of parks, plazes and streetscapes; site plan review; development of land use regulations; and studies and site plans for both large and small site specific developments. Mr. Kolling also has extensive and varied experience in the fields of Community and Urban Planning.

His public sector experience includes the position of Executive Director of the Elizabeth Development Company, a non-profit economic development corporation. In addition to managing this corporation of 24 employees with a budget of over three million dollars, Mr. Kolling was responsible for planning and implementation of economic development and redevelopment projects in the City of Elizabeth; administration of the Urban Enterprise Zone Program, and numerous business assistance programs. Earlier, Mr. Kolling was Executive Chrector of the Jersey City Economic Development Corporation. In this position he carried out many of these same responsibilities for the City of Jersey City. In each position, he was the primary contact for members of the business community, acting as the chief lialson between the public and private sectors.

Prior to this, Mr. Kolling was Director of Jersey City's planning division. He supervised a staff of 20 and was the City's chief liaison to the Planning Board and Board of Adjustment. He was responsible for the preparation and/or amendment of literally dozens of redevelopment plans; a new Master Plan Land Use Element, and a comprehensive review of the City's Master Plan. He was also involved in the City's coordination of various projects with State agencies related to waterfront development, park development and historic preservation.

In the private sector, Mr. Kolling served as Vice-President for Planning and Landscape Architecture with the Fellows Read Organization; a large multi-disciplinary firm of Engineers, Architects, Planners, and Environmental Scientists. In this position, Mr. Kolling worked on a wide variety of projects ranging from preparing Master Plan Reviews and Zoning Ordinance Amendments to the preparation of Fiscal Impact Analysis and Variance Reports to the preparation of Master Development Plans for large scale Planned Unit Developments. He was later a Principal in the firm Planning Solutions. The firm specialized in community and urban planning issues including; Land Use and Zoning, Bilght Studies and Redevelopment Planning.

Currently, Mr. Kolling specializes in the areas of Urban & Community Planning, Economic Development and Redevelopment. He has provided expert testimony for private clients, not-for-profit organizations and community based groups before Planning Boards and Boards of Adjustment throughout the State of New Jersey. He has prepared area in need of redevelopment studies and redevelopment plans in larger cities such as Jersey City, Passaic, Newark, Elizabeth and Union City; as well as smaller municipalities such as Bayonne, Asbury Park and Roselle. He also serves as an economic development consultant to the non-profit Elizabeth Development Company in the City of Elizabeth.

KEY PROJECTS

Professional Planner, The Grove Street II Redevelopment Plan, which has resulted in the construction of high-density, high-rise, mixed-use building, currently under construction at the Grove Street PATH Station;

Professional Planner, Columbus Towers project, involving amendments to the Exchange Place North Redevelopment Plan, which has resulted in the construction of a high-density, high-rise, mixed-use residential commercial building, currently under construction at the Grove Street PATH Station and a new entrance to the PATH Station at Marin Boulevard;

Professional Planner, An amendment to the Journal Square Redevelopment Plan to permit the construction of a high-rise, primarily residential mixed-use building at the former site of the State Theater on Kennedy Boulevard within a short walk of the Journal Square Transportation Center and PATH Station;

Professional Planner, Amendments to the Liberty Harbor North Redevelopment Plan, as a part of the New Urbanism Plan prepared by Duany Plater-Zyberk and Company, which envisions the creation of entire mixed-use neighborhood of primarily mid-rise and high-rise structures, located just north of Liberty State Park on the Tidewater Basin and serviced by two light rail stations.

Professional Planner, Amendments to the Colgate Redevelopment Plan, which were crafted to permit the construction of the Goldman Sachs Building and the recently approxed K. Hownanian project at 77 Hudson Street. The Colgate Redevelopment Area is serviced by two Light Rail Stations, the Exchange Place PATH Station and numerous bus fines.; **Professional Planner**, Preparation of the MGM Redevelopment Plan, a redevelopment plan intended to spur the redevelopment of a two block section of Downtown Jersey City by permitting the construction of high-rise, primarily residential, mixed-use structures along Marin Boulevard just two blocks north of the Path Station.

Professional Planner, Preparation of a new redevelopment plan for the Mictown Section of the City of Elizabeth. The plan permits the construction of new mixed-use, mid & high rise structures within walking distance of the Broad Street N.J. Transit Rail Station. The plan requires improvements to the pedestrian circulation system to provide better linkages to the Train Station and encourage mass transit usage.

LAWRENCE SMITH, P.P.

PLANNER/GIS SPECIALIST

FIELDS OF SPECIALIZATION

- Act (NEPA) Documentation

- National Environmental Policy Act (NEPA)
 Geographic Information Systems
 Environmental Impact Statements
 Categorical Exclusion Document (CED)
 Environmental Assessment
- Waterfront Development Permits and CAFRA) Regulatory Permitting (wetlands, USACE, Wate Preliminary Assessment including File Reviews

QUALIFICATIONS

Professional Planner in New Jersey License #5859 M.E.P. (Environmental Planning), Arizona State University, 7 B.A. (Environmental Studies), Binghamton University, 1995

PROJECT EXPERIENCE

Mr. Smith has over 8 years experience with NEPA documentation including Environmental Impact Statements (EES), Environmental Assessment (EA), and Categorical Exclusion Documents (CED). Additionally, Mr. Smith has conducted file reviews, preliminary assessments and public participation programs and worked on numerous regulatory permits Including the Waterfront Development Permit for a residential property in Jersey City. He has conducted land use surveys, socioeconomic Impacts analyses including environmental justice concerns for various projects including, the I-295/I-76/ Route 42 Direct Connection EIS, City of Passaic, the Portway Project in Hudson and Essex County, the Waterfront Access Improvement project in Jersey City, Route 27 and Wood Avenue EA Intersection Improvement Project in Edison and Woodbridge, New Jersey and University Heights Connector for NDOT in Newark, New Jersey. In addition, Mr. Smith is proficient in the use of ArcView GIS and Spatial Analyst software and currently runs and maintains Drescher Robin's GIS system. GIS applications performed by Drescher Robin include environmental impact assessments for major transportation projects including I-295/I-76/Rte. 42, Rte. 173 and the Portway Corridor.

KEY PROJECTS

Environmental Planner, Currently managing the regulatory permitting requirement for a recycling facility in Old Birdge, New Jersey which included addressing a N3DEP Notice of Violation. In order to address this violation, an extensive wetland delineation effort was undertaken.

Technical Environmental Study as well as the Ecological Technical Environmental Study for the 1-295/1-76/ Route 42 Direct Connection Study. An extensive community impact analysis was conducted as part of the TES development. Mr. Smith participated in an environmental screening process of five alternatives which were then approved for further analysis. Additionally, a GIS impact analysis for five roadway design alternatives pertaining to Right-of-Way acquisitions, wetland impacts and floodplain impacts was conducted. Environmental Planner, Managed the development of the Socioeconomic/Land Use/ Environmental Justice

Environmental Planner, Managed the development and submission of the I-295/I-76/ Route 42 Wetland Delineation Letter of Interpretation (LOI) submission to NJDEP. The delineation included approximately forty-five acres of tidal and non-tidal wetlands. NJDEP as well as United States Army Corps. Of Engineers concurred with Dresdner Robin's wetland delineation and subsequent LOI submission.

Environmenta! Planner, Submission of a Waterfront Development Permit for a proposed residential development in Jersey City along Mill Creek. Permit was subsequently approved by NJDEP.



Environmental Planner/GIS Specialist, Managed and created a GIS for the Environmental Assessment (EA) for the NJDOT Route 27 and Wood Avenue Intersection Improvement Project. Socioeconomic, hazardous waste, land use, and ecological information were incorporated into the GIS to determine, if any, significant impacts regarding the improvement of this intersection. Developed the Socioeconomic, and Hazardous Waste Technical Environmental Studies. Coordinated the Ecological Technical Environmental Studies and presented findings in public meetings.

Land Use and Environmental Environmental Plannar/GIS Spacialist, Worked on the Socioeconomic, L Justice Environmental Assessment for University Heights in Newark, New Jersey. Environmental Planner, Conducted three Preliminary Assessments for Union City Redevelopment Agency. These Preliminary Assessments were conducted for the redevelopment of four properties, including Roosevelt Stadium, three additional lots and the street between them. Ultimately, these properties are going to be the New Emerson High School in Union City. Conducted the Environmental Screening Report (ESR) and Executive Order 215 EIS for the construction of the New Emerson High School.

Environmental Planner, Conducted the Socioeconomic, Land Use, Environmental Justice component of a CED for the Route 166 and Route 37 Intersection Improvement Project in Torns River, New Jersey. Included in this analysis was an extensive environmental justice analysis.

Environmental Planner; Conducted the Socioeconomic, Land Use, Environmental Justice, air, noise, ecology component of a CED for the replacement of the Park Avenue Bridge in Long Branch, New Jersey.

Environmental Planner, Worked on Hazardous Waste Screening Technical Environmental Study as part of an Environmental Assessment for the NJDOT Portway project located in Jersey City, New Jersey (2004). The screening included database searches and historical map interpretation for hundreds of properties.

Environmental Planner/GIS Specialist Managed and created a GIS for a waterfront brownfield redevelopment area in City of Passak, New Jersey. Included in this database was tax information for thirty five properties within the project area as well as environmental information compiled by database resources (EDR as well as DR databases) to determine development potential for each parcel. Additionally, information compiled for this GIS was transferred and used in the development of detailed engineering drawlings present utilities. Conducted a Phase 1 Environmental Site Assessment for thirty-five properties, which included a railroad. Assisted on the report to designate the redevelopment area. Prepared figures and presented findings in public meetings.

APPENDIX D: RIVERFRONT RECYCLING ENVIRONMENTAL VIOLATIONS



Enforcement Actions Issued at Site ID: 35402 Between 11/2/2000 and 2/2/2009

Post At: 02/02/20109 1:42 PM

Disclaimer; All listed enforcement actions address alleged violations based on facts and information known to the Department at the time the violation information was determined. Errors or omissions in the factual basis for any violation may result in a future change in classification as a violation when such information becomes known. Persons cited for violations may contest the Department's enforcement action or penalty assessment. The resultant final decision may uphold, negate or modify the original violation findings or penalty.

			Received	NA
	0408-02-0013.1	NOV	Provide Average	N/A
	Program between the	Document Eyec		
CASEY ROBERT & ANITA	Land Use	PEA 030001	Current Bornment Status and Bate	Superseded 11/28/2003
Program buseest Name:	Program Descriptions	Vitivity Numbers	Effective Nart Date	1/29/2003

	Description of Non-compliance	Violated Citation	Violation Status
failure to exemply with condition	ailure to exemply with condition # 1 of Waterfront Development Permit 0408-93-0005.3.	[NJAC 77-1.8b)]	Pending
the performance of unauthorized activities involve filling, grading Development Area.	the performance of unauthorized regulated activities within an uphand waterfront area. More specifically, the activities involve filling, grading and stockpiling of materials within the regulated Uphand Waterfront. Development Area.	NJAC 73-2304	Pending
Activity Nambers	PEA 030002 AONOCAPA	APA	

Description of Non-compliance	Violated Citation	Violation Status
failure to comply with condition # 1 of Waterfront Development Permit 0408-43-0005.3.	[NJAC, 77-15(b)]	Pending
the performance of unauthorized regulated activities within an upland waterfront area. More specifically, the		

Received

Ponalty Assessed \$0.00

Carterin Document Mates and Bate

Effective Start Date 11/28/2003

Referred to 6/1/2004 Collections

8,8

9006/6/5

234